## A720 Sheriffhall Roundabout

DMRB Stage 2 Scheme Assessment

Part 2 - Environmental Assessment Volume 2 – Figures

Transport Scotland

Project Number: 60470009

April 2017



## **List of Figures**

Figure 1.1	Aerial Plan of Option A
Figure 1.2	Aerial Plan of Option B
Figure 1.3	Aerial Plan of Option C
Figure 1.4	Key Environmental Constraints
Figure 2.1	Landscape Designations
Figure 2.2	Landscape Character
Figure 2.3	Viewpoint Locations
Figure 2.4	Baseline Photography
Figure 3.1	Designated Sites within 2km
Figure 3.2	Extended Phase 1 Habitat Survey
Figure 4.1	Location of cultural heritage assets, Option A
Figure 4.2	Location of cultural heritage assets, Option B
Figure 4.3	Location of cultural heritage assets, Option C
Figure 4.4	Location of cultural heritage assets, Option A – detailed view
Figure 4.5	Location of cultural heritage assets, Option B – detailed view
Figure 4.6	Location of cultural heritage assets, Option C – detailed view
Figure 4.7	1752 – 1755 General Roy's Military Survey of Scotland, 1747-1755 AND 1776 G Taylor and A
	Skinner's Survey and maps of the roads of North Britain or Scotland - The Road from Edinburgh to
	Cornhill by Greenlaw
Figure 4.8	1779 Plan of barony of Sheriffhall and lands of Lugton, part of the estate of Dalkeith belonging to
	His Grace the Duke of Buccleuch. By John Leslie, surveyor. Papers of the Montague-Douglas-Scott
	Family, Dukes of Buccleuch.
Figure 4.9	816 James Knox, Map of the Shire of Edinburgh.
Figure 4.10	1894 Ordnance Survey Edinburghshire, 2nd edition, sheets 008.06 & 008.02, , scale 25 inch: 1 mile
Figure 4.11	944 Edinburghshire Sheet VIII.NW, scale 6in to 1 mile
Figure 4.12	1955 Ordnance Survey Sheet NT36, scale 1:25,000
Figure 5.1	Road Drainage and the Water Environment - Receptors'
Figure 6.1	Noise Location Plan
Figure 6.2	Option A Short Term Traffic Noise Change
Figure 6.3	Option A Long Term Traffic Noise Change
Figure 6.4	Option B Short Term Traffic Noise Change
Figure 6.5	Option B Long Term Traffic Noise Change
Figure 6.6	Option C Short Term Traffic Noise Change
Figure 6.7	Option C Long Term Traffic Noise Change
Figure 7.1	Modelled versus Monitored NO2 concentrations (unadjusted and adjusted)
Figure 7.2	Air Quality Study Area
Figure 8.1	All Travellers - Baseline
Figure 9.1	Community and Private Assets
Figure 10.1	Solid and Drift Geology (from BGS Sheets 32 and 32E)
Figure 10.2	Solid and Drift Geology (from Geology Map)
Figure 10.3	Mining and quarrying construction plan
Figure 10.4	Agricultural Land Quality
Figure 10.5	Plan of Potential Contamination Sources

A720 Sheriffhall Roundabout Transport Scotland



TO ROYAL INFIRMARY & EDINBURGH CITY CENTRE SHERIFFHALL PARK AND RIDE

(OLD D T

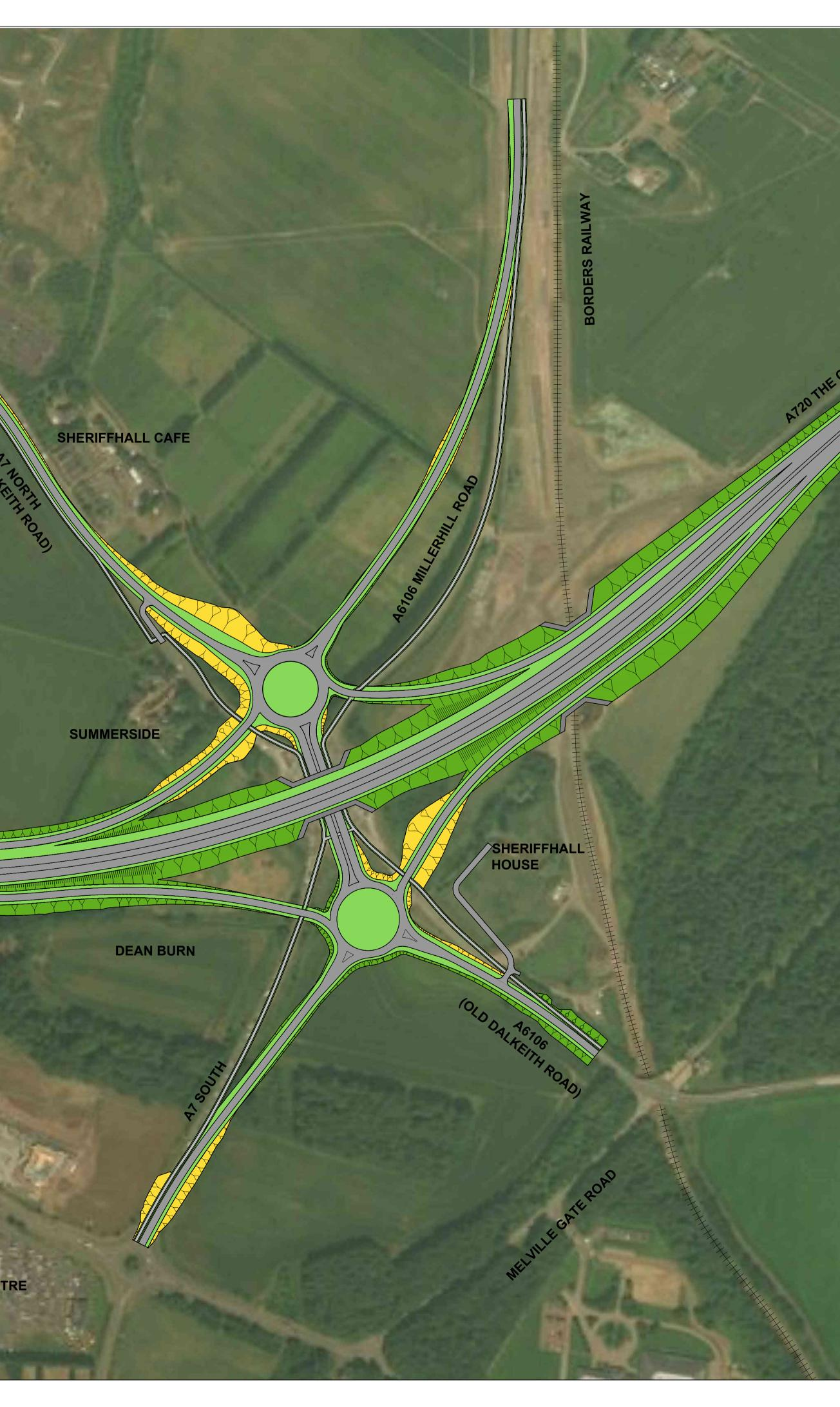
## A720 THE CITY OF EDINBURGH BYPASS

TO M8, M9, GLASGOW

A727 GILMERTON ROAD

EDINBURGH BUTTERFLY & INSECT WORLD

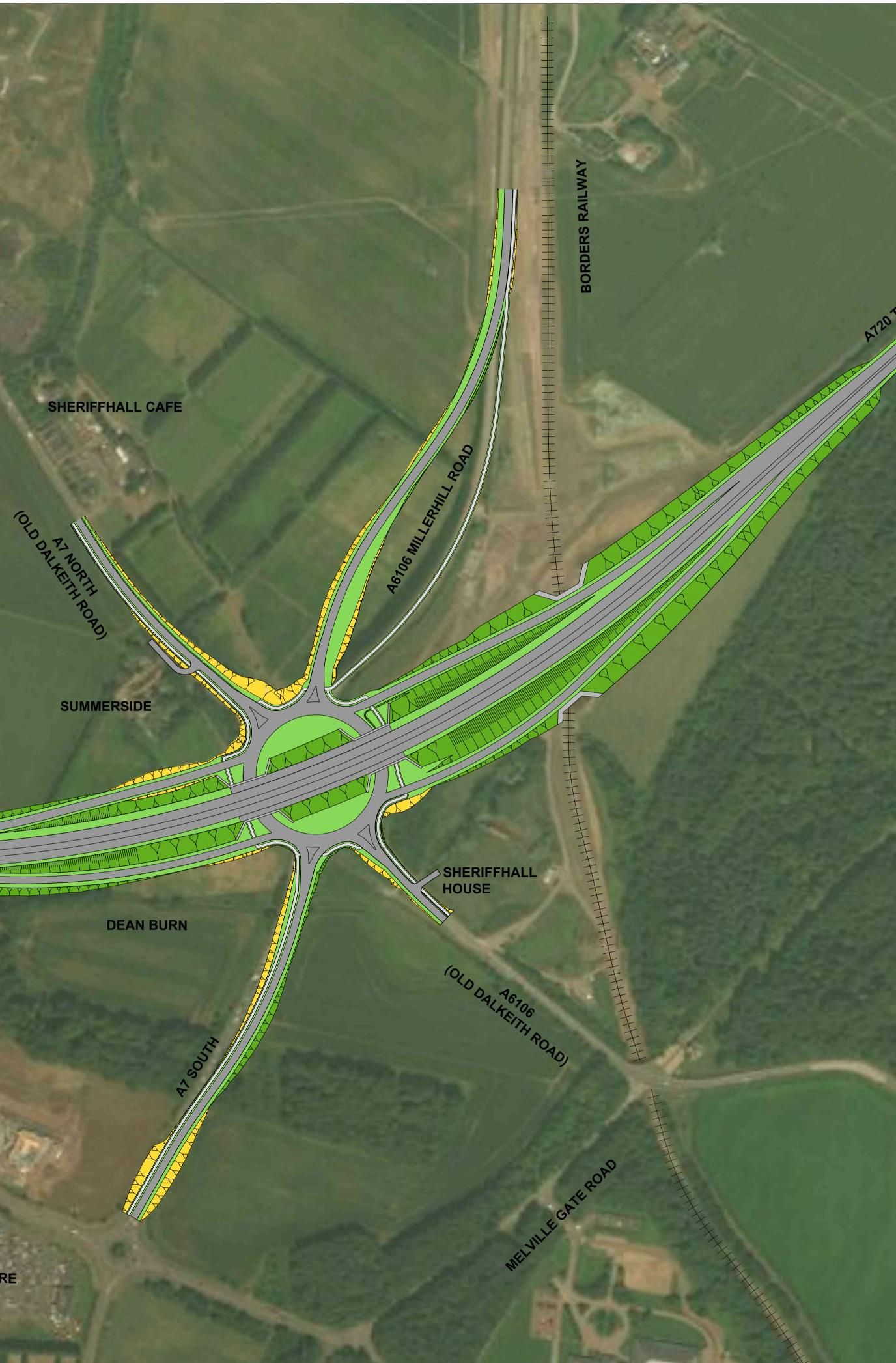
DOBBIES GARDEN CENTRE



	IT IS ASSUM COMPETENT (		KS ON THIS DRA RKING, WHERE A ETHOD STATEM	WING WILL BE CAF PPROPRIATE, TO / ENT.	RRIED OUT BY A AN APPROPRIATE
	THAT IT N NOTES	ING IS TO BE U WAS ISSUED FO	OR AND IS S	JBJECT TO AN	
	2. DOCUMENTA 2. DO NOT SCAI 3. ALL DIMENSI METRES UNL 4. THIS DRAWIN		VING, USE ONLY F S, ALL CHAINAGE: RWISE. I CONJUNCTION V	RINTED DIMENSION S, LEVELS AND COO	NS. DRDINATES ARE IN
	KEY				
		AREAS OF CU	Г		
HEYPASS		AREAS OF EMI	BANKMENT (	CONSTRUCTIC	N
OINBURGI					
N OF EDINBURGH BYPASS					
JIRGH					
MUSSELBU					
TO A1, MUSSELBURGH					
	Purpose of issue	Revision Details	3	By Check	Date Suffix
	Client	FOR	INFOR	MATIO	N
			×		
	Project Title		TRANSPORT SCOTLAND		
	SHE	ERIFFH#	A720 ALL RC	OUNDAE	BOUT
	Drawing Title				
TO DALKEITH	AE	RIAL PL	.AN OF	OPTIC	ON A
TH S	Designed BM AECOM Internal Pro	Drawn BM ject No.	Checked AM Suitabi	Approved ZM	Date 28/03/2017
	60470009 Scale @ A1 1:5,000		Zone		
	AECOM APPOINT DOCUMENT (	NT HAS BEEN PREP/ IMENT BY ITS CLIEN DTHER THAN BY ITS DUCH USE, AND ON	T. AECOM ACCEP ORIGINAL CLIEN	TS NO LIABILITY FO OR FOLLOWING A POSES FOR WHICH	OR ANY USE OF THIS ECOM' EXPRESS
	120 Bothwell Stree Glasgow G2 7JS				ЮM
	Tel:+44 (0)141 24 www.aecom.com Drawing Number	8 0300			Rev
		FIGUR	E 1.1		2

TO ROYAL INFIRMARY & EDINBURGH CITY CENTRE

SHERIFFHALL PARK AND RIDE



A720 THE CITY OF EDINBURGH BYPASS

YYYYYYYYY YYY YYY YYY

TO M8, M9, GLASGOW

A727 GILMERTON ROAD

EDINBURGH BUTTERFLY & INSECT WORLD

	SAFETY, HEALTH AND ENVIRONMENTAL INFORMATION BOX
- 14 - All /A	COMPETENT CONTRACTOR WORKING, WHERE APPROPRIATE, TO AN APPROPRIATE METHOD STATEMENT. THIS DRAWING IS TO BE USED ONLY FOR THE PURPOSE OF ISSUE
	THAT IT WAS ISSUED FOR AND IS SUBJECT TO AMENDMENT. NOTES
	<ol> <li>THIS DRAWING IS TO BE READ IN CONJUNCTION WITH ALL OTHER RELEVANT DOCUMENTATION.</li> <li>DO NOT SCALE FROM THIS DRAWING, USE ONLY PRINTED DIMENSIONS.</li> <li>ALL DIMENSIONS IN MILLIMETRES, ALL CHAINAGES, LEVELS AND COORDINATES ARE IN METRES UNLESS DEFINED OTHERWISE.</li> <li>THIS DRAWING IS TO BE READ IN CONJUNCTION WITH THE PROJECT HEALTH &amp; SAFETY FILE FOR ANY IDENTIFIED POTENTIAL RISKS.</li> </ol>
CITY OF EDINBURGHER PASS	KEY
GH BYP.	AREAS OF CUT
OINBUR	AREAS OF EMBANKMENT CONSTRUCTION
OFED	
CIT. URGH	
SSELBU	
CITY CONSELEURGH	
< <sup>0</sup>	
The Call of the State	
The second second	
	By         Date         Suffix           Purpose of issue         Suffix         Suffix         Suffix
	FOR INFORMATION
	Client
	TRANSPORT
	Project Title A720
	SHERIFFHALL ROUNDABOUT
	Drawing Title
	AERIAL PLAN OF OPTION B
TODALKEITH	Designed Drawn Checked Approved Date
EITH	BM         BM         AM         ZM         28/03/2017           AECOM Internal Project No.         Suitability         Suitability           60470009         Suitability         Suitability
	Scale @ A1 Zone 1:5,000 THIS DOCUMENT HAS BEEN PREPARED PURSUANT TO AND SUBJECT TO THE TERMS OF
	AECOM APPOINTMENT HAS BEEN PREPARED PURSUANT TO AND SUBJECT TO THE TERMS OF AECOM APPOINTMENT BY ITS CLIENT. AECOM ACCEPTS NO LIABILITY FOR ANY USE OF THIS DOCUMENT OTHER THAN BY ITS ORIGINAL CLIENT OR FOLLOWING AECOM' EXPRESS AGREEMENT TO SUCH USE, AND ONLY FOR THE PURPOSES FOR WHICH IT WAS PREPARED AND PROVIDED.
	AECOM Infrastructure & Environment UK Limited
	Glasgow G2 7JS Tel:+44 (0)141 248 0300
	www.aecom.com Drawing Number Rev
	FIGURE 1.2 2

TO ROYAL INFIRMARY & EDINBURGH CITY CENTRE SHERIFFHALL PARK AND RIDE

KEITH ROAD

(OLD DALL

A720 THE CITY OF EDINBURGH BYPASS

γ γ γ γ γ

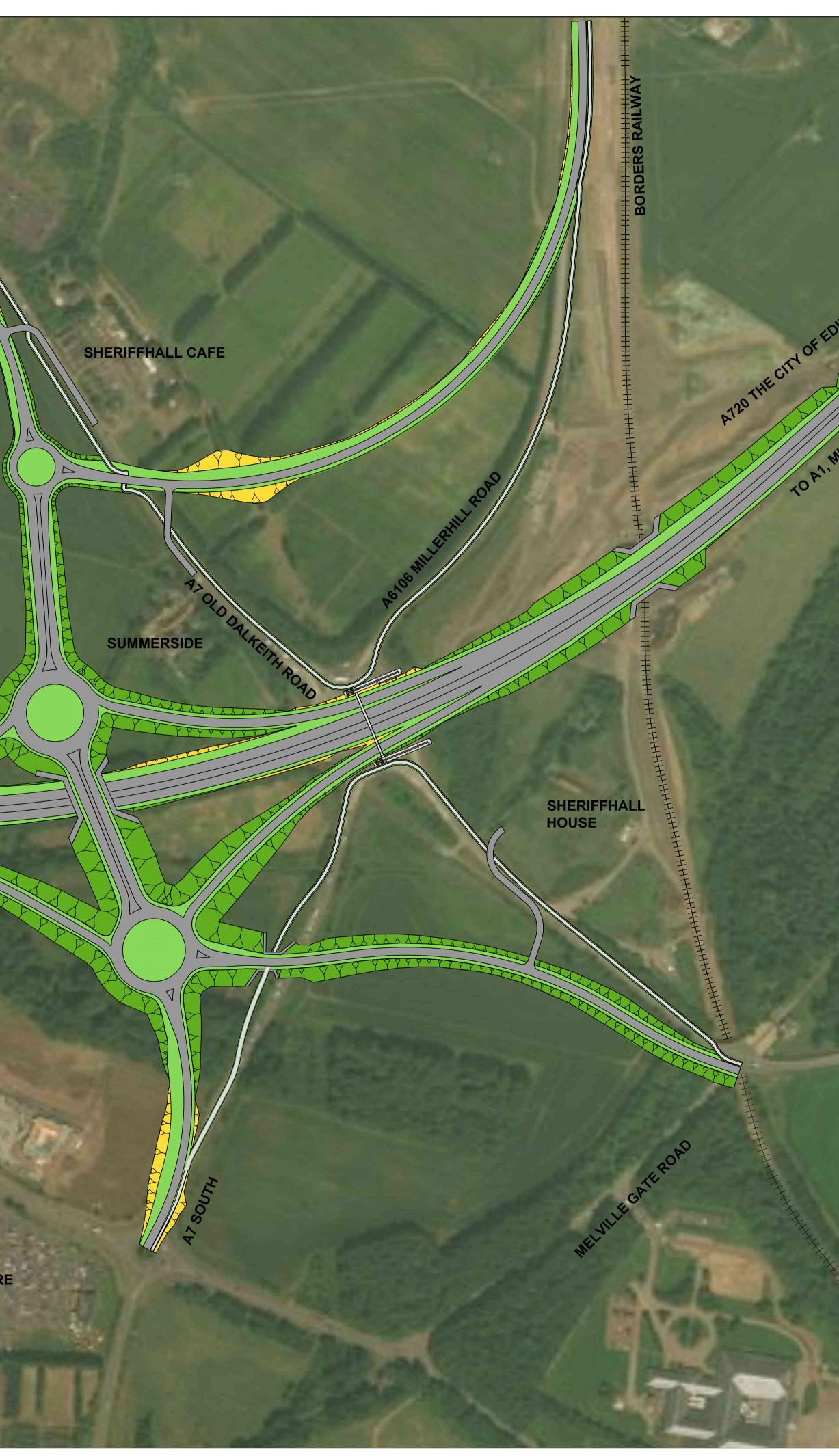
TO M8, M9, GLASGOW

DEAN BURN

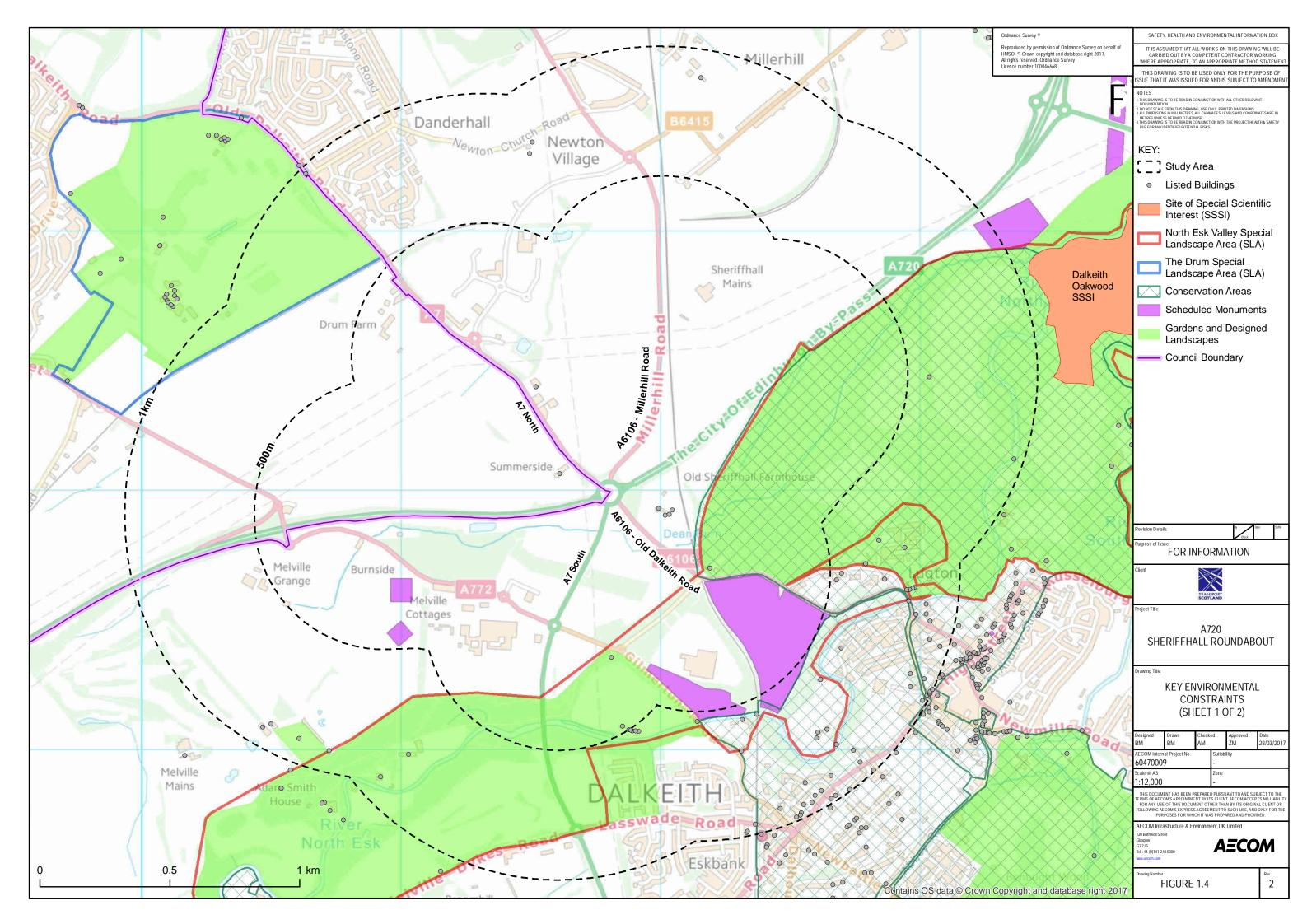
A727 GILMERTON ROAD

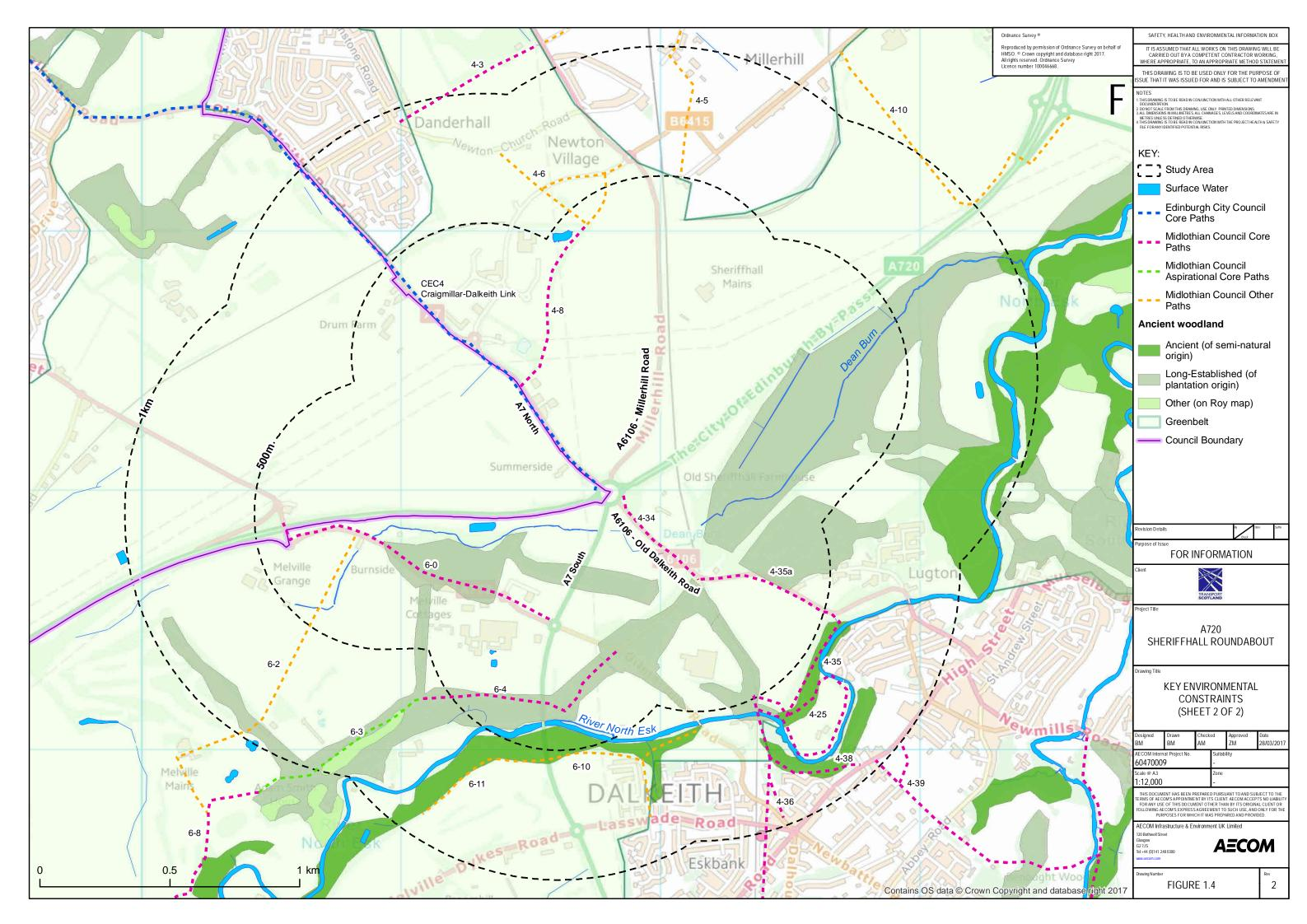
EDINBURGH BUTTERFLY & INSECT WORLD

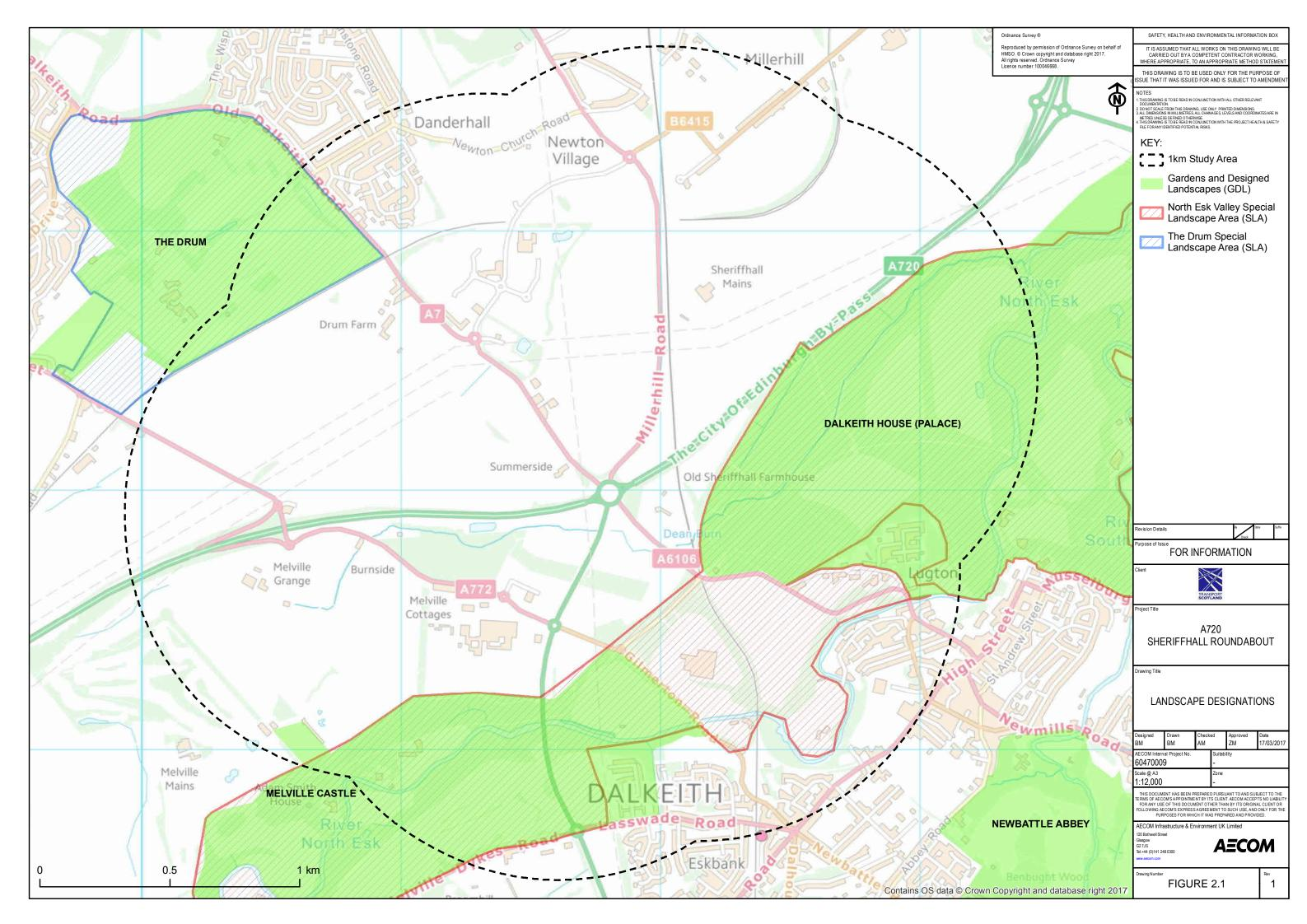
DOBBIES GARDEN CENTRE

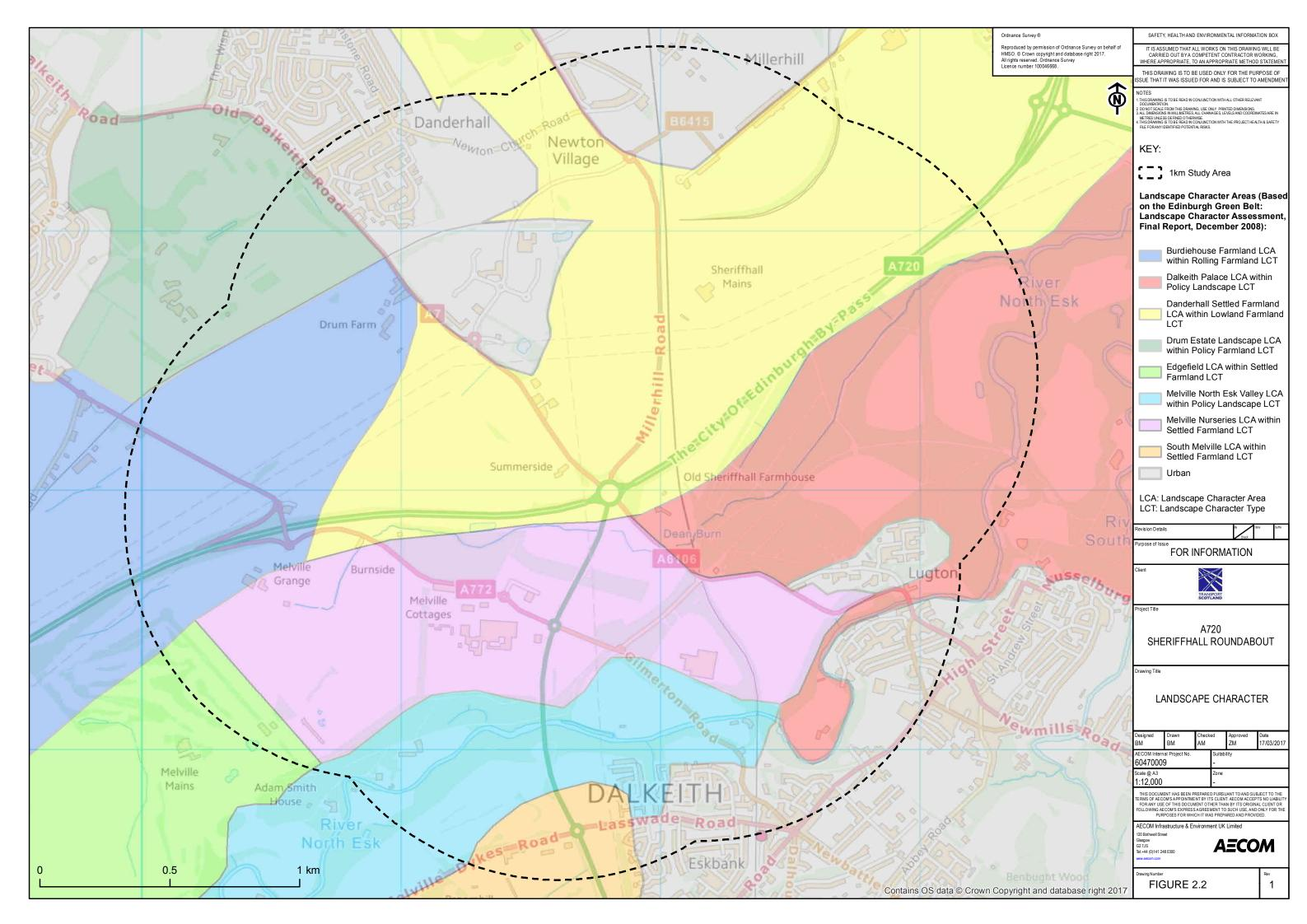


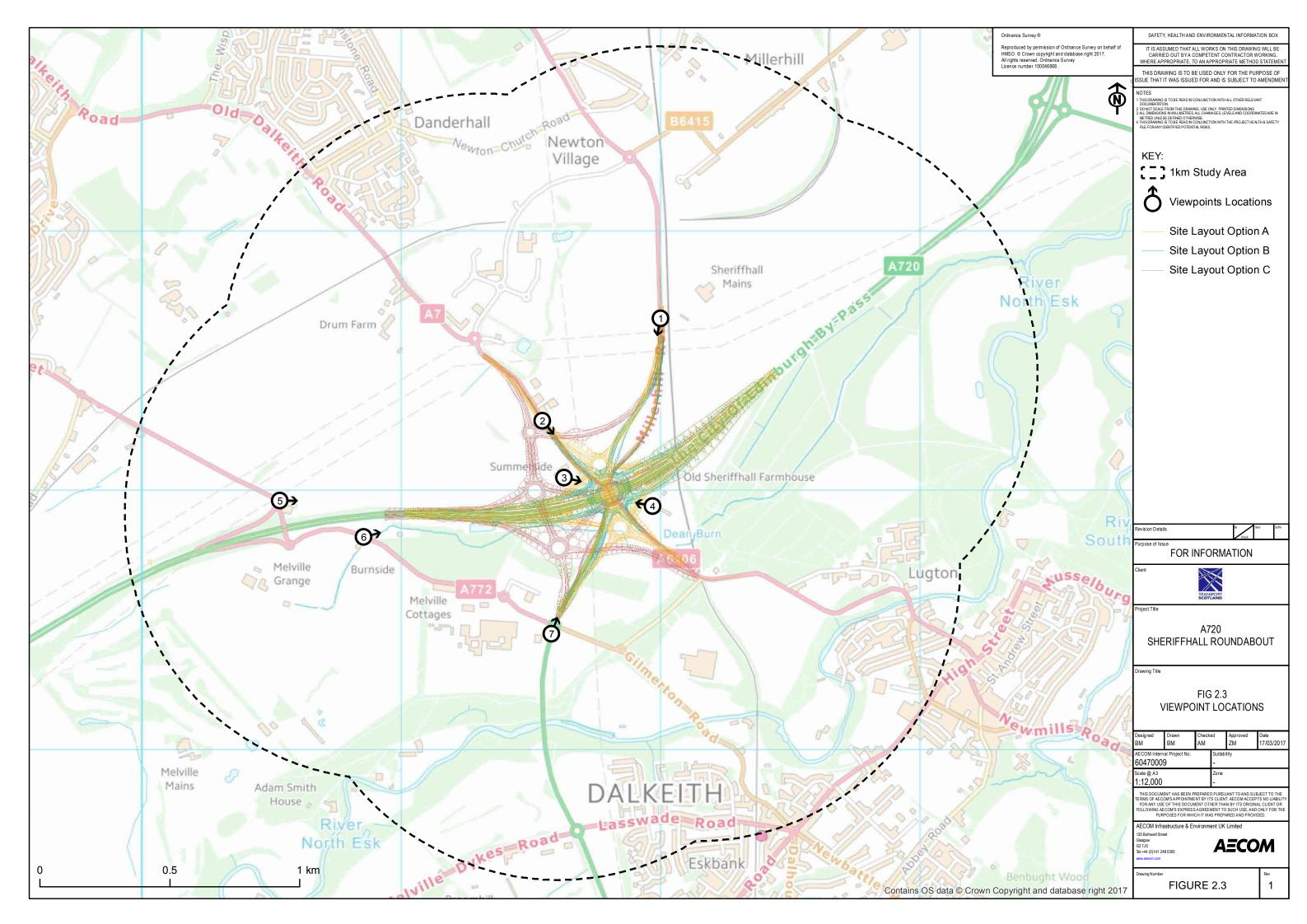
	SAFETY, HEALTH AND ENVIRONMENTAL INFORMATION BOX
	IT IS ASSUMED THAT ALL WORKS ON THIS DRAWING WILL BE CARRIED OUT BY A COMPETENT CONTRACTOR WORKING, WHERE APPROPRIATE, TO AN APPROPRIATE METHOD STATEMENT.
	THIS DRAWING IS TO BE USED ONLY FOR THE PURPOSE OF ISSUE
	THAT IT WAS ISSUED FOR AND IS SUBJECT TO AMENDMENT. NOTES
	<ol> <li>THIS DRAWING IS TO BE READ IN CONJUNCTION WITH ALL OTHER RELEVANT DOCUMENTATION.</li> <li>DO NOT SCALE FROM THIS DRAWING, USE ONLY PRINTED DIMENSIONS.</li> </ol>
	<ol> <li>DD NOT SCALE FROM THIS DRAWING, USE ONLY PRINTED DIMENSIONS.</li> <li>ALL DIMENSIONS IN MILLIMETRES, ALL CHAINAGES, LEVELS AND COORDINATES ARE IN METRES UNLESS DEFINED OTHERWISE.</li> <li>THIS DRAWING IS TO BE READ IN CONJUNCTION WITH THE PROJECT HEALTH &amp; SAFETY</li> </ol>
	4. THIS DRAWING IS TO BE READ IN CONJUNCTION WITH THE PROJECT HEALTH & SAFETY FILE FOR ANY IDENTIFIED POTENTIAL RISKS.
	KEY
	AREAS OF CUT
NEURGHENPASS	AREAS OF EMBANKMENT CONSTRUCTION
GHB	
NEURCE	
CALL AND STREET	
111.	
IRCH	
JSSEL BURGH	
15 <sup>51</sup>	
	Revision Details By Date Suffix
	Purpose of issue FOR INFORMATION
	TRANSPORT
	TRANSPORT SCOTLAND Project Title
To	A720
TO DALKEITH	SHERIFFHALL ROUNDABOUT
KEITH	
	Drawing Title
	AERIAL PLAN OF OPTION C
	Designed         Drawn         Checked         Approved         Date           BM         BM         AM         ZM         28/03/2017
	AECOM Internal Project No. Suitability 60470009
	Scale @ A1         Zone           1:5,000
	THIS DOCUMENT HAS BEEN PREPARED PURSUANT TO AND SUBJECT TO THE TERMS OF AECOM APPOINTMENT BY ITS CLIENT. AECOM ACCEPTS NO LIABILITY FOR ANY USE OF THIS
	DOCUMENT OTHER THAN BY ITS ORIGINAL CLIENT OR FOLLOWING AECOM' EXPRESS AGREEMENT TO SUCH USE, AND ONLY FOR THE PURPOSES FOR WHICH IT WAS PREPARED AND PROVIDED.
	AECOM Infrastructure & Environment UK Limited
the second se	120 Bothwell Street
	Tel:+44 (0)141 248 0300
	www.aecom.com Drawing Number Rev
	FIGURE 1.3 2













PROJECT: A720 Sheriffhall Roundabout Improvement Transport Scotland CLIENT:

OS reference: Distance to Proposal: Camera:

332000 668663 0m Canon EOS 5D Mk2 Lens: Date: Paper size:

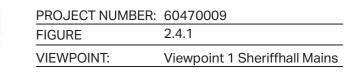
50mm (Canon EF 50mm f/1.8) 29/05/15 Confirmed 23/01/17 A3




1Tanfield, Edinburgh, EH3 5DA, UK T +44-(0)-131-301-8600 aecom.com

This drawing has been produced for the use of AECOM's client. It may not be used, modified or relied upon by third parties, except as agreed by AECOM or as required by law.

AECOM accepts no responsibility, and denies any liability whatsoever, to any party that uses or relies upon this drawing without AECOM's express written consent.





PROJECT: A720 Sheriffhall Roundabout Improvement Transport Scotland CLIENT:

OS reference: Distance to Proposal: Camera:

331546 668269 c. 10m Canon EOS 5D Mk2 Lens: Date: Paper size:


50mm (Canon EF 50mm f/1.8) 29/05/15 Confirmed 23/01/17 A3



1Tanfield, Edinburgh, EH3 5DA, UK T +44-(0)-131-301-8600 aecom.com

This drawing has been produced for the use of AECOM's client. It may not be used, modified or relied upon by third parties, except as agreed by AECOM or as required by law.

AECOM accepts no responsibility, and denies any liability whatsoever, to any party that uses or relies upon this drawing without AECOM's express written consent.





PROJECT: A720 Sheriffhall Roundabout Improvement Transport Scotland CLIENT:

OS reference: Distance to Proposal: Camera:

331629 668049 c. 30m Canon EOS 5D Mk2

Lens: Date: Paper size: 50mm (Canon EF 50mm f/1.8) 29/05/15 Confirmed 23/01/17 A3




1Tanfield, Edinburgh, EH3 5DA, UK T +44-(0)-131-301-8600 aecom.com

This drawing has been produced for the use of AECOM's client. It may not be used, modified or relied upon by third parties, except as agreed by AECOM or as required by law.

AECOM accepts no responsibility, and denies any liability whatsoever, to any party that uses or relies upon this drawing without AECOM's express written consent.

This image provides landscape and visual context only





PROJECT: A720 Sheriffhall Roundabout Improvement Transport Scotland CLIENT:

OS reference: Distance to Proposal: Camera:

331970 667938 c. 10m Canon EOS 5D Mk2

Lens: Date: Paper size:


50mm (Canon EF 50mm f/1.8) 29/05/15 Confirmed 23/01/17 A3



1Tanfield, Edinburgh, EH3 5DA, UK T +44-(0)-131-301-8600 aecom.com

This drawing has been produced for the use of AECOM's client. It may not be used, modified or relied upon by third parties, except as agreed by AECOM or as required by law.

AECOM accepts no responsibility, and denies any liability whatsoever, to any party that uses or relies upon this drawing without AECOM's express written consent.





**PROJECT:** A720 Sheriffhall Roundabout Improvement Transport Scotland CLIENT:

OS reference: Distance to Proposal: Camera:

330533 667960 c. 400m Canon EOS 5D Mk2 Lens: Date: Paper size:


50mm (Canon EF 50mm f/1.8) 23/01/17 A3



1Tanfield, Edinburgh, EH3 5DA, UK T +44-(0)-131-301-8600 aecom.com

This drawing has been produced for the use of AECOM's client. It may not be used, modified or relied upon by third parties, except as agreed by AECOM or as required by law.

AECOM accepts no responsibility, and denies any liability whatsoever, to any party that uses or relies upon this drawing without AECOM's express written consent.





**PROJECT:** A720 Sheriffhall Roundabout Improvement Transport Scotland CLIENT:

OS reference: Distance to Proposal: Camera:

330856 667820 c. 100m Canon EOS 5D Mk2 Lens: Date: Paper size:


50mm (Canon EF 50mm f/1.8) 29/05/15 Confirmed 23/01/17 A3



1Tanfield, Edinburgh, EH3 5DA, UK T +44-(0)-131-301-8600 aecom.com

This drawing has been produced for the use of AECOM's client. It may not be used, modified or relied upon by third parties, except as agreed by AECOM or as required by law.

AECOM accepts no responsibility, and denies any liability whatsoever, to any party that uses or relies upon this drawing without AECOM's express written consent.





**PROJECT:** A720 Sheriffhall Roundabout Improvement Transport Scotland CLIENT:

OS reference: Distance to Proposal: c. 200m Camera:

331580 667447 Canon EOS 5D Mk2 Lens: Date: Paper size:


50mm (Canon EF 50mm f/1.8) 29/05/15 Confirmed 23/01/17 A3

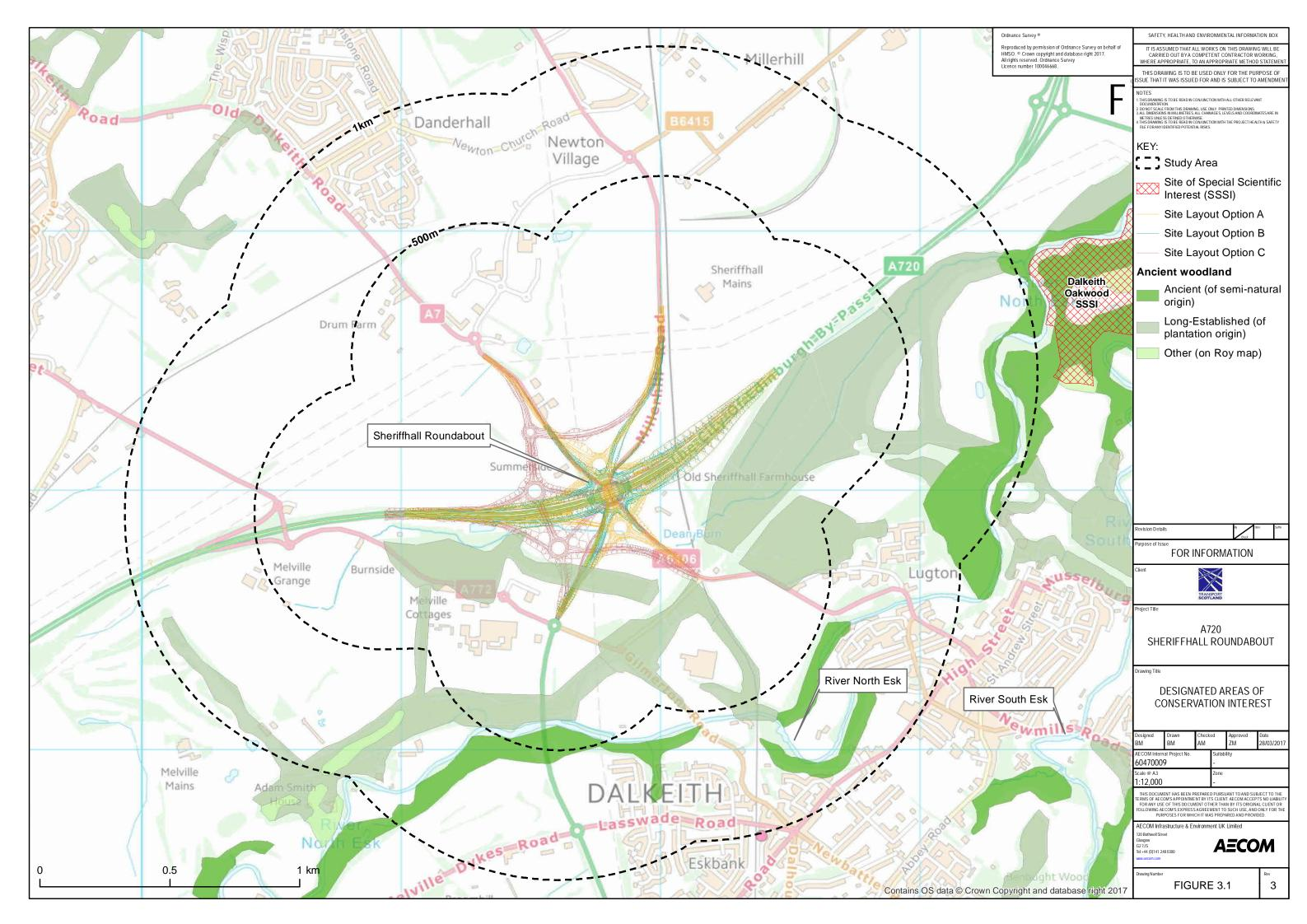


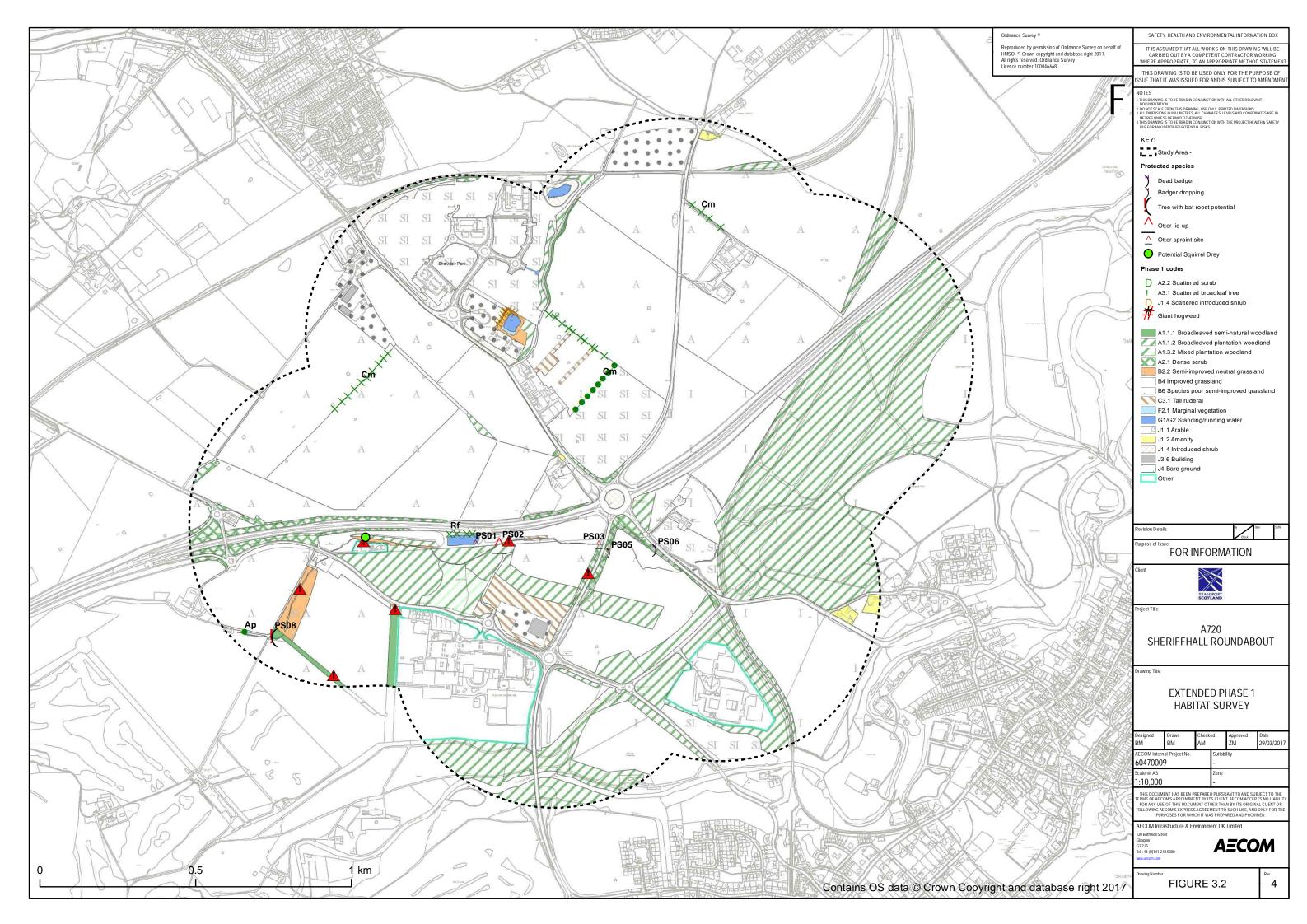
1Tanfield, Edinburgh, EH3 5DA, UK T +44-(0)-131-301-8600 aecom.com

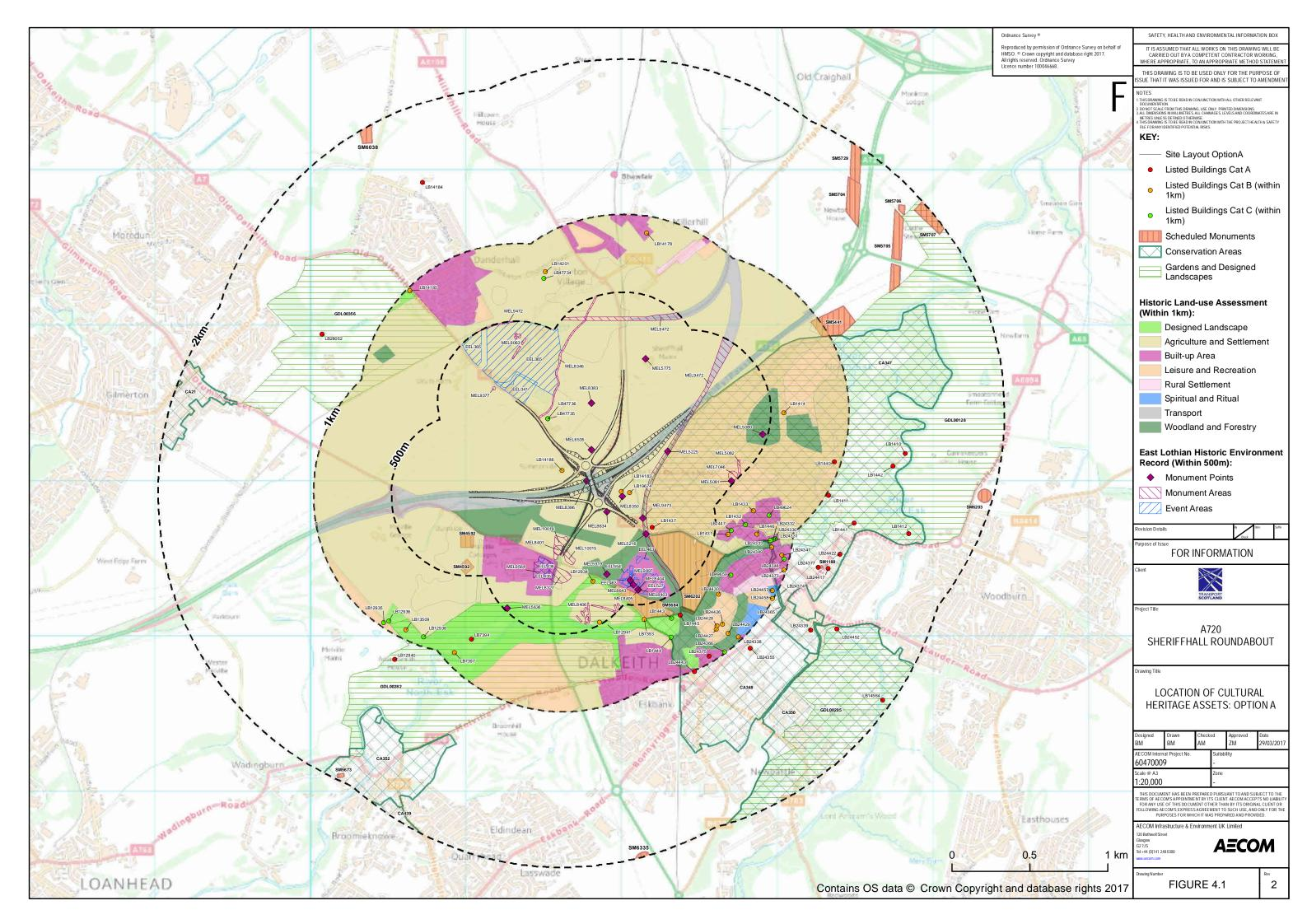
This drawing has been produced for the use of AECOM's client. It may not be used, modified or relied upon by third parties, except as agreed by AECOM or as required by law.

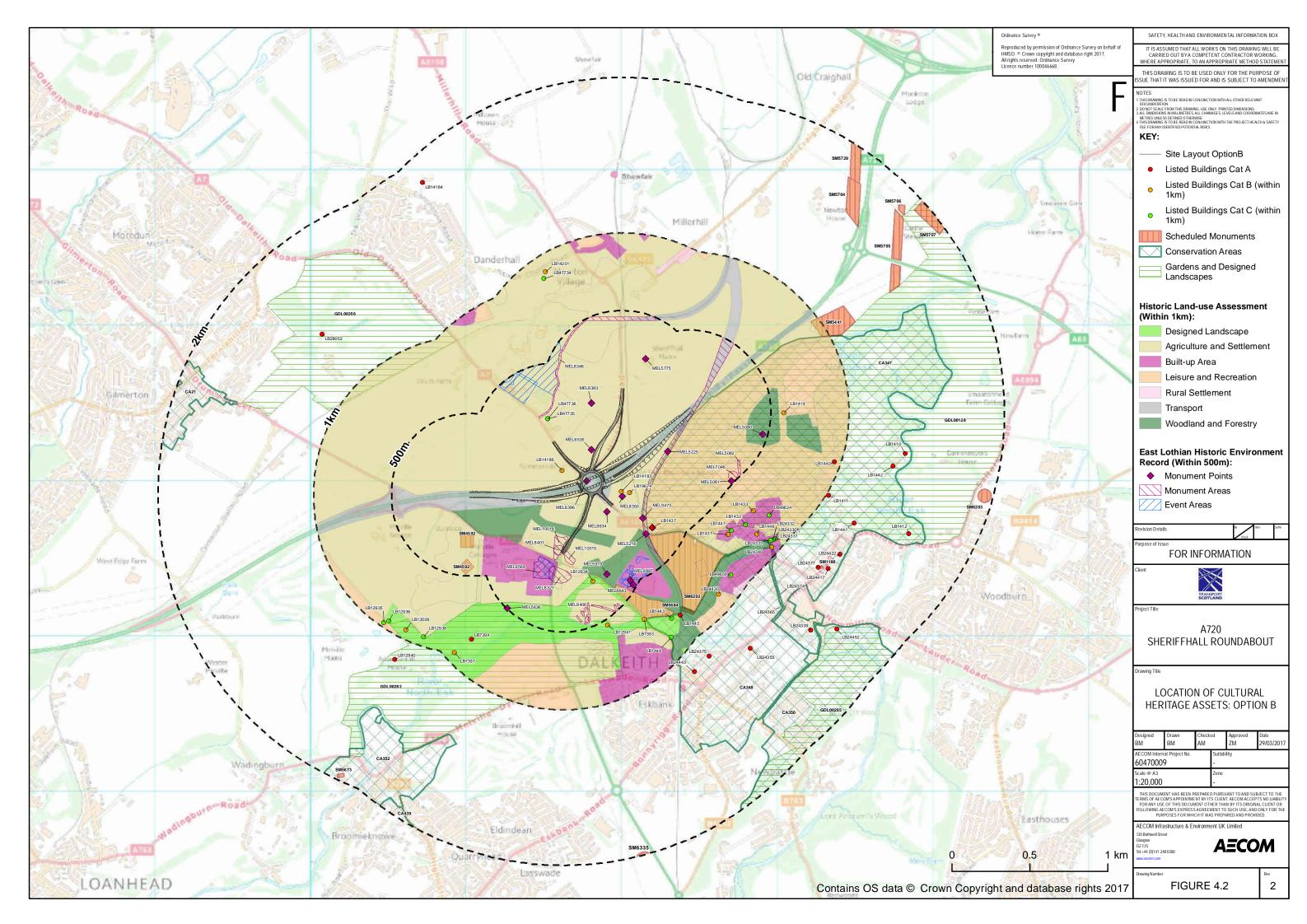
AECOM accepts no responsibility, and denies any liability whatsoever, to any party that uses or relies upon this drawing without AECOM's express written consent.

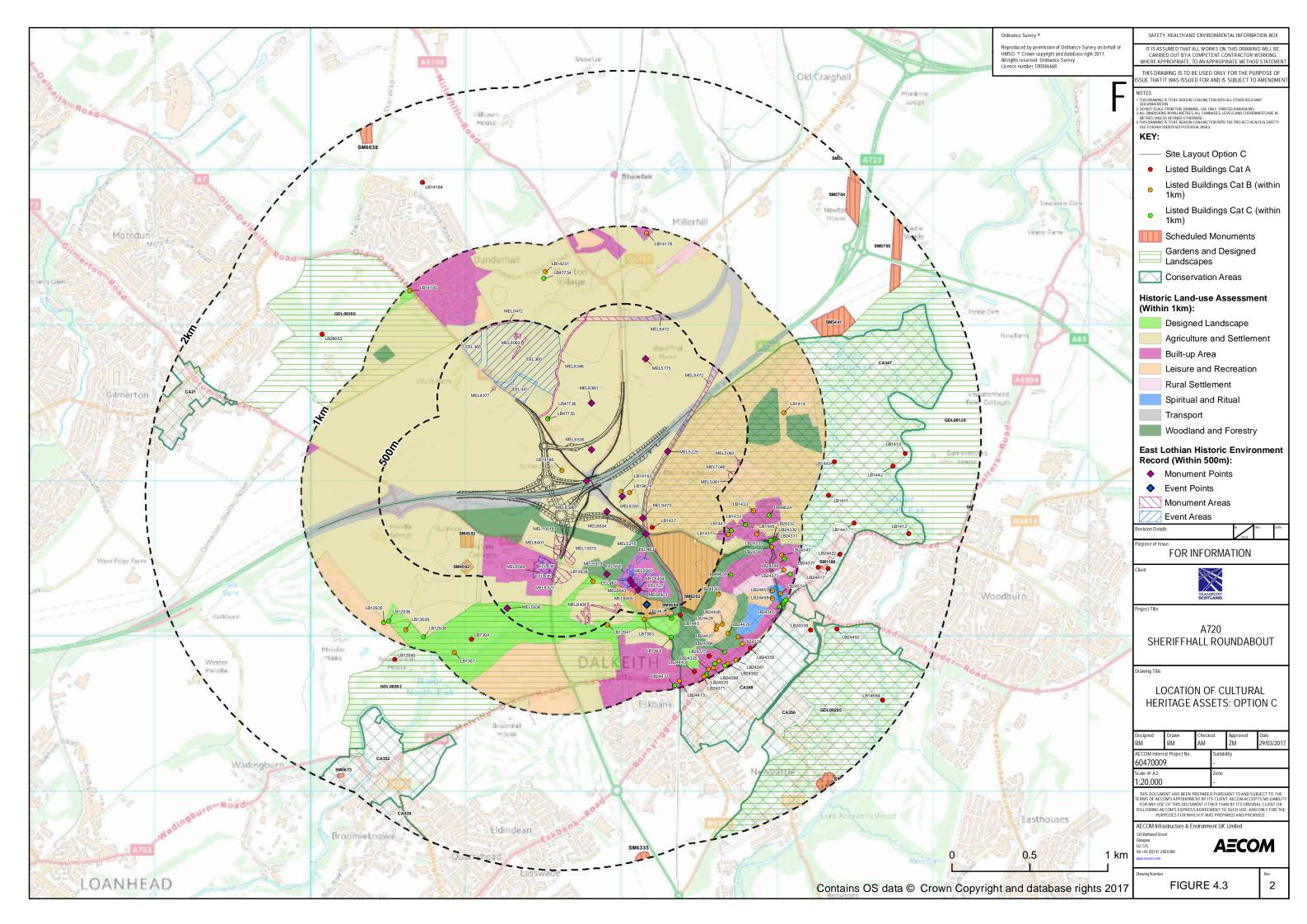


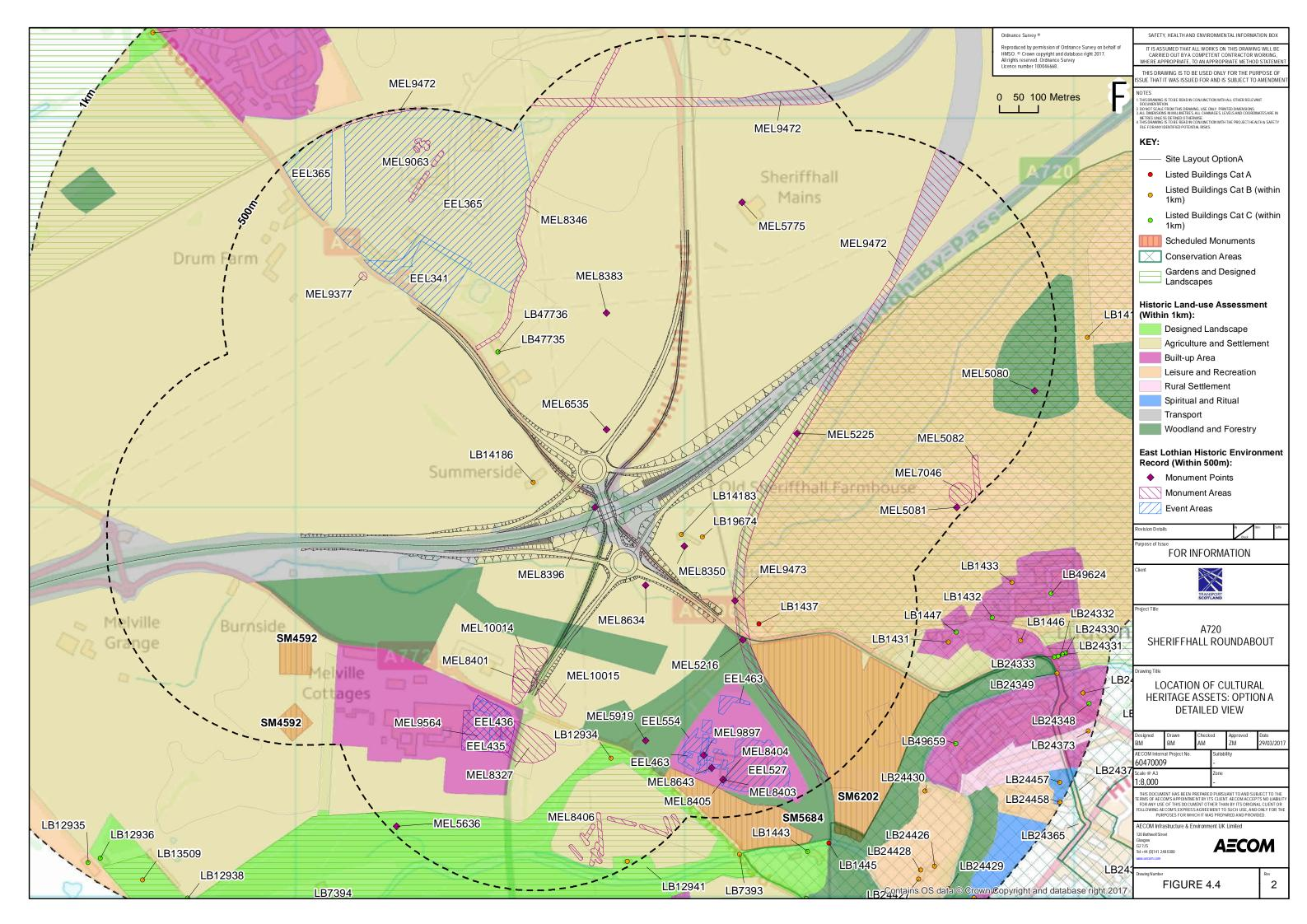


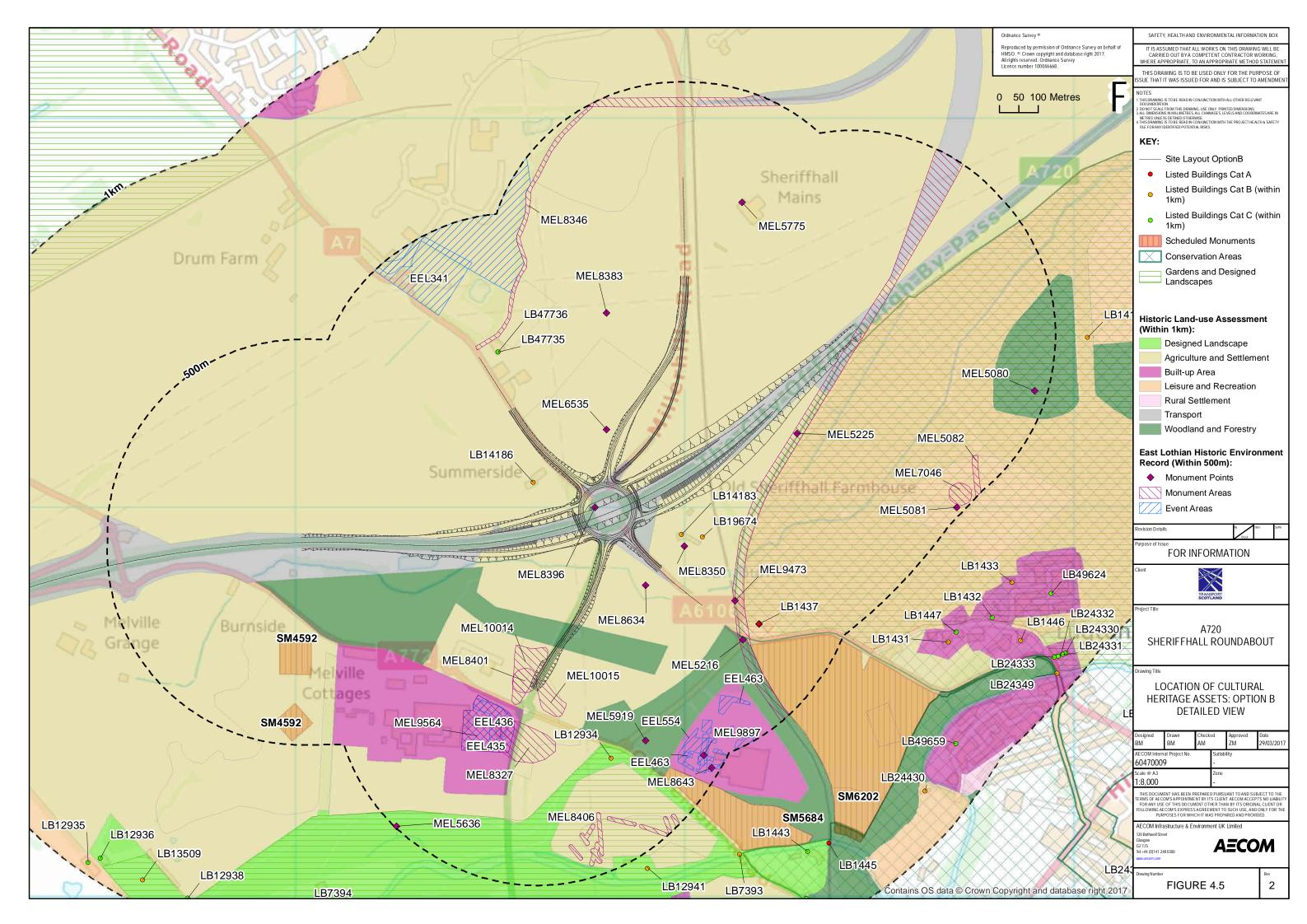


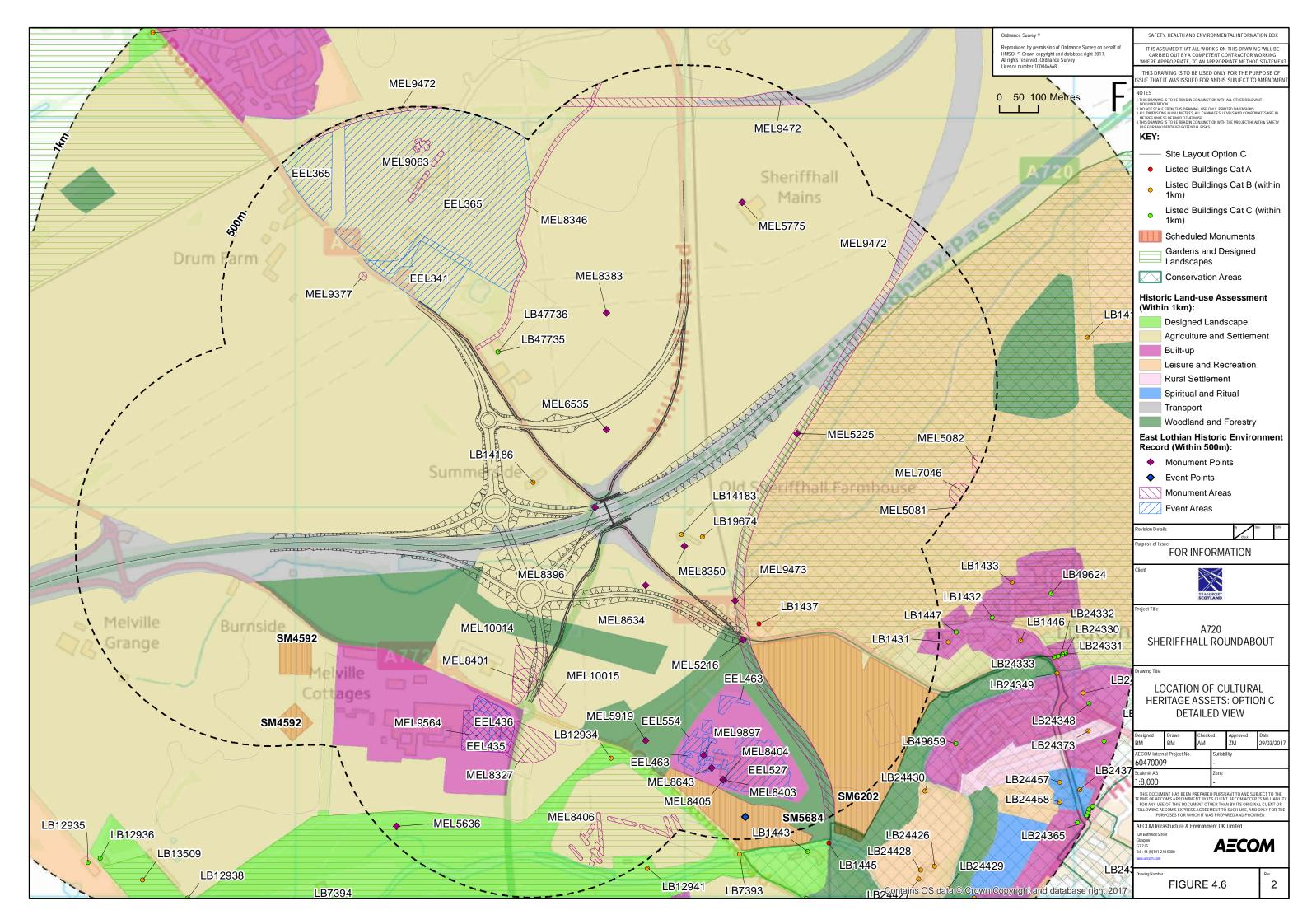






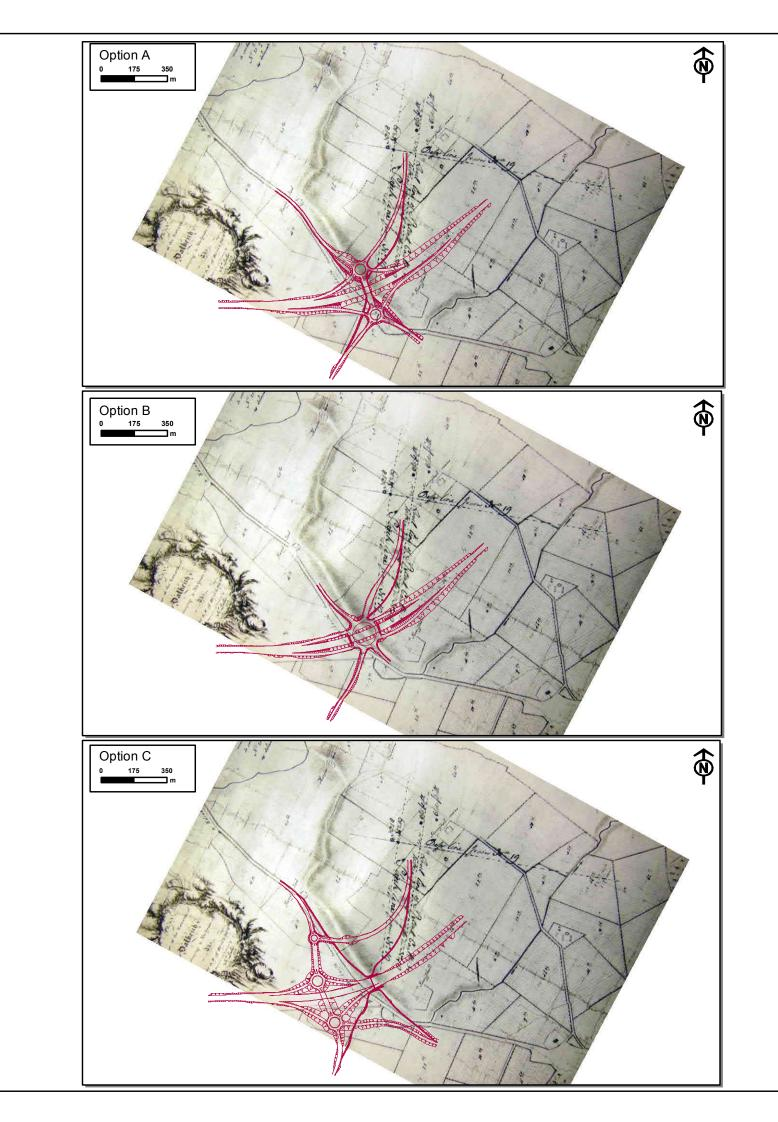




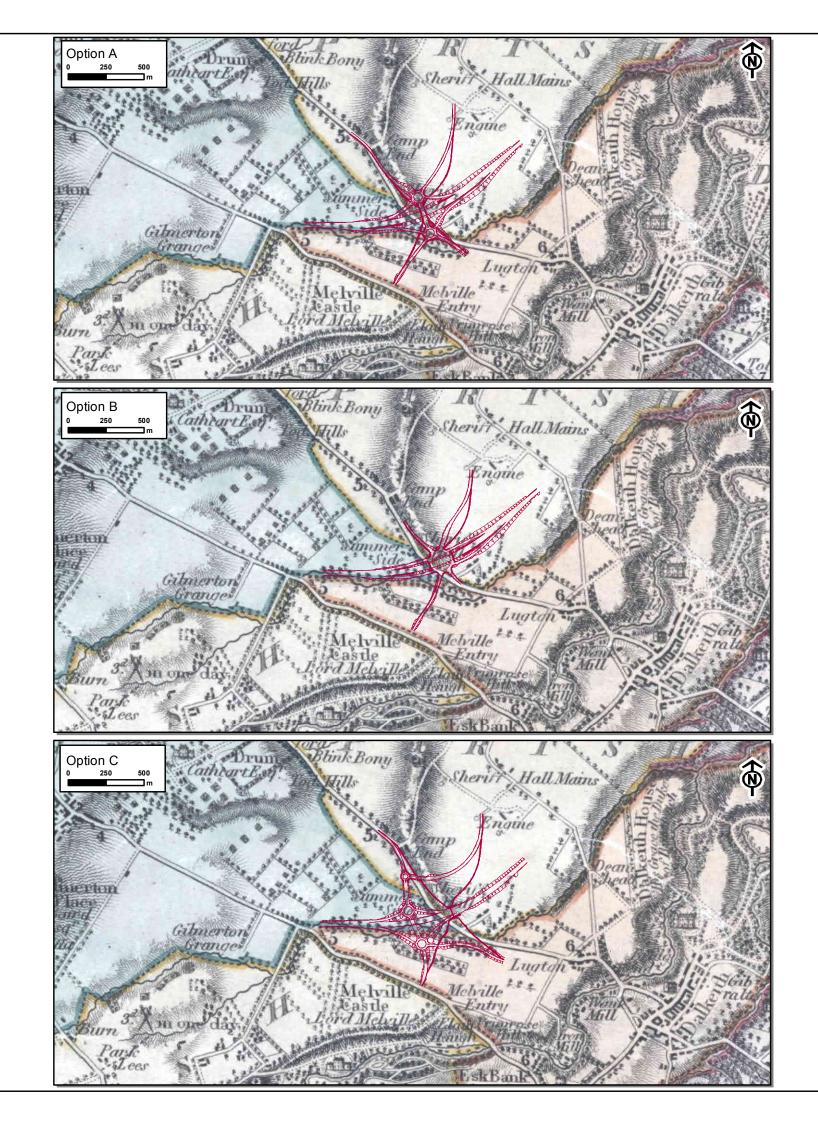




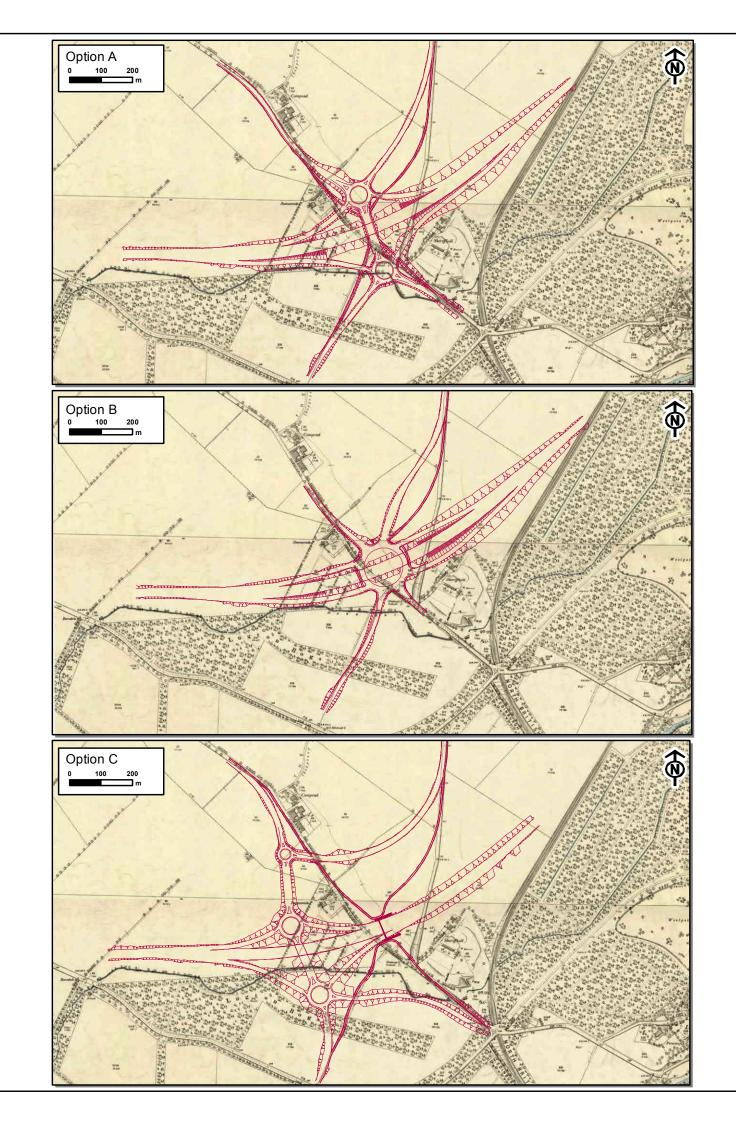
SAFETY, HEALTH AND ENVIRONMENTAL INFORMATION BOX Ordnance Survey ® Reproduced by permission of Ordnance Survey on behalf of HMSO. © Crown copyright and database right 2017. All rights reserved. Ordnance Survey Licence number 100046668. IT IS ASSUMED THAT ALL WORKS ON THIS DRAWING WILL BE CARRIED OUT BYA COMPETENT CONTRACTOR WORKING, WHERE APPROPRIATE, TO AN APPROPRIATE METHOD STATEMEN THIS DRAWING IS TO BE USED ONLY FOR THE PURPOSE OF SUE THAT IT WAS ISSUED FOR AND IS SUBJECT TO AMENDMENT OTES NO IES I HIS BRAWING IS TO BE READ IN CONJUNCTION WITH ALL OTHER RELEVANT DOCUMENTATION 20 DONT STOLEFRON THIS DRAWING, USE ONLY PRINTED DIMENSIONS 3 ALL DIREISKINS MULL METRES, ALL CHANAGES LEVELS AND COORDINATES ARE IN METRES UNLESS DE REND O THERWIS 4 THISD MAY SOLD FOR DO HOLD MICH. THE FORMARY DEDITIED POTENTIAL RISKS. evision Details urpose of Issue FOR INFORMATION × TRANSPOR roject Title A720 SHERIFFHALL ROUNDABOUT rawing Title HISTORIC MAPS 1752-1755 AND 1776 16/03/2017 ZM FCOM I 60470009 Scale @ A3 1:20,000 THIS DOCUMENT HAS BEEN PREPARE D PURSUANT TO AND SUBJECT TO THE RNIS OF AECOMPS APPOINTMENT BY IT'S CLIENT. AECOM ACCEPTS NO LABILIS FOR AVY USE OF THIS DOCUMENT OTHER THAN BY IT'S ORIGINAL CLIENT OR OLLOWING AECOMPS EXPRESS AGREEMENT TO SUCH USE, AND ONLY FOR TH PURPOSES FOR WHICH IT WAS PREPARED AND PROVIDED. AECOM Infrastructure & Environment UK Limited 20 Bothwell Street AECOM Glasgow G2 7JS Tel:+44 (0)141 248 0300 rawing Numbe FIGURE 4.7 1



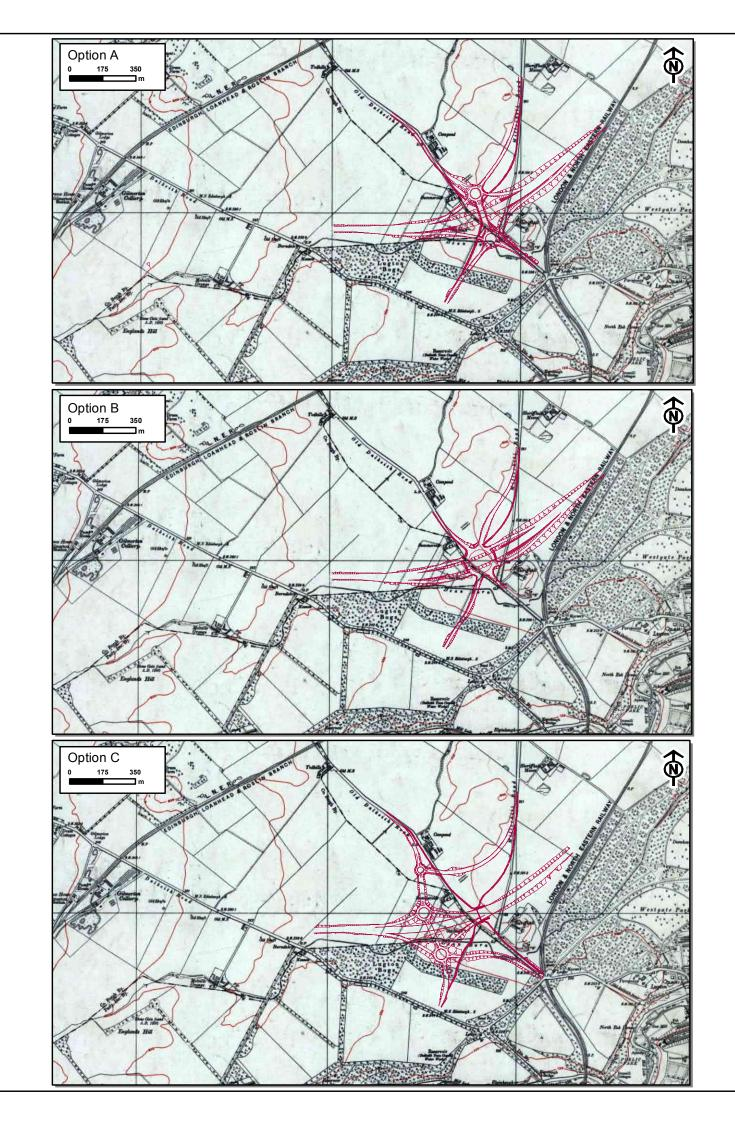
SAFETY, HEALTH AND ENVIRONMENTAL INFORMATION BOX Ordnance Survey ® Reproduced by permission of Ordnance Survey on behalf of HMSO. © Crown copyright and database right 2017. All rights reserved. Ordnance Survey Licence number 100046668. IT IS ASSUMED THAT ALL WORKS ON THIS DRAWING WILL BE CARRIED OUT BY A COMPETENT CONTRACTOR WORKING, WHERE APPROPRIATE, TO AN APPROPRIATE METHOD STATEMENT THIS DRAWING IS TO BE USED ONLY FOR THE PURPOSE OF SSUE THAT IT WAS ISSUED FOR AND IS SUBJECT TO AMENDMENT NOTES NOTES I THIS DRAWING IS TO BE BEAD IN CONLINCTION WITH ALL OTHER RELEVANT DOCUMENTATION 2 DONOT SCALE FROM THIS DRAWING, USE ONLY PRINTED DIMENSIONS 3 ALL DIMENSIONS IN MILL METRES, ALL CHANAGES LEVELS AND COORDINATES ARE IN METRES INLESS DEFINED OTHERWISE, TO MUNITH THE PROJECT HEALTH & SAFETY FLEF ORAMY DESITIED OTENTIAL REVIS. evision Details / Purpose of Issue FOR INFORMATION × SCOTLANE Project Title A720 SHERIFFHALL ROUNDABOUT Drawing Title 1779 PLAN OF BARONY OF SHERIFFHALL AND LANDS OF LUGTON Designed BM 16/03/201 BM AM ZM AECOM Internal Pr 60470009 Scale @ A3 1:20,000 THIS DOCUMENT HAS BEEN PREPARED PURSUANT TO AND SUBJECT TO THE TERMS OF AECOMS APPOINTMENT BY ITS CLIENT. AECOM ACCEPTS NO LABUIT FOR ANY USE OF THIS DOCUMENT OTHER THAN BY ITS ORIGINAL CLIENT OR FOLLOWING AECOMS EXPRESS AGREEMENT TO SUCH USE, AND ONLY FOR THE PURPOSES FOR WHICH IT WAS PREPARED AND PROVIDED. AECOM Infrastructure & Environment UK Limited 120 Bothwell Street Glasgow G2 7JS Tel:+44 (0)141 248 0300 AECOM Drawing Number 0 FIGURE 4.8



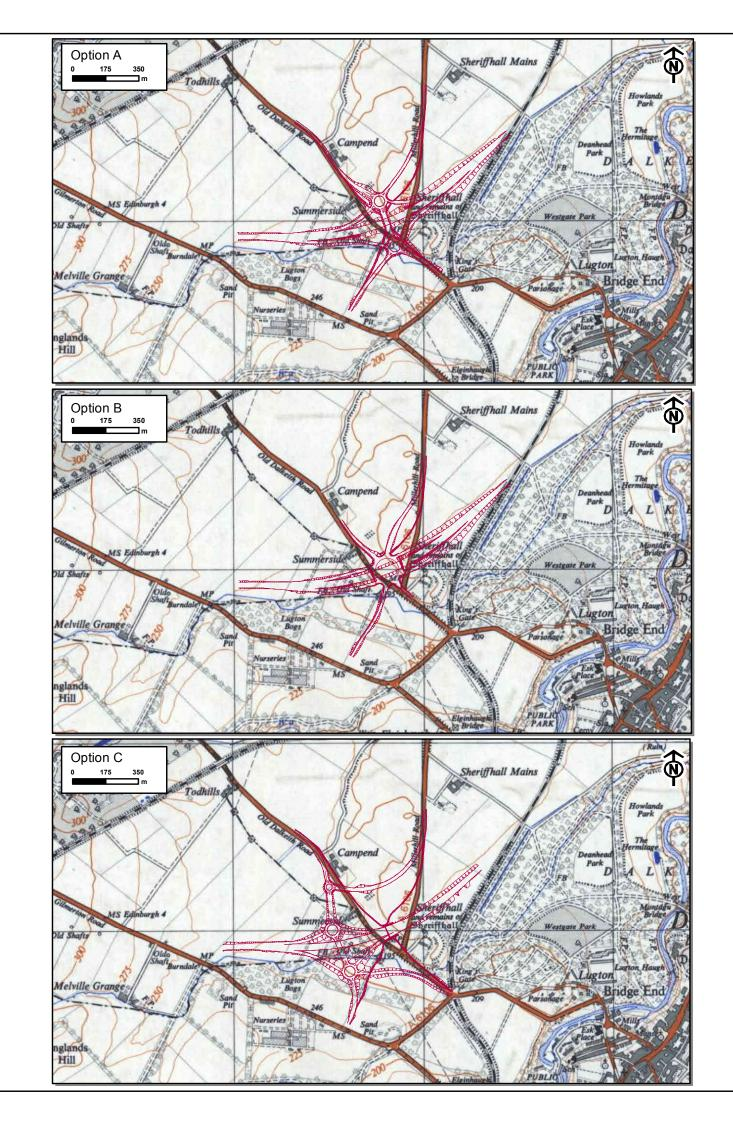
SAFETY, HEALTH AND ENVIRONMENTAL INFORMATION BOX Ordnance Survey ® Reproduced by permission of Ordnance Survey on behalf of HMSO. © Crown copyright and database right 2017. All rights reserved. Ordnance Survey Licence number 100046668. IT IS ASSUMED THAT ALL WORKS ON THIS DRAWING WILL BE CARRIED OUT BY A COMPETENT CONTRACTOR WORKING, WHERE APPROPRIATE, TO AN APPROPRIATE METHOD STATEMEN THIS DRAWING IS TO BE USED ONLY FOR THE PURPOSE OF SUE THAT IT WAS ISSUED FOR AND IS SUBJECT TO AMENDME OTES THIS DRAWING IS TO BE READ IN CONJUNCTION WITH ALL OTHER RELEVANT DOCUMENTATION. DOCUMENTATION. DO NOT SCALE FROM THIS DRAWING, USE ONLY PRINTED DIMENSIONS. ALL DIMENSIONS IN MILLIMETRES, ALL CHAINAGES, LEVELS AND COORDINATES ARE IN ALL DMIRNOUNS IN MILIMEINES, ALL OMMINUES, LEVILLO AND COORDINATION COMMUNICATION AND
METRES UNESS DEFINED OTHERWISE.
 A THIS DRAWING IS TO BE READ IN CONJUNCTION WITH THE PROJECT HEALTH & SAFETY
FILE FORANY IDENTIFIED POTENTIAL RISKS. vision Details rpose of Issue FOR INFORMATION × TRANSPOR roject Title A720 SHERIFFHALL ROUNDABOUT awing Title 1816 JAMES KNOX, MAP OF THE SHIRE OF EDINBURGH [NATIONAL LIBRARY OF SCOTLAND EMS.S.37 17/03/201 BM ZM ECOM Ir 60470009 cale @ A3 1:25,000 THIS DOCUMENT HAS BEEN PREPARE D PURSUANT TO AND SUBJECT TO THI RNIS OF AECOMS APPOINTMENT BY ITS CLIENT. AECOM ACCEPTS NO LABLE FOR AVY USE OF THIS DOCUMENT OTHER THAN BY ITS ORIGINAL CLIENT OF OLLOWING AECOMS EXPRESS A GREENANT TO SUCH USE, AND ONLY FOR TH PURPOSES FOR WHICH IT WAS PREPARED AND PROVIDED. AECOM Infrastructure & Environment UK Limited 20 Bothwell Stree AECOM Glasgow G2 7JS Tel:+44 (0)141 248 0300 rawing Numb FIGURE 4.9 1



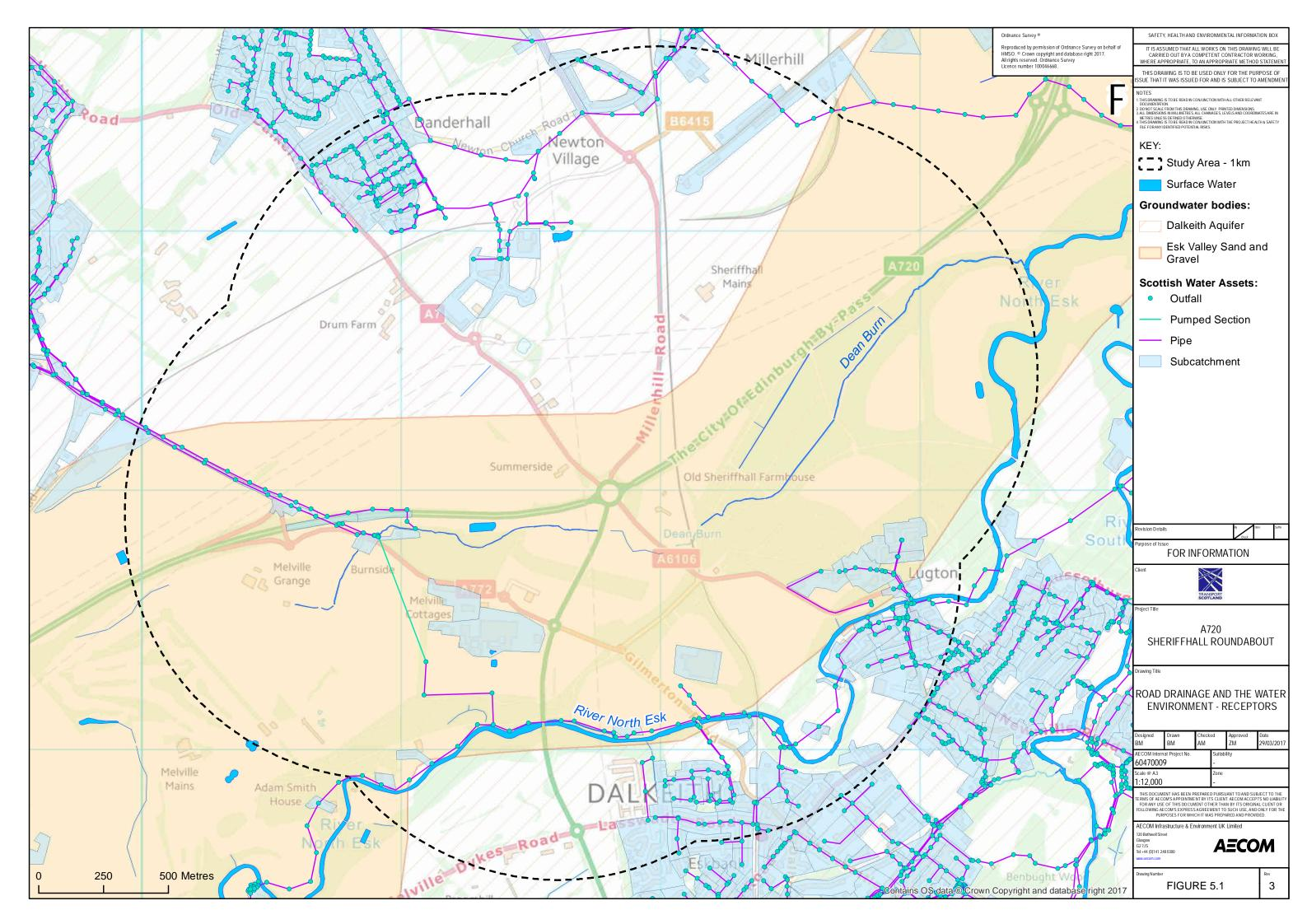
Ordnance Survey ®	SAFETY, HEALTH AND ENVIRONMENTAL INFORMATION BOX
Reproduced by permission of Ordnance Survey on behalf of HMSO. © Crown copyright and database right 2017. All rights reserved. Ordnance Survey	IT IS ASSUMED THAT ALL WORKS ON THIS DRAWING WILL BE CARRIED OUT BYA COMPETENT CONTRACTOR WORKING, WHERE APPROPRIATE, TO AN APPROPRIATE METHOD STATEMENT
Licence number 100046668.	THIS DRAWING IS TO BE USED ONLY FOR THE PURPOSE OF ISSUE THAT IT WAS ISSUED FOR AND IS SUBJECT TO AMENDMENT
	Revision Details
	Purpose of Issue FOR INFORMATION
	Cient
	A720 SHERIFFHALL ROUNDABOUT
	Drawing Title 1894 ORDNANCE SURVEY EDINBURGHSHIRE, 2ND EDITION, SHEETS 008.06 & 008.02
	Designed BM         Drawn BM         Checked AM         Approved ZM         Date 17/03/2017           AECOM Internal Project No.         Suitability         -           60470009         -
	Scale @ A3 Zone 1:12,000 - This Document has been prepared pursuant to and subject to the terms of Accoms appointment by its client. Accom Accepts no Liability for Anv use of this bocument of the than by its original client or following Accoms Express Accelement to Subt Use, Ano Onv For The purposes for Which it was prepared and provided.
	AECOM Infrastructure & Environment UK Limited 120 Bothwell Street Glaggow G27JS Tet +44 (0)141 248 0300 www.aecom.com
	Drawing Number Rev FIGURE 4.10

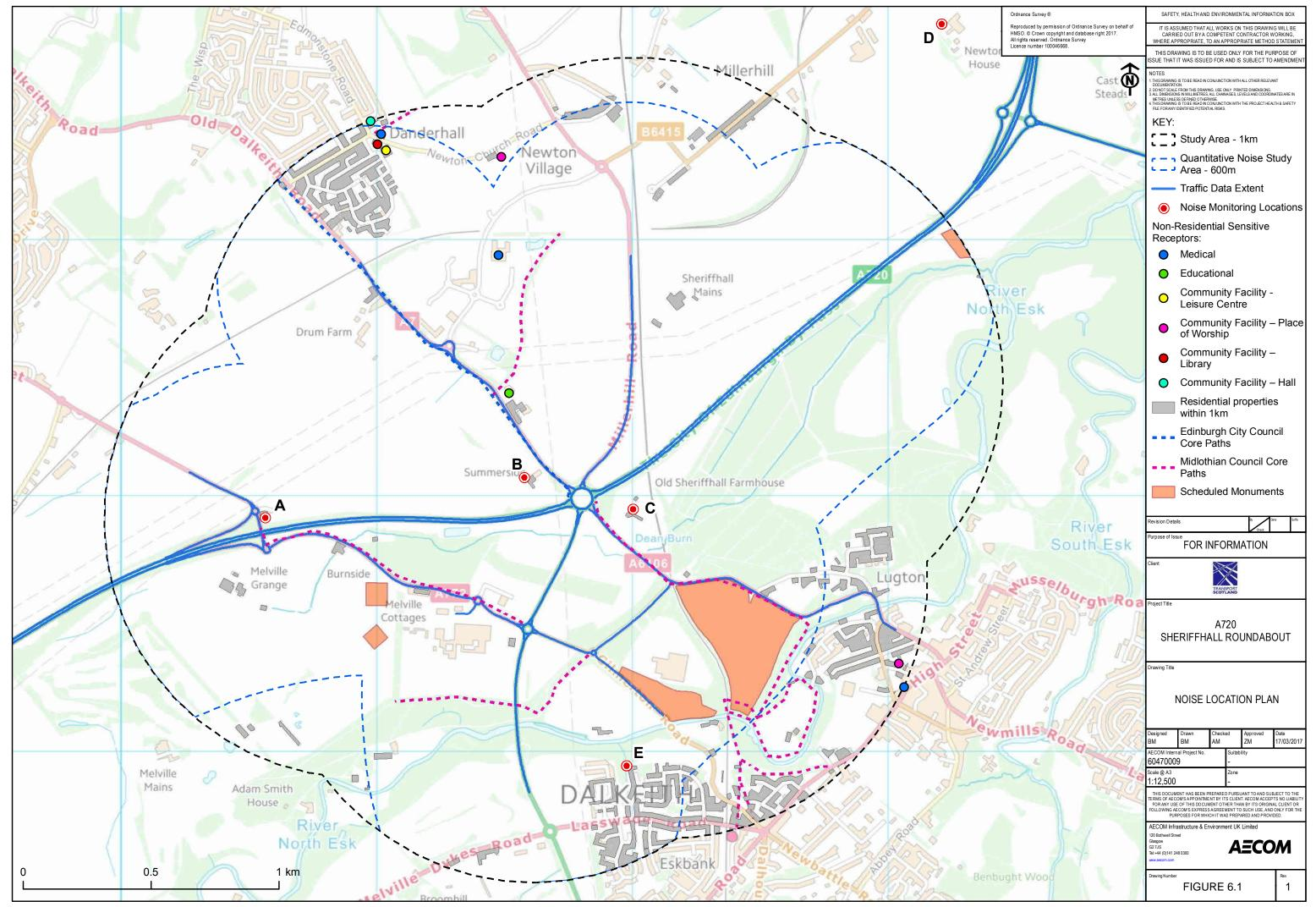


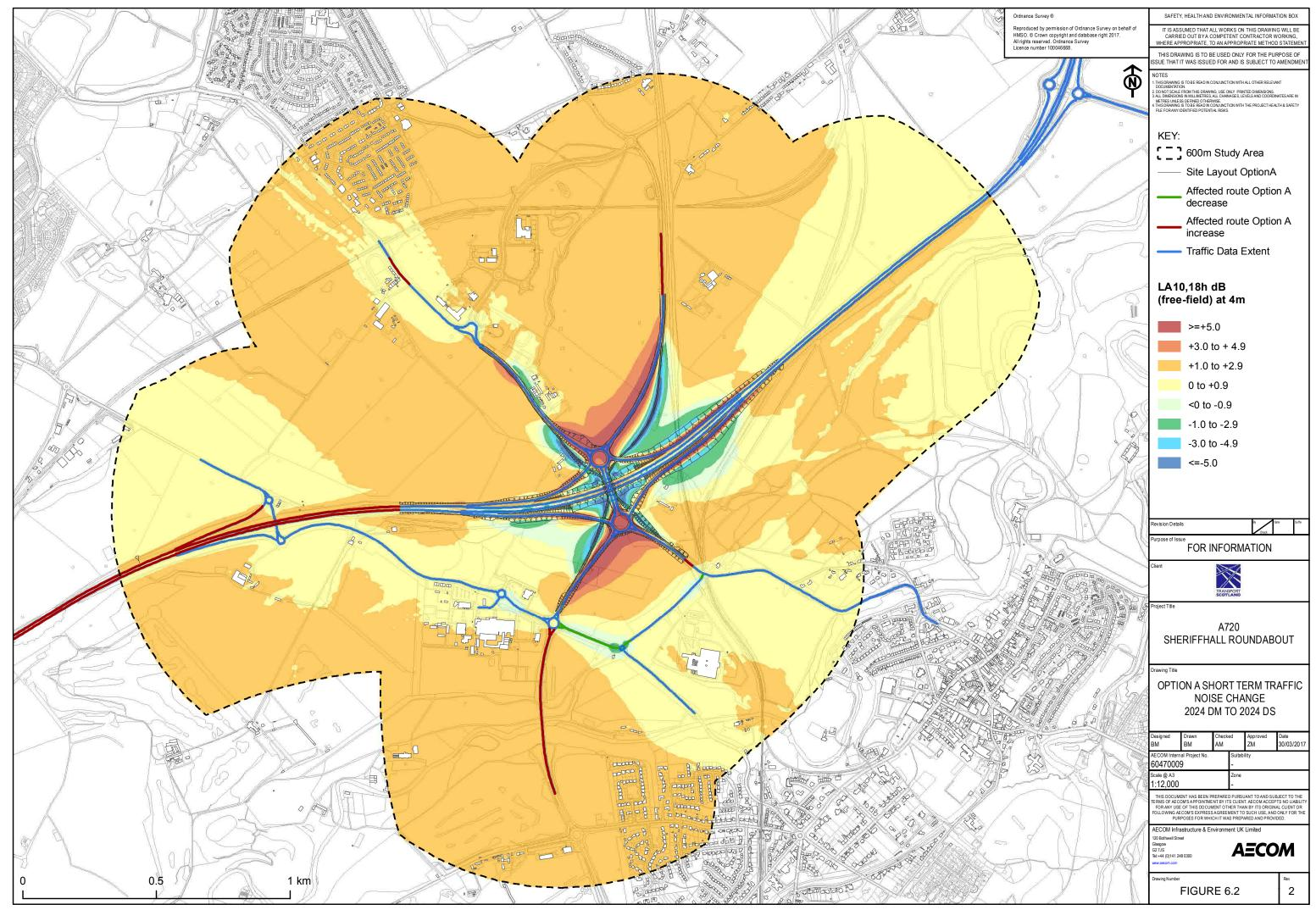
	<del>ر                                     </del>
Ordnance Survey ®	SAFETY, HEALTH AND ENVIRONMENTAL INFORMATION BOX
Reproduced by permission of Ordnance Survey on behalf of HMSO. © Crown copyright and database right 2017. All rights reserved. Ordnance Survey	IT IS ASSUMED THAT ALL WORKS ON THIS DRAWING WILL BE CARRIED OUT BY A COMPETENT CONTRACTOR WORKING, WHERE APPROPRIATE, TO AN APPROPRIATE METHOD STATEMENT
Licence number 100046668.	THIS DRAWING IS TO BE USED ONLY FOR THE PURPOSE OF ISSUE THAT IT WAS ISSUED FOR AND IS SUBJECT TO AMENDMENT
	NOTES
	Revision Details
	Clent TRANSPORT
	A720 SHERIFFHALL ROUNDABOUT
	Drawing Title 1944 EDINBURGHSHIRE SHEET VIII.NW, SCALE 6IN TO 1 MILE
	Designed BM         Drawn BM         Checked AM         Approved ZM         Dale 17/03/2017           AECOM Internal Project No.         Suitability         -         -           60470009         -         -         -           Scale @ A3 1:20,000         -         -         -
	THE DOCUMENT HAS BEEN PREPARED PURSUANT TO AND SUBJECT TO THE TERMS OF ACOMS APPOINTMENTEY ITS CUENT. ACOM ACCEPTS NO LUBILITY POR ANY USE OF THIS DOCUMENT OTHER THAN BY ITS ORIGINAL CUENT OR FOLLOWING AECOMS EXPRESS AGREEMENT TO SUCH USE. AND ON Y FOR THE PURPOSES FOR WHICH IT WAS PREPARED AND PROVIDED. AECOM Infrastructure & Environment UK Limited
	120 Bothwell Street Glagow (2735 Tet-44 (0)141 248 0300 www.acom.com
	FIGURE 4.11

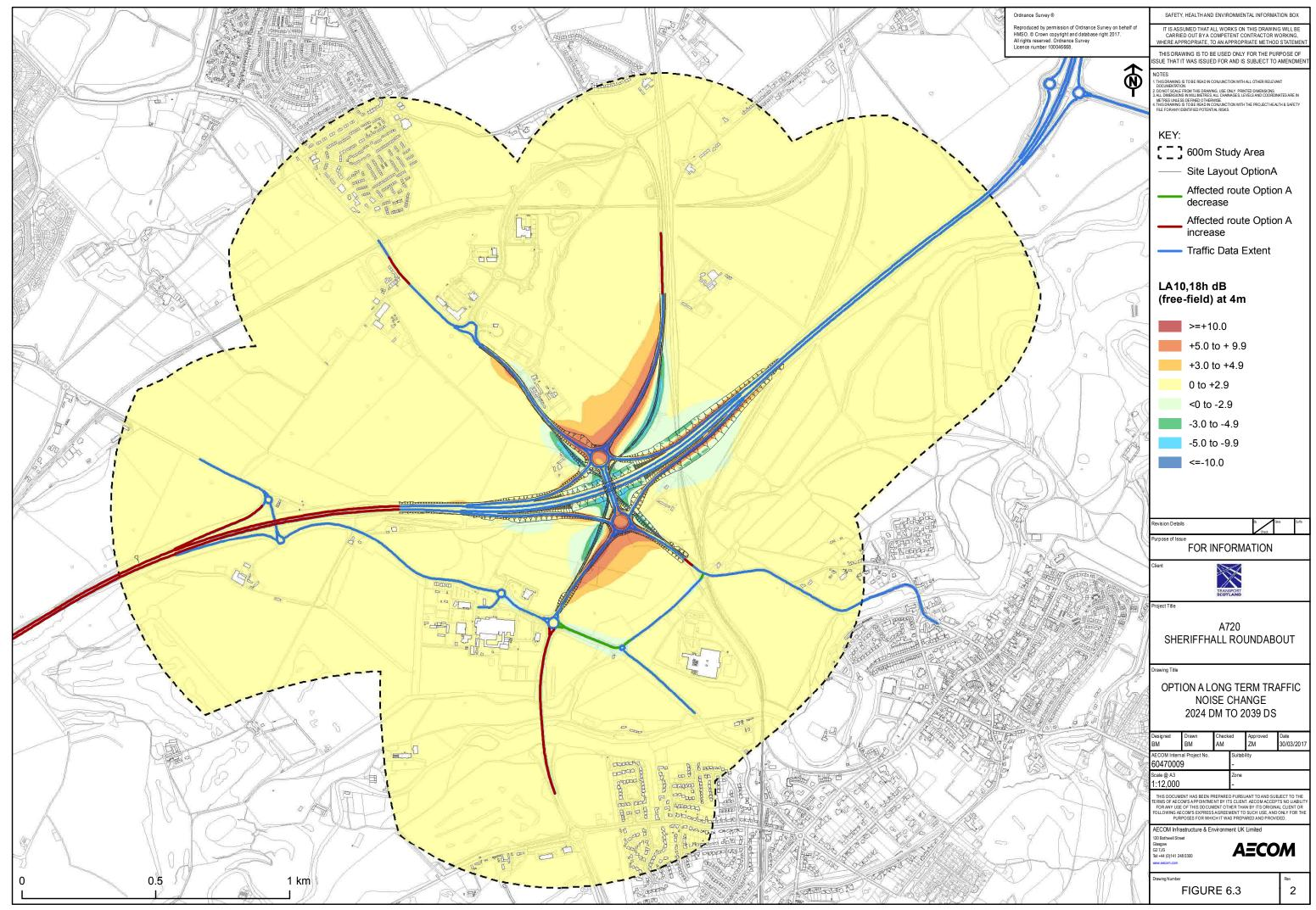


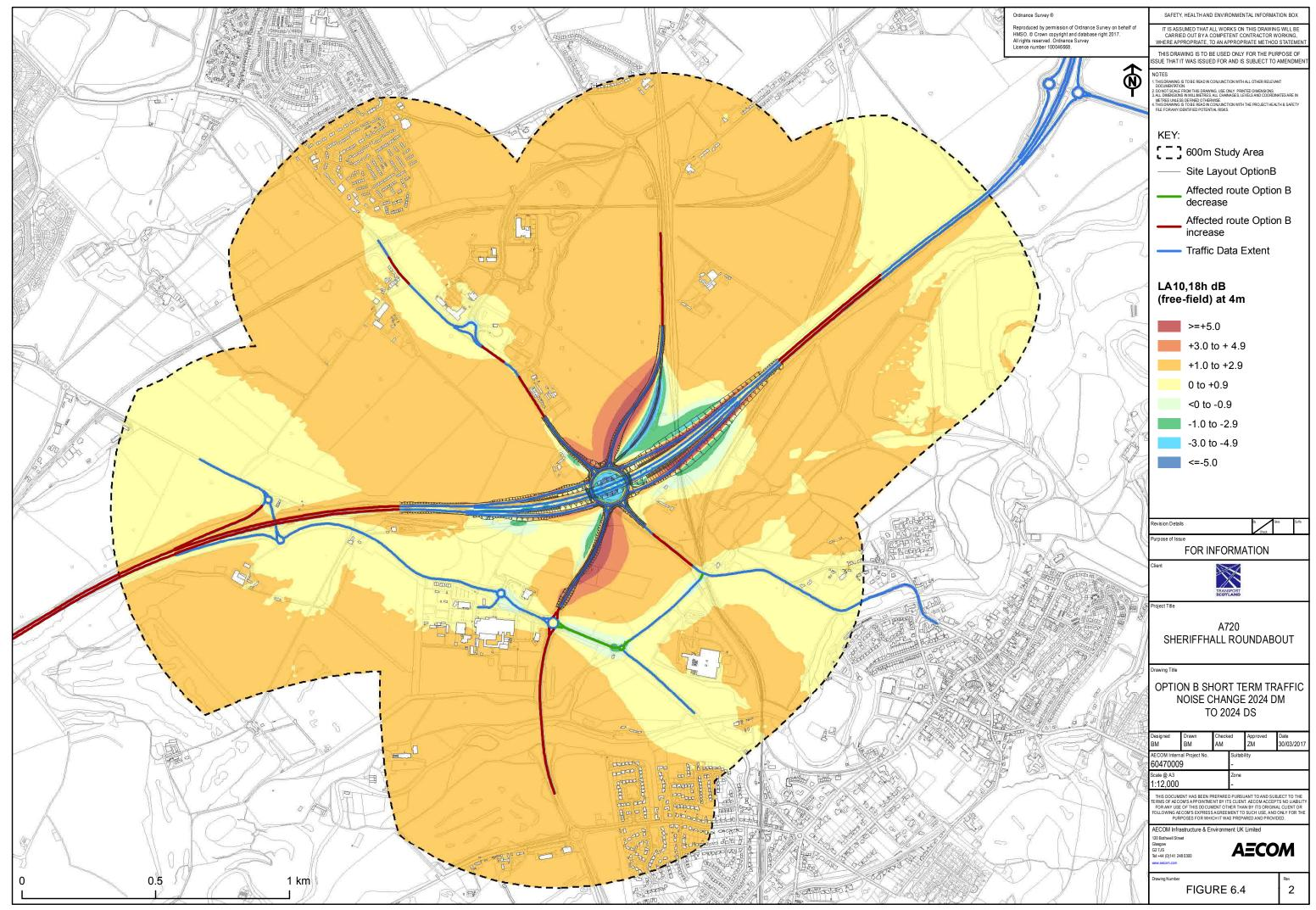
Ordnance Survey ®	SAFETY, HEALTH AND ENVIRONMENTAL INFORMATION BOX
Reproduced by permission of Ordnance Survey on behalf of HMSO. © Crown copyright and database right 2017. All rights reserved. Ordnance Survey	IT IS ASSUMED THAT ALL WORKS ON THIS DRAWING WILL BE CARRIED OUT BYA COMPETENT CONTRACTOR WORKING, WHERE APPROPRIATE, TO AN APPROPRIATE METHOD STATEMENT
Licence number 100046668.	THIS DRAWING IS TO BE USED ONLY FOR THE PURPOSE OF ISSUE THAT IT WAS ISSUED FOR AND IS SUBJECT TO AMENDMENT
	NOTES 1. THISDRAWING IS TO BE READ IN CONLINCTION WITH ALL OTHER RELEVANT DOCUMENTATION. 2. DUNOT SALE PROVINE DRAWING USE ONLY PRIVITED DIMENSIONS 3. METRES UNLESS DEFINED OTHERWISE. 4. THISDRAWING STORE READ IN COUNTLING WITH THE PROJECT HEALTH & SAFETY FILE FOR ANY IDENTIFIED POTENTIAL RISKS.
	Revision Details
	Purpose of Issue FOR INFORMATION
	Client
	A720 SHERIFFHALL ROUNDABOUT
	Drawing Title 1955 ORDNANCE SURVEY SHEET NT36
	Designed BM         Drawn BM         Checked AM         Approved ZM         Date 17/03/2017           AECOM Internal Project No. 60470009         Suitability -           Scale @ A3         Zone
	1:20,000 - This Document has been PREPARED PURSUANT TO AND SUBJECT TO THE TERMS OF AECOM'S APPOINTMENT BY ITS CLIENT AECOM ACCEPTS NO LIABILITY FOR ANY USE OF THIS DOCUMENT OTHER THAN BY ITS ORIGINAL CLIENT OR FOLLOWING AECOM'S EXPRESS AGREEMENT TO SUCH USE. AND ONLY FOR THE PURPOSES FOR WHICH IT WAS PREPARED AND PROVIDED. AECOM Infrastructure & Environment UK Limited
	AE-COM IIII asuccute & Environment On Limited Gagoy 62 713 Ret +44 (0)141 246 0300 www.acom.com
	FIGURE 4.12 0

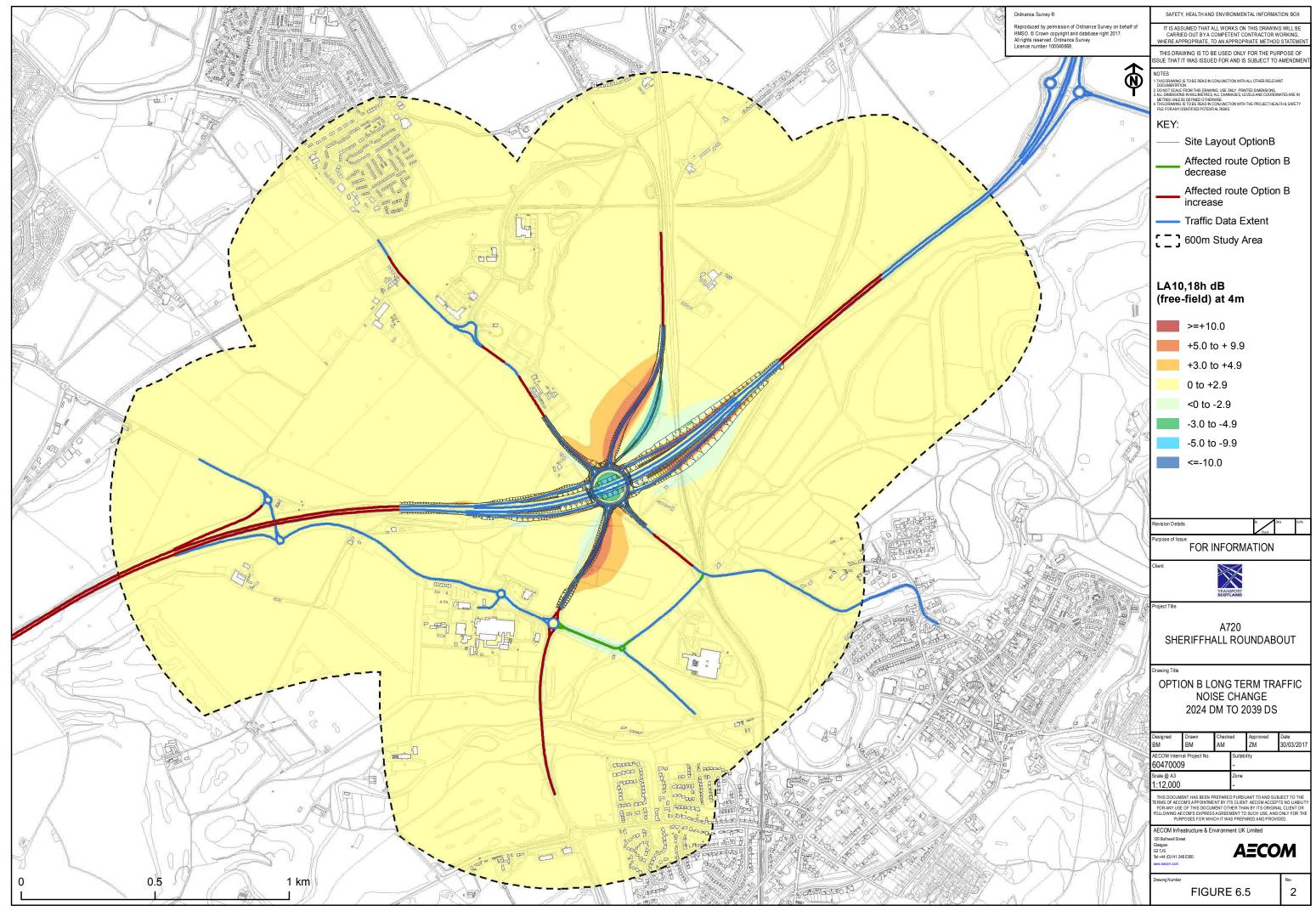




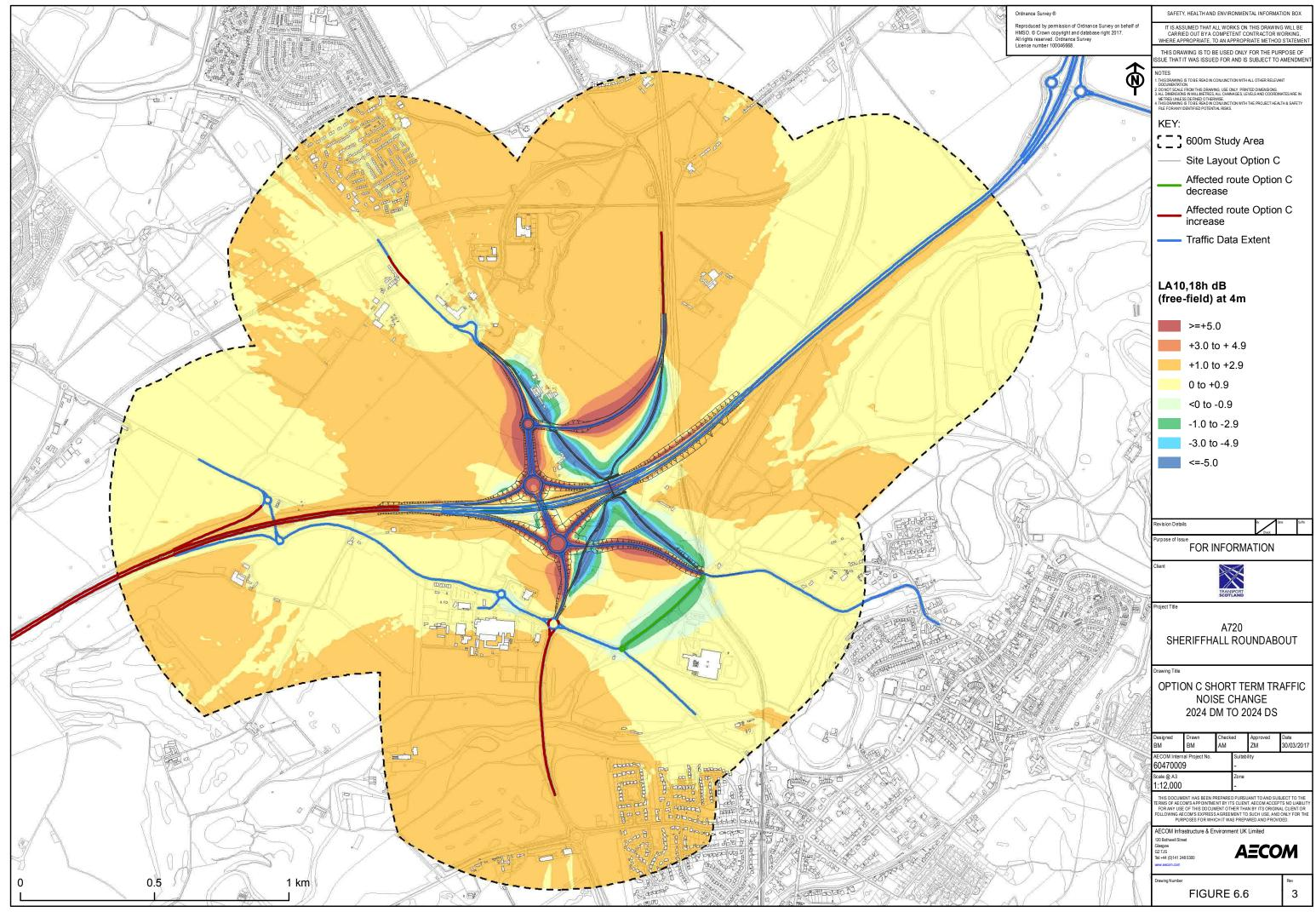




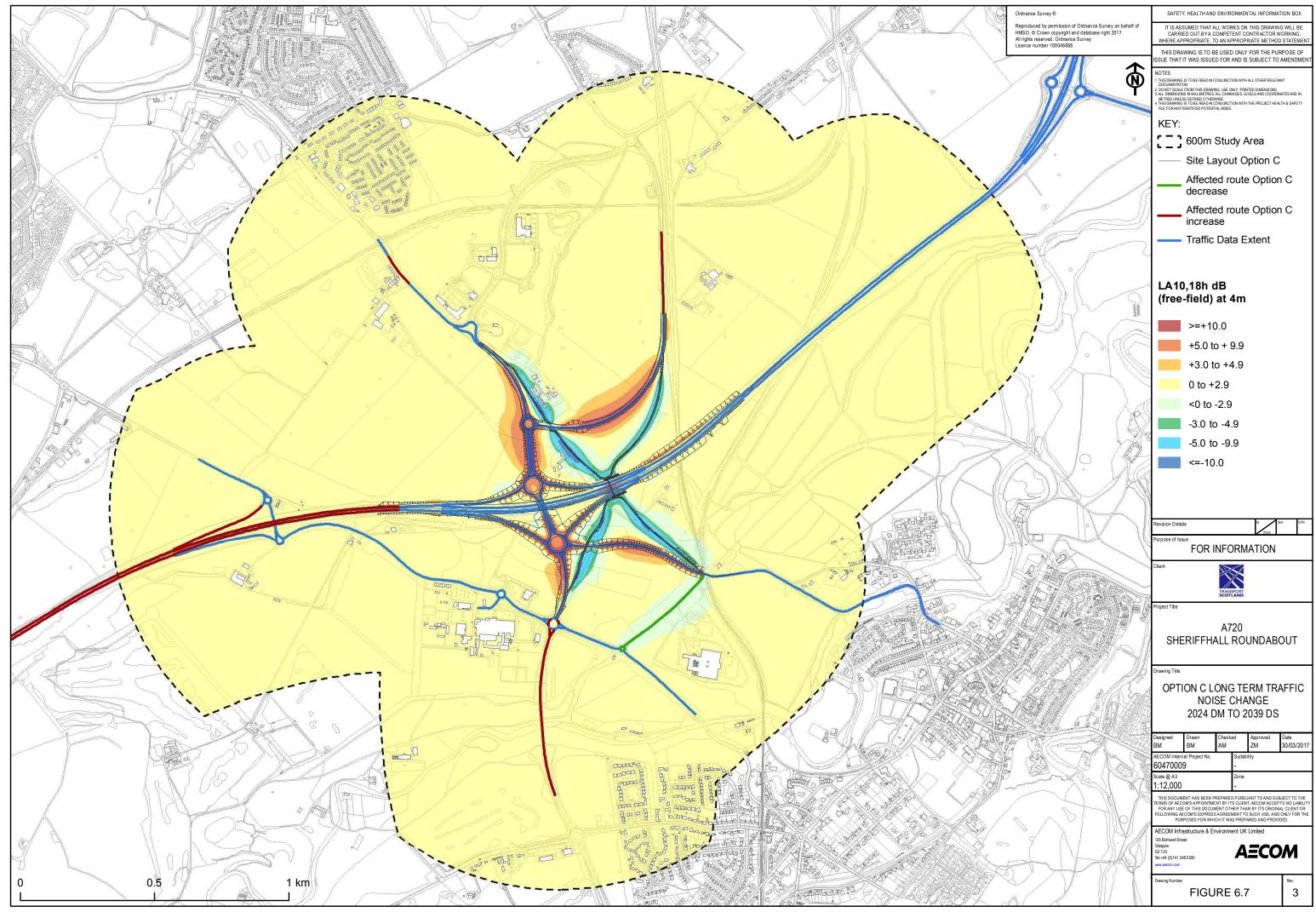




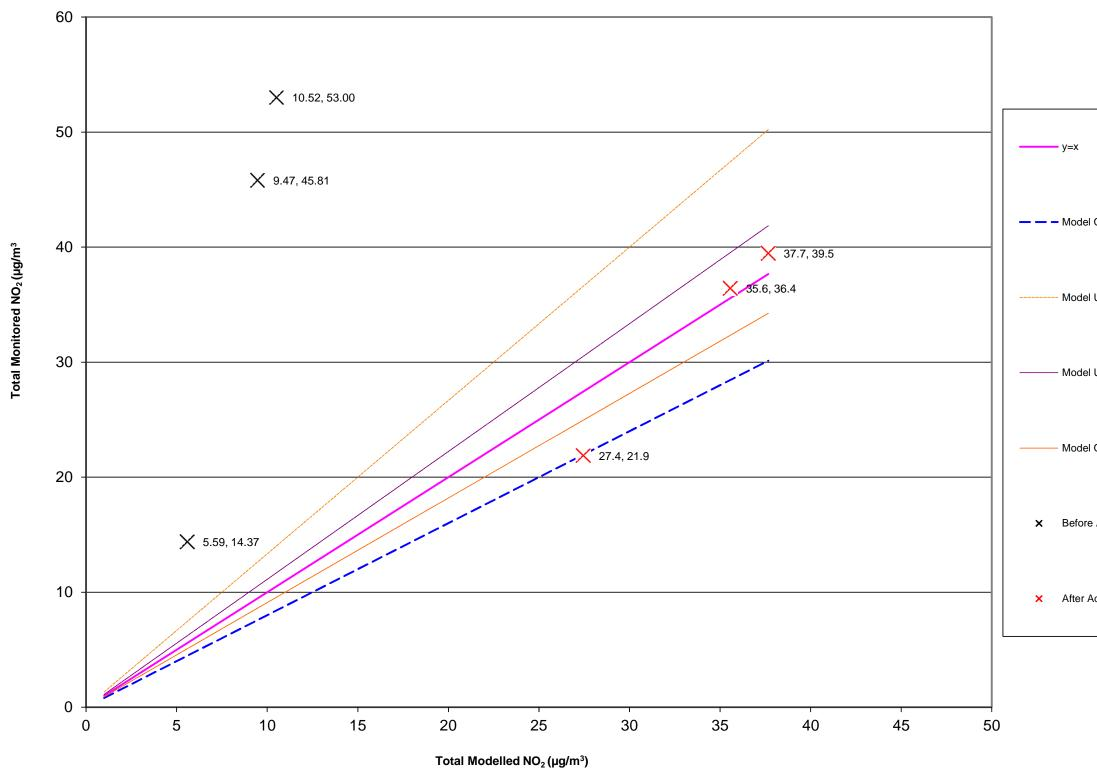
© Crown copyright and database right (2017). All rights reserved. Ordnance Survey License number 100046668



© Crown copyright and database right (2017). All rights reserved. Ordnance Survey License number 100046668

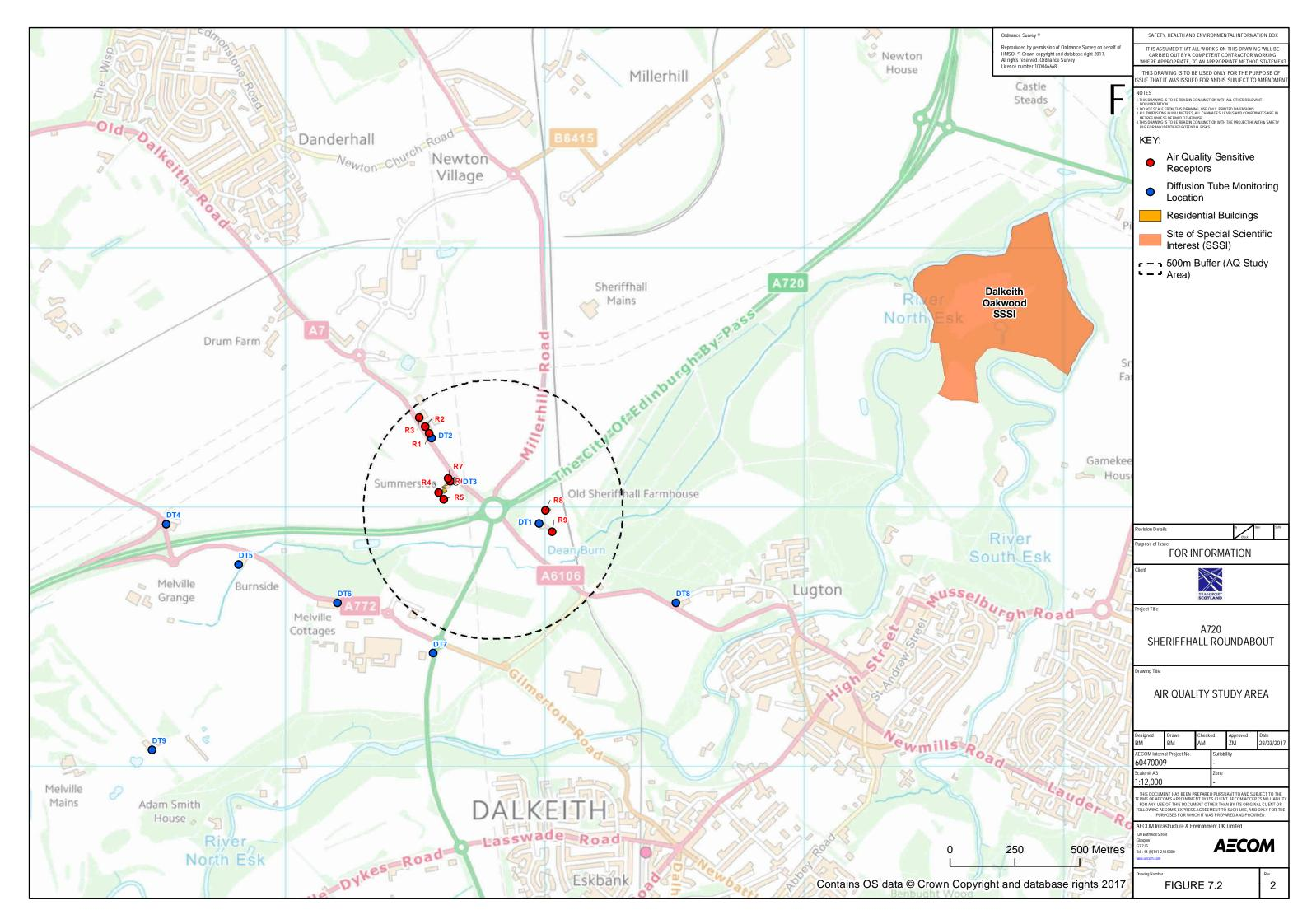


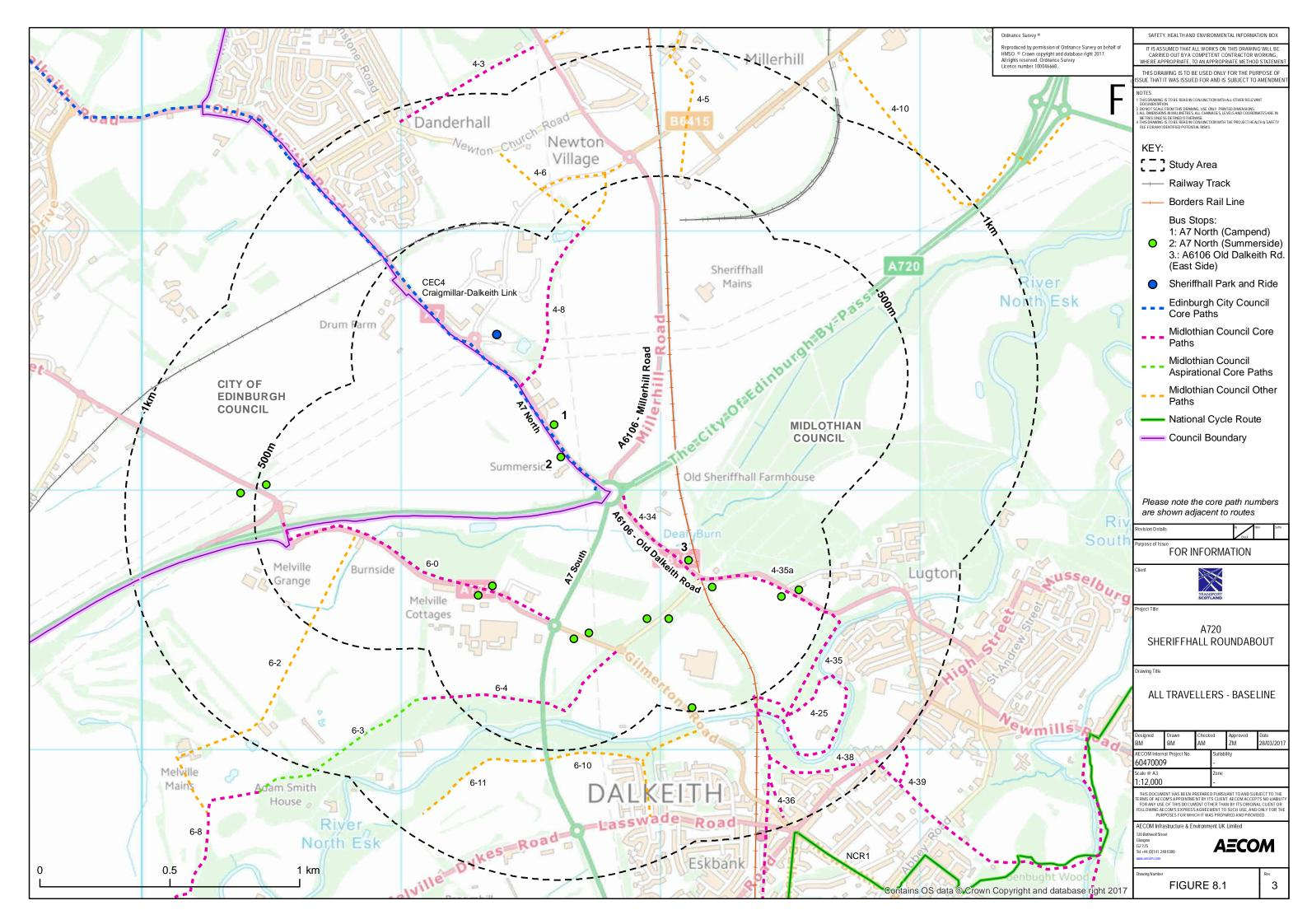
© Crown copyright and database right (2017). All rights reserved. Ordnance Survey License number 100046668

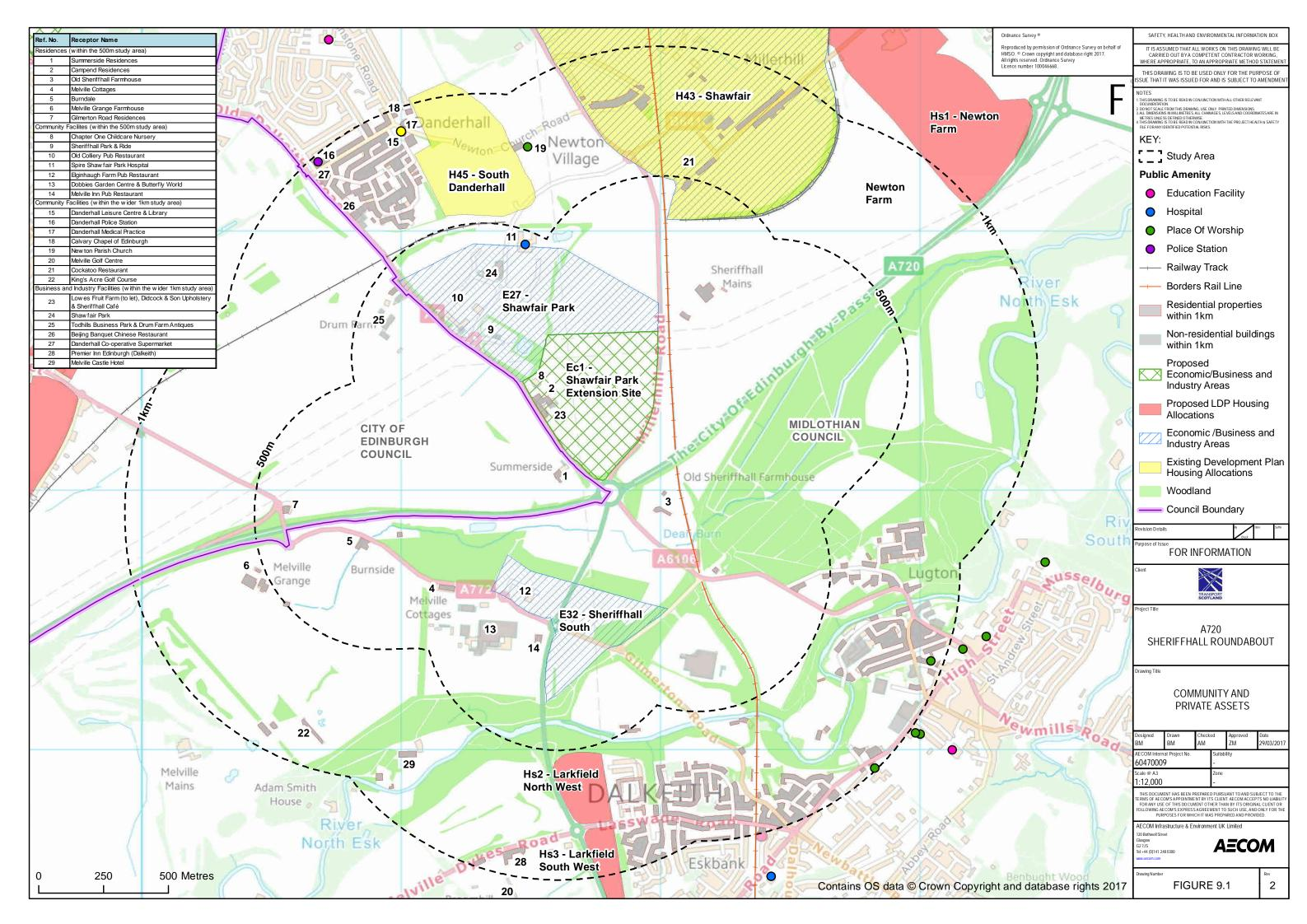


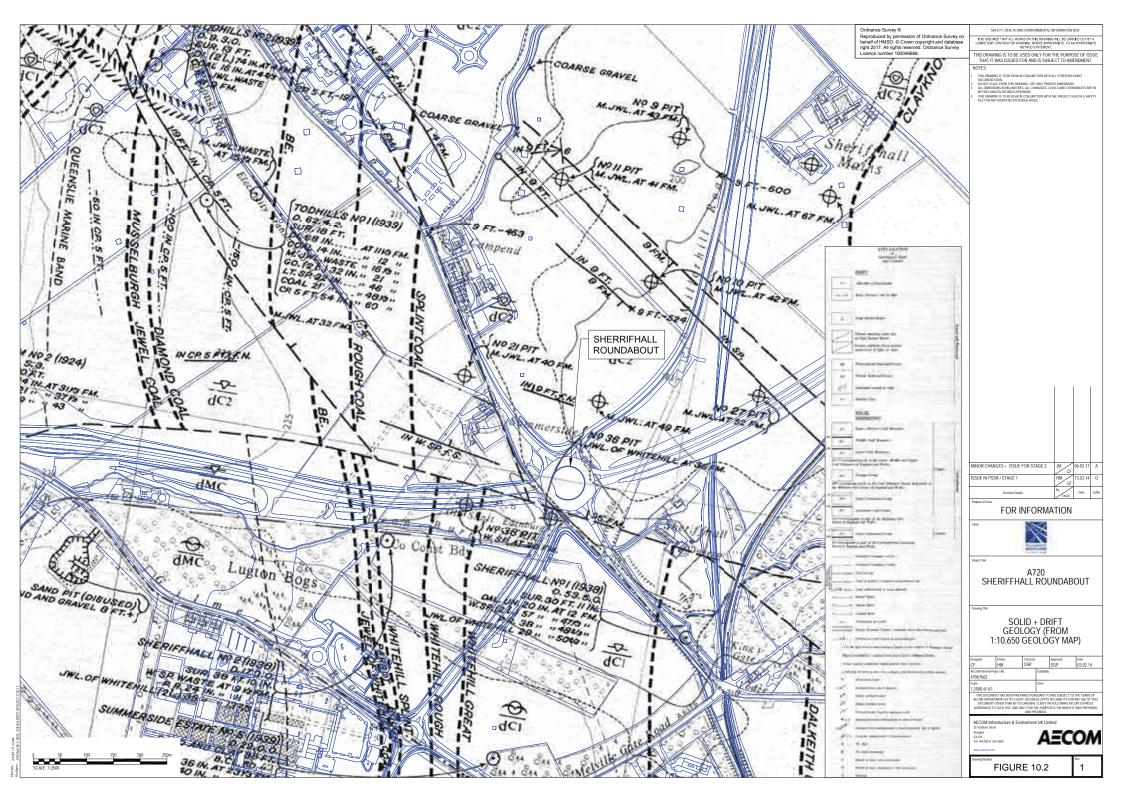
## Modelled NO<sub>2</sub> vs Monitored NO<sub>2</sub> Before and After Adjustment

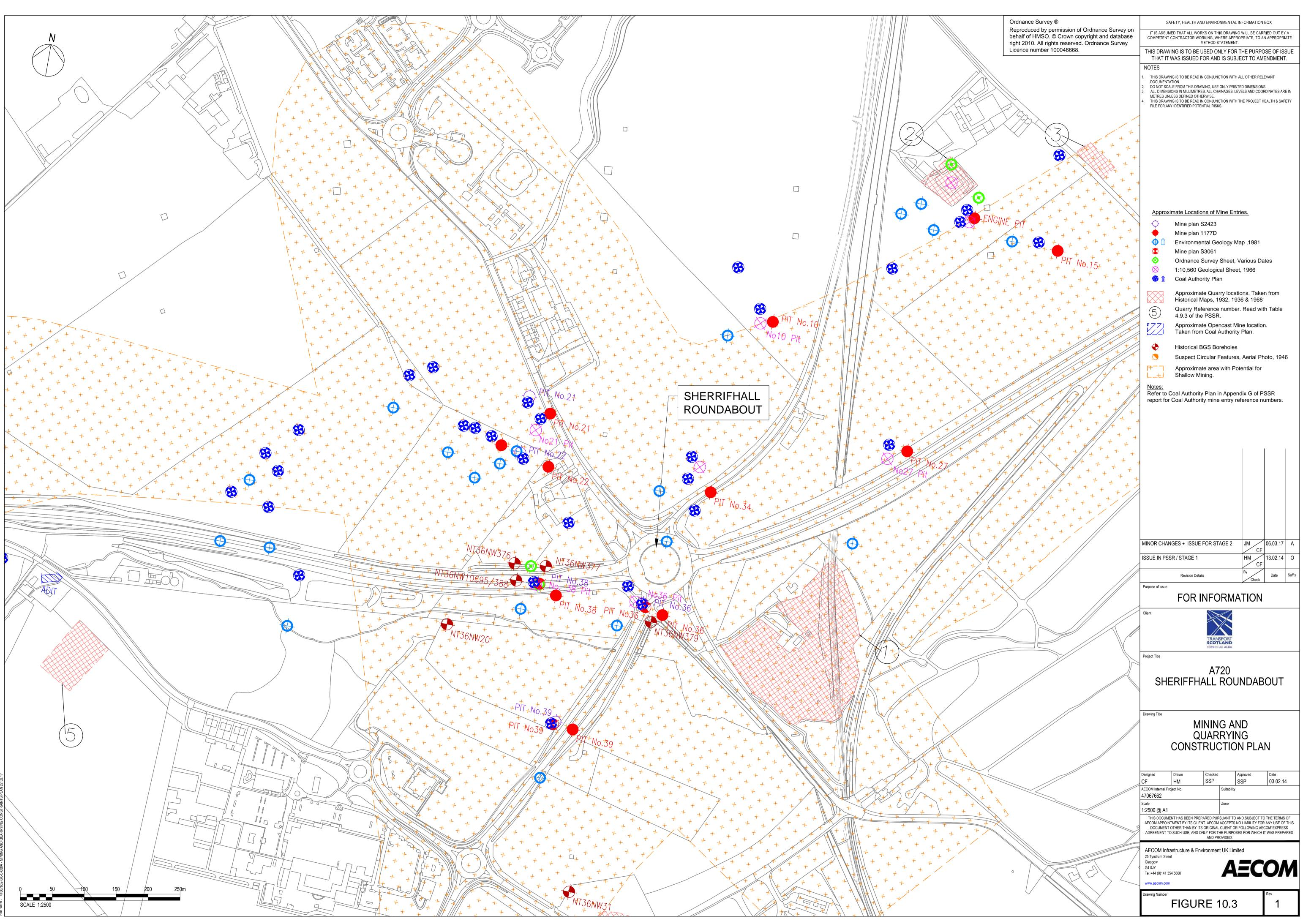
	SAFETY, HEALTH AND ENVIRONMENTAL INFORMATION BOX
	IT IS ASSUMED THAT ALL WORKS ON THIS DRAWING WILL BE CARRIED OUT BY A COMPETENT CONTRACTOR WORKING, WHERE APPROPRIATE, TO AN APPROPRIATE METHOD STATEMENT
	THIS DRAWING IS TO BE USED ONLY FOR THE PURPOSE OF ISSUE THAT IT WAS ISSUED FOR AND IS SUBJECT TO AMENDMENT
	NOTES 1. THIS DRAWING IS TO BE READ IN CONJUNCTION WITH ALL OTHER RELEWANT DOCUMENTATION: 2. DO NOT SCALE FROM THIS DRAWING, USE ONLY PRINTED DMENSIONS. 3. ALL DMENSIONS IN MILLINGTES, ALL CHARAGES, LEVENS AND COORDINATES ARE IN 4. THIS DRAWING IS TO BE READ IN CONJUNCTION WITH THE PROJECT HEALTH & SAFETY FILE FOR ANY IDENTIFIED POTENTIAL RS.KS.
el Overstimates by 25%	
el Understimates by 25%	
el Understimates by 10%	
el Overstimates by 10%	Revision Details
re Adjustment	Client RANGE THE Project Title
	A720 SHERIFFHALL ROUNDABOUT
Adjustment	Drawing Title MODELLED VERSUS MONITORED
	NO2 CONCENTRATIONS (UNADJUSTED AND ADJUSTED)
	Designed         Drawn         Checked         Approved         Date           BM         BM         AM         ZM         28/03/2017
	AECOM Internal Project No. Suitability 60470009 - Scale @ A3 Zone
	1:12,000 -
	THIS DOCUMENT HAS BEEN PREPARED PURSUANT TO AND SUBJECT TO THE TENIS OF ACCOMS APPOINTMENT BY ITS CLIENT ACCOM ACCEPTS NO LUBALITY FOR ANY USE OF THIS DOCUMENT OTHER THAN BY ITS ORIGINAL CLIENT OR FOLLOWING ACCOMS EXPRESS AS RECEIVENT TO SUCH USE, AN OOHLY FOR THE PURPOSES FOR WHICH IT WAS PREPARED AND PROVIDED.
	AECOM Infrastructure & Environment UK Limited 120 Bothwell Street Gasgow 62 JJS Ret-44 (D)141 248 0300 www.aecom.com
	Drawing Number FIGURE 7.1 Rev 0



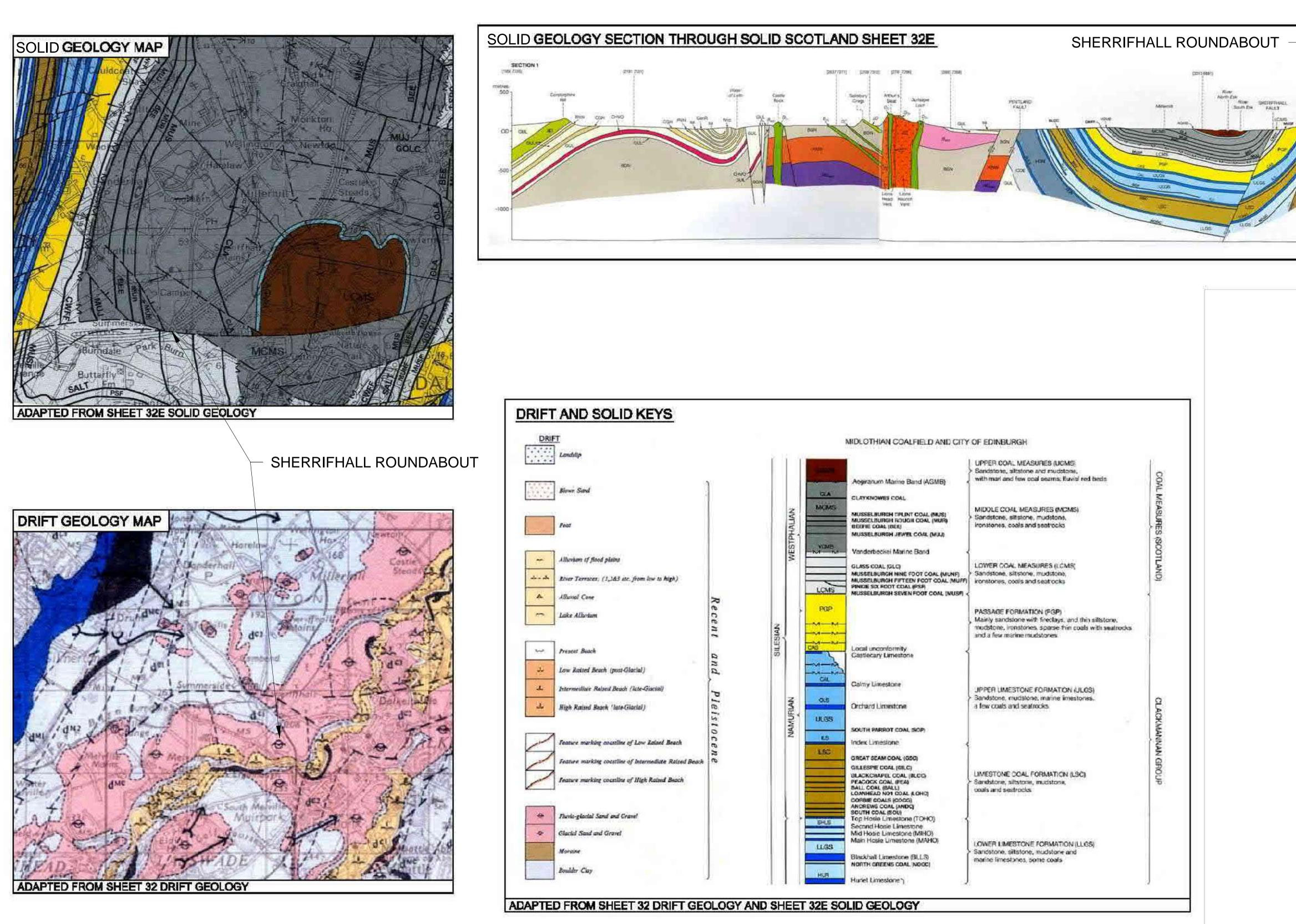






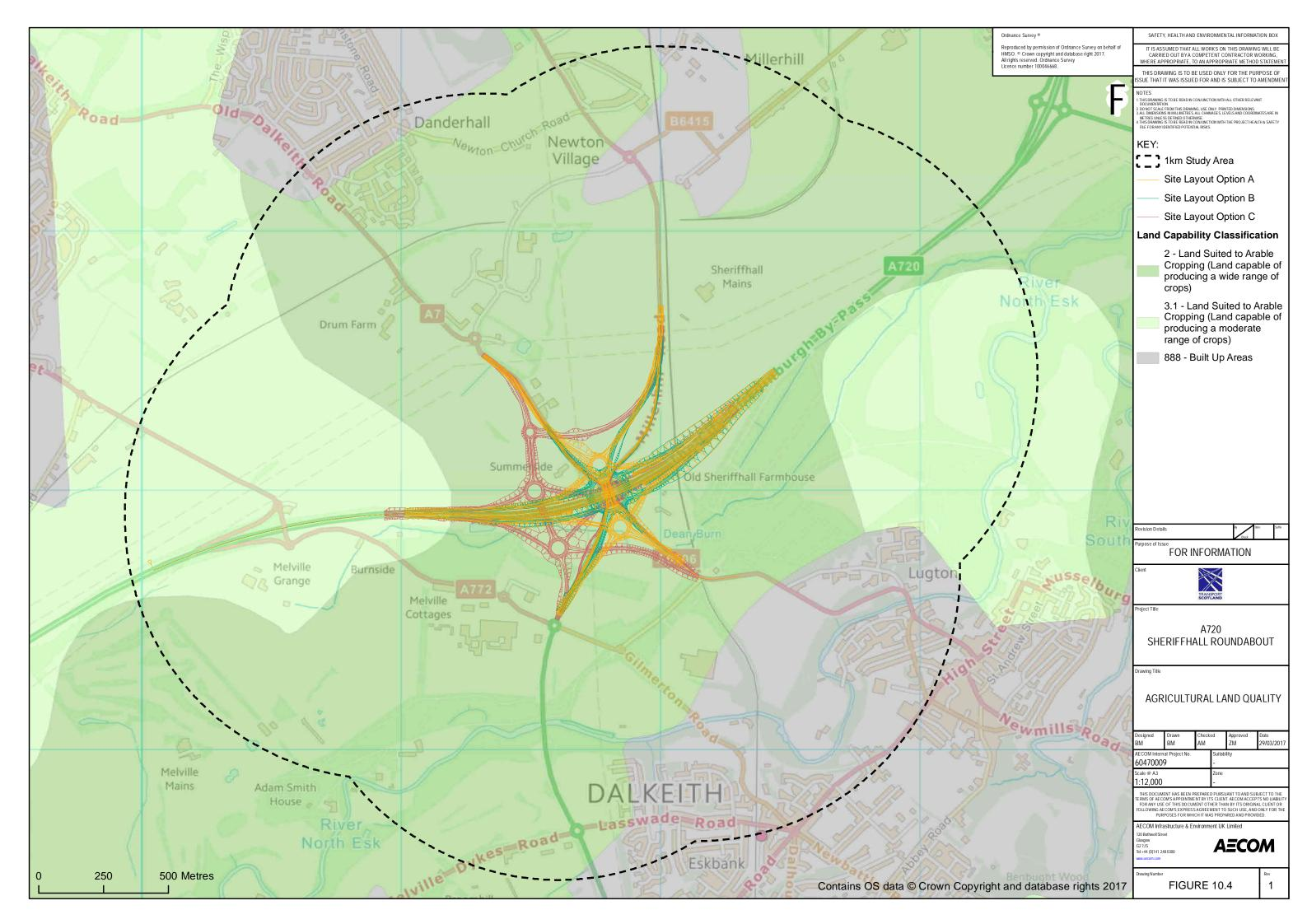


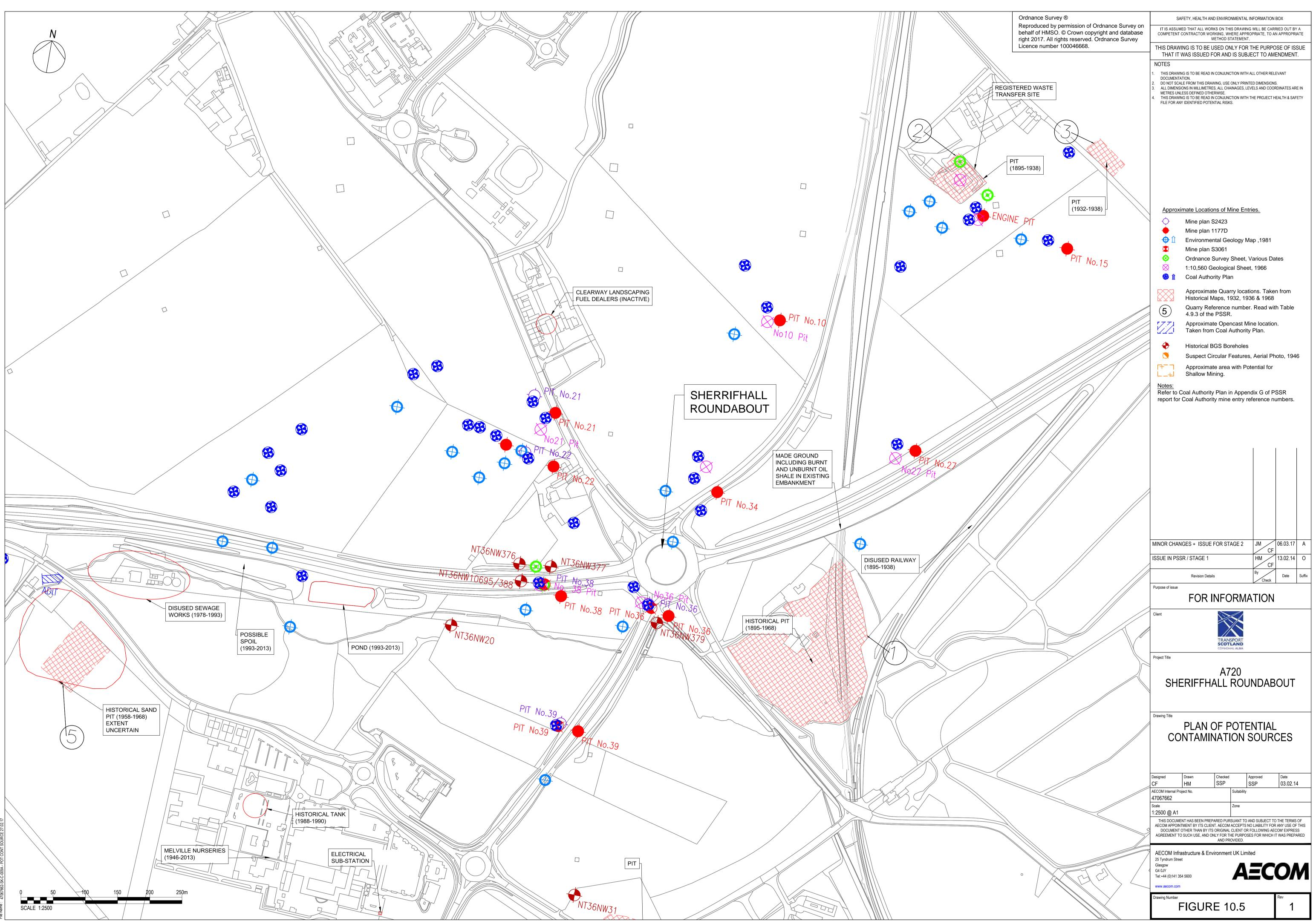
Plot Date : 3/3/2017 11:23 AM File Name : 47657650 5V 0000 MINING AND CUADOV





Ordnance Survey ® Reproduced by permission of Ordnance Survey on	SAFETY, HEALTH AND ENVIRONMENTAL INFORMATION BOX
behalf of HMSO. © Crown copyright and database right 2017. All rights reserved. Ordnance Survey	IT IS ASSUMED THAT ALL WORKS ON THIS DRAWING WILL BE CARRIED OUT BY A COMPETENT CONTRACTOR WORKING, WHERE APPROPRIATE, TO AN APPROPRIATE METHOD STATEMENT.
Licence number 100046668.	THIS DRAWING IS TO BE USED ONLY FOR THE PURPOSE OF ISSUE THAT IT WAS ISSUED FOR AND IS SUBJECT TO AMENDMENT.
COSSIATERALL FALST CONTRACTION CONTRACTIO	
	MINOR CHANGES + ISSUE FOR STAGE 2 JM OF
	FOR INFORMATION
	Client
	A720 SHERIFFHALL ROUNDABOUT
	Drawing Title SOLID + DRIFT GEOLOGY (FROM BGS SHEETS 32 AND 32E)
	Designed     Drawn     Checked     Approved     Date       CF     HM     SSP     SSP     03.02.14       AECOM Internal Project No.     Suitability     47067662       Scale     Zone
	NTS       Entropy         THIS DOCUMENT HAS BEEN PREPARED PURSUANT TO AND SUBJECT TO THE TERMS OF         AECOM APPOINTMENT BY ITS CLIENT. AECOM ACCEPTS NO LIABILITY FOR ANY USE OF THIS         DOCUMENT OTHER THAN BY ITS ORIGINAL CLIENT OR FOLLOWING AECOM' EXPRESS         AGREEMENT TO SUCH USE, AND ONLY FOR THE PURPOSES FOR WHICH IT WAS PREPARED         AND PROVIDED.
	AECOM Infrastructure & Environment UK Limited 25 Tyndrum Street Glasgow G4 0JY Tel:+44 (0)141 354 5600 www.aecom.com
	Drawing Number Rev FIGURE 10.1





ot Date: 3/3/2017 11:23 AM e Name: 17067663 SK C 000 0 DOT COU