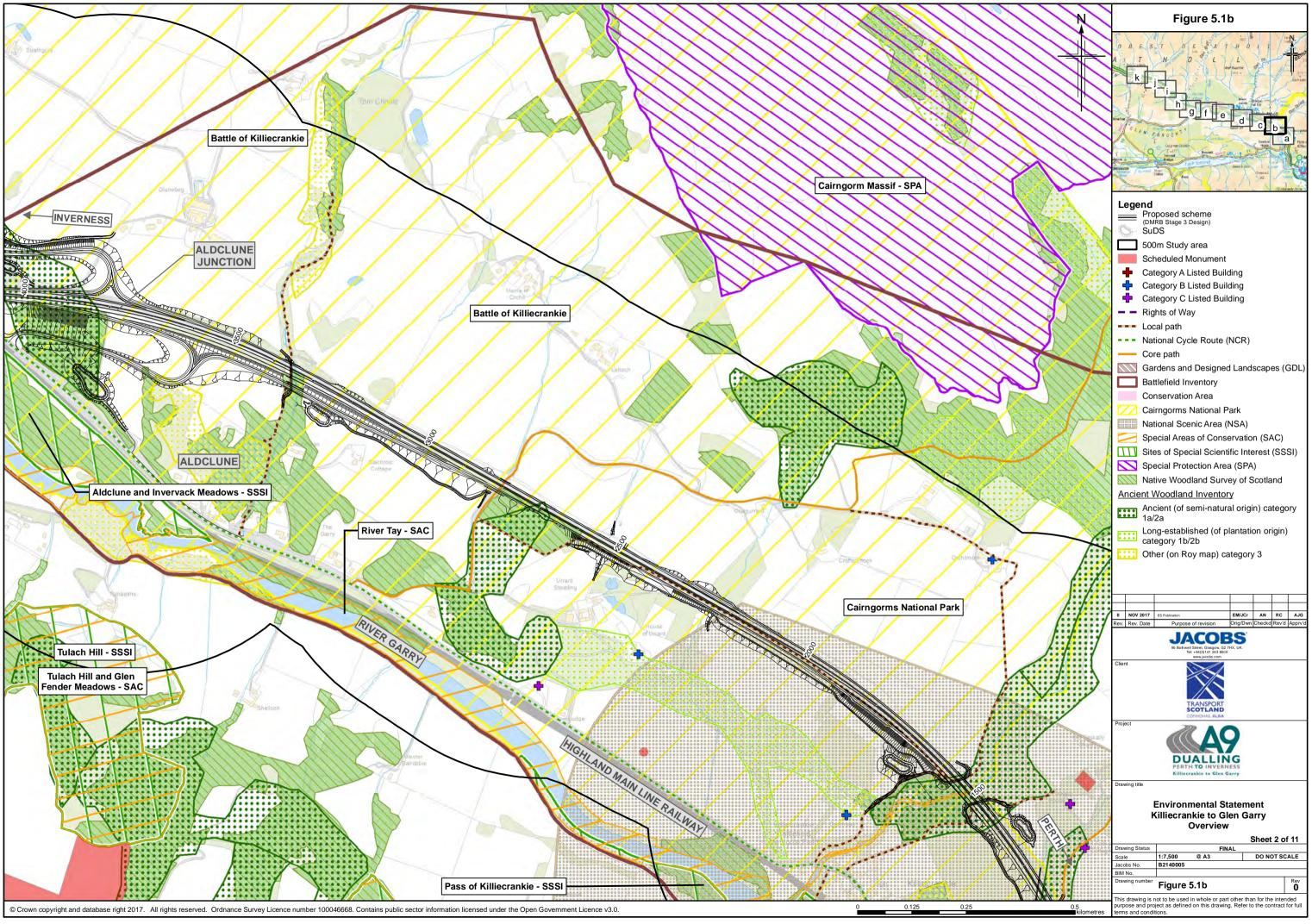
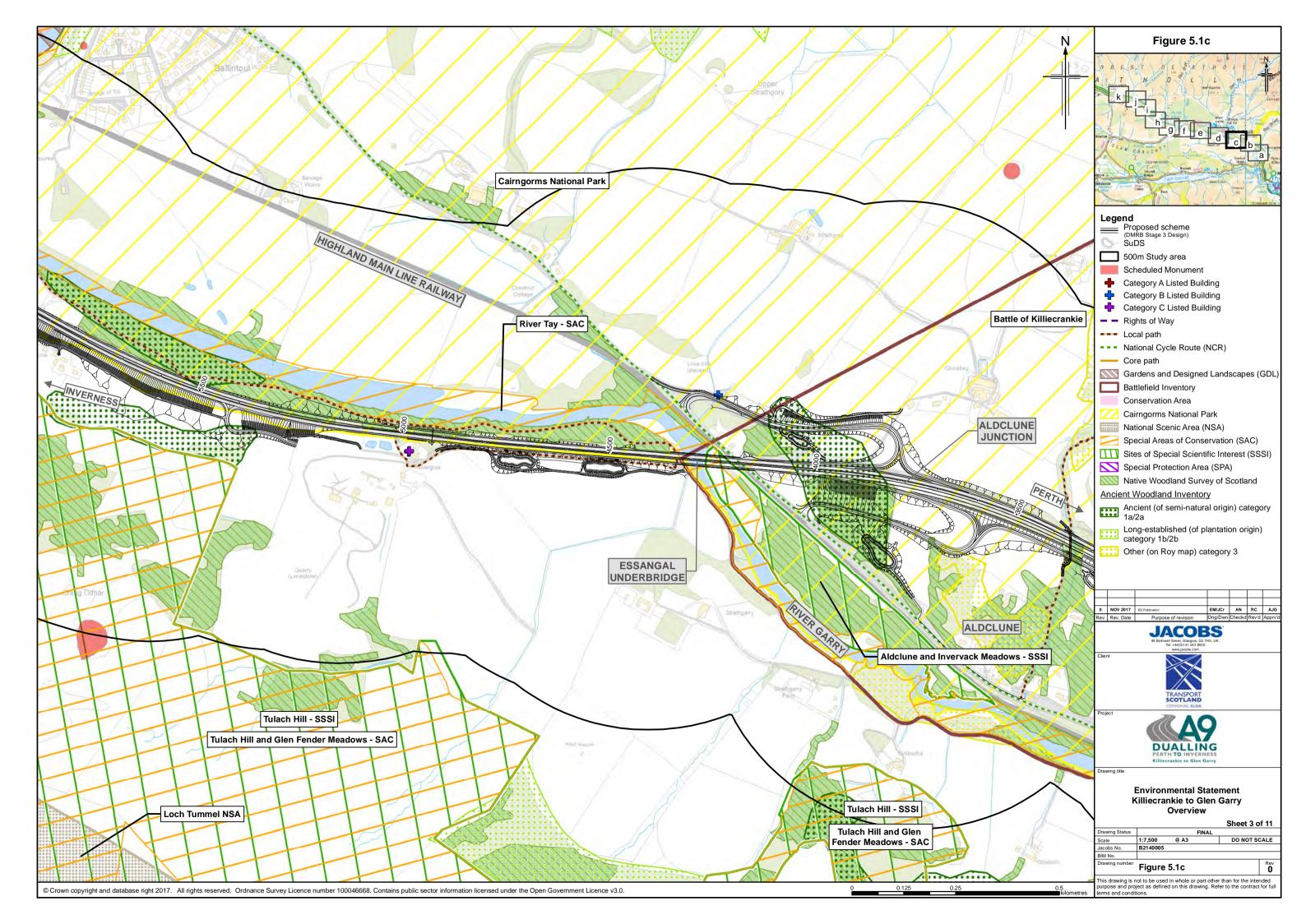
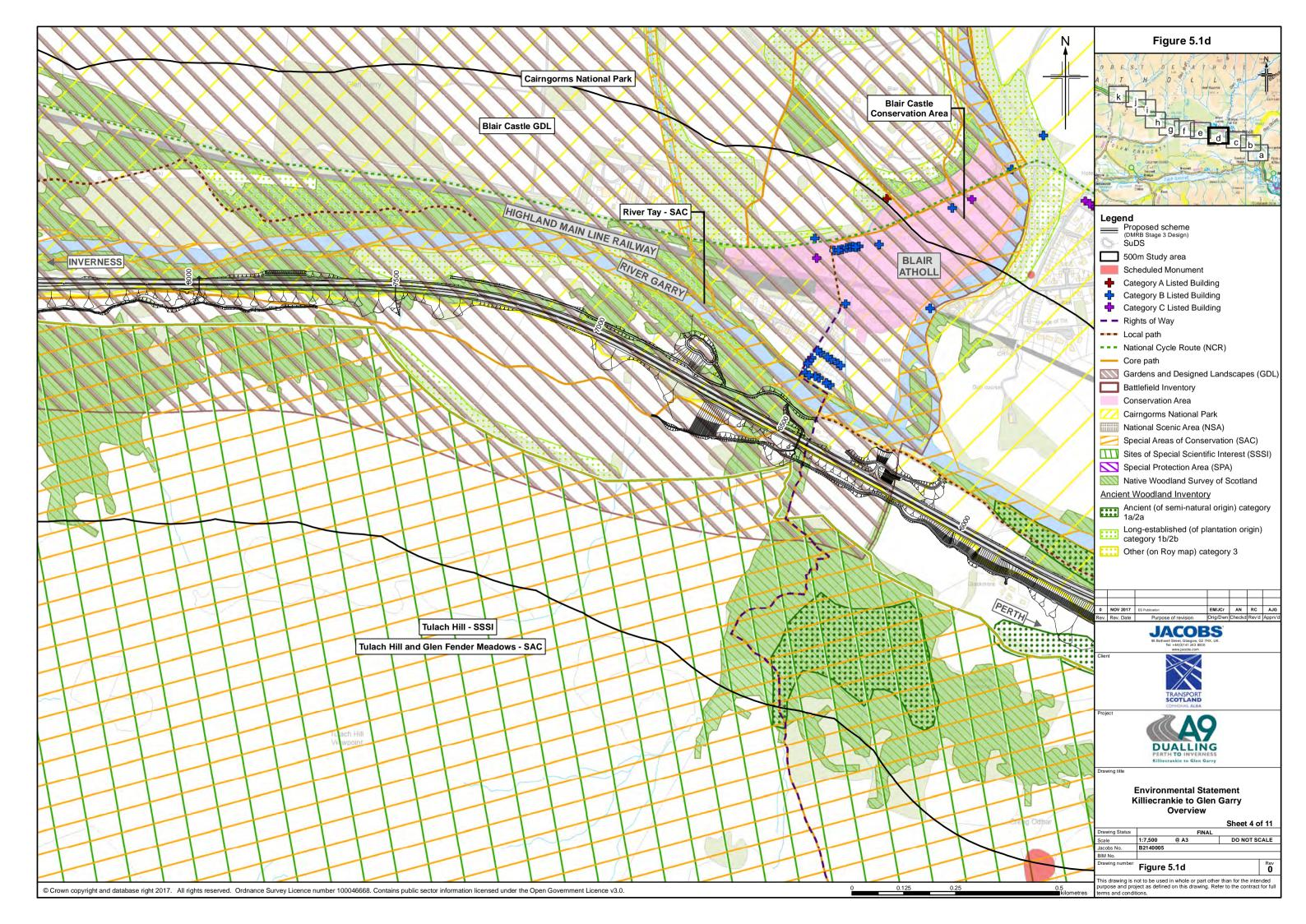
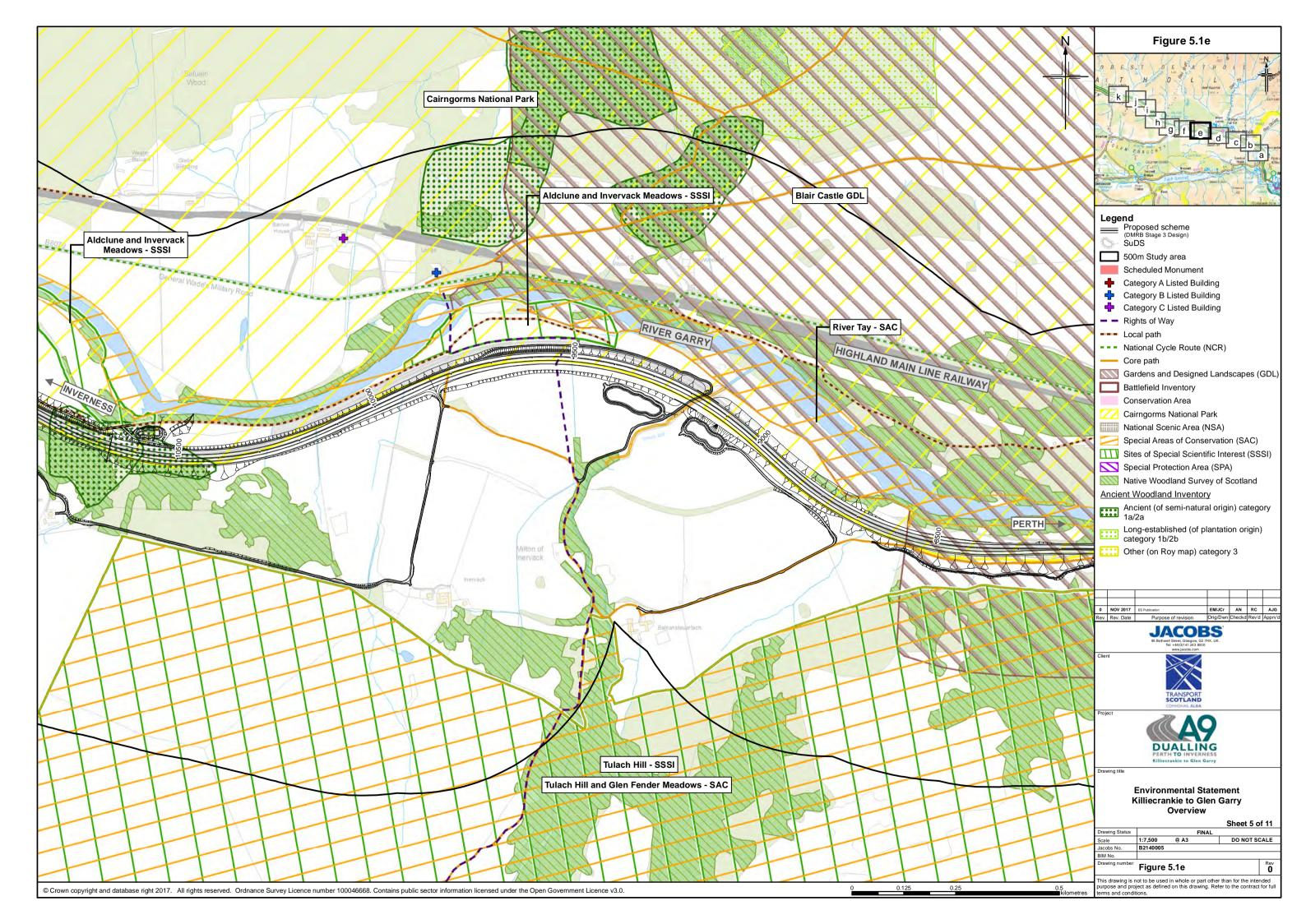


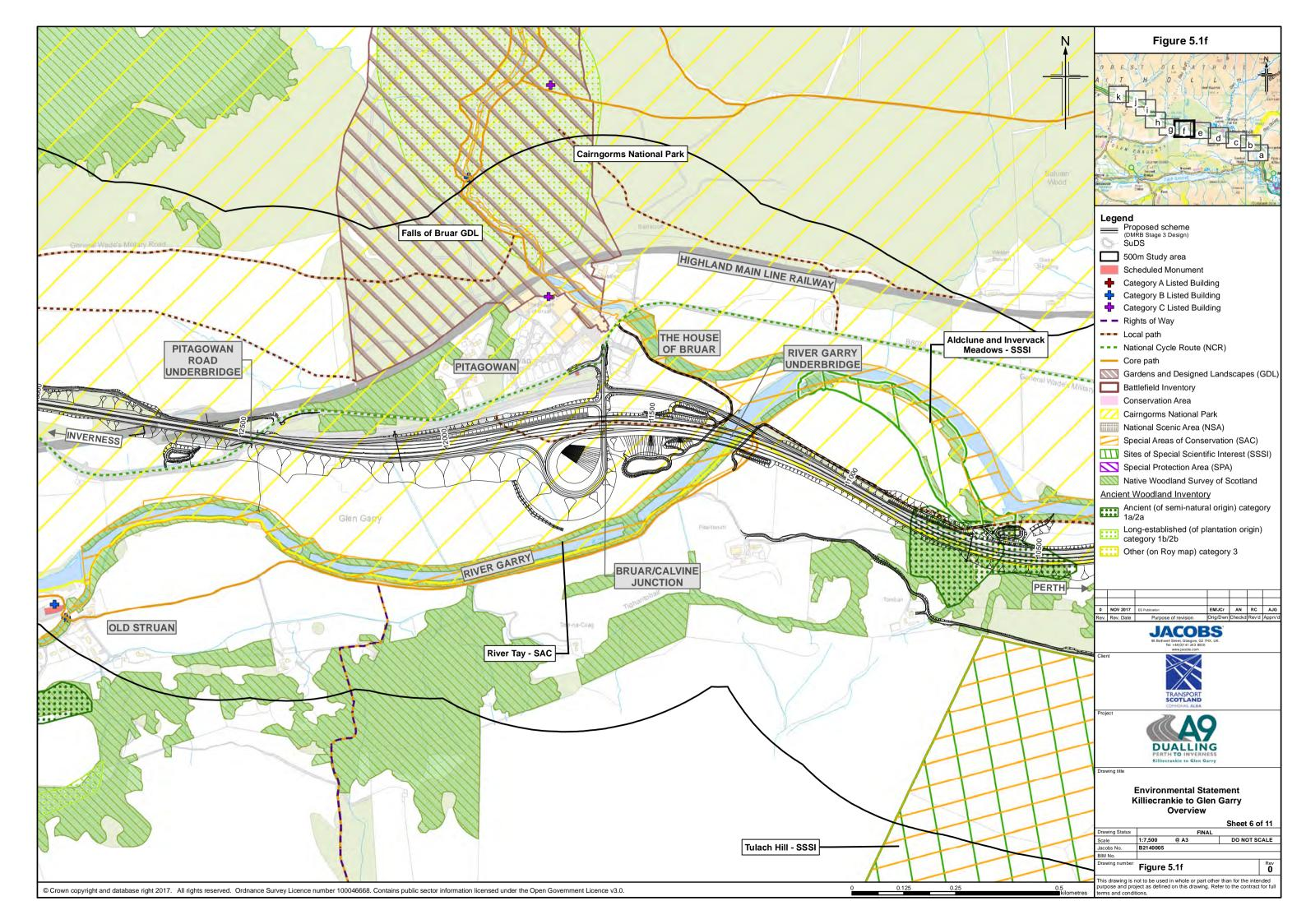
Ņ	Figure 5.1a					
	Legend         Proposed scheme (DMRB Stage 3 Design) SuDS         500m Study area         Scheduled Monument <ul> <li>Category A Listed Building</li> <li>Category B Listed Building</li> <li>Category C Local path</li> <li>Cocal path</li> <li>Cocal path</li> <li>Cocal path</li> <li>Core path</li> <li>Battlefield Inventory</li> <li>Conservation Area</li> <li>Special Areas of Conservation (SAC)</li> <li>Special Protection Area (SPA)</li> <li>Special Protection Area (SPA)</li> <li>Native Woodland Survey of Scotland</li> <li>Ancient (of semi-natural origin) category 1a/2a</li> <li>Long-established (of plantation origin) category 1a/2a</li> <li>Cother (on Roy map) category 3</li> </ul>					
111/						
orm Massif - SPA						
1111.	0         NOV 2017         ES Publication         EM/JCr         AN         RC         AJG           Rev.         Rev.         Date         Purpose of revision         Orig/Dwn         Checkd         Rev'd         Apprv/d					
	Client Client Client Client Client Client Consolved a Lea Project Consolved a Lea Project Consolved a Lea Project Consolved a Lea Drawing title Environmental Statement Killiecrankie to Glen Garry Overview Sheet 1 of 11					
11111	Drawing Status FINAL					
1111	Scale         1:7,500         @ A3         DO NOT SCALE           Jacobs No.         B2140005					
1111	BIM No. Drawing number Rev Rev					
/////	Figure 5.1a 0 This drawing is not to be used in whole or part other than for the intended					
0.5 kilometres	Inis drawing is not to be used in whole or part other than for the intended purpose and project as defined on this drawing. Refer to the contract for full terms and conditions.					
Kiometres						

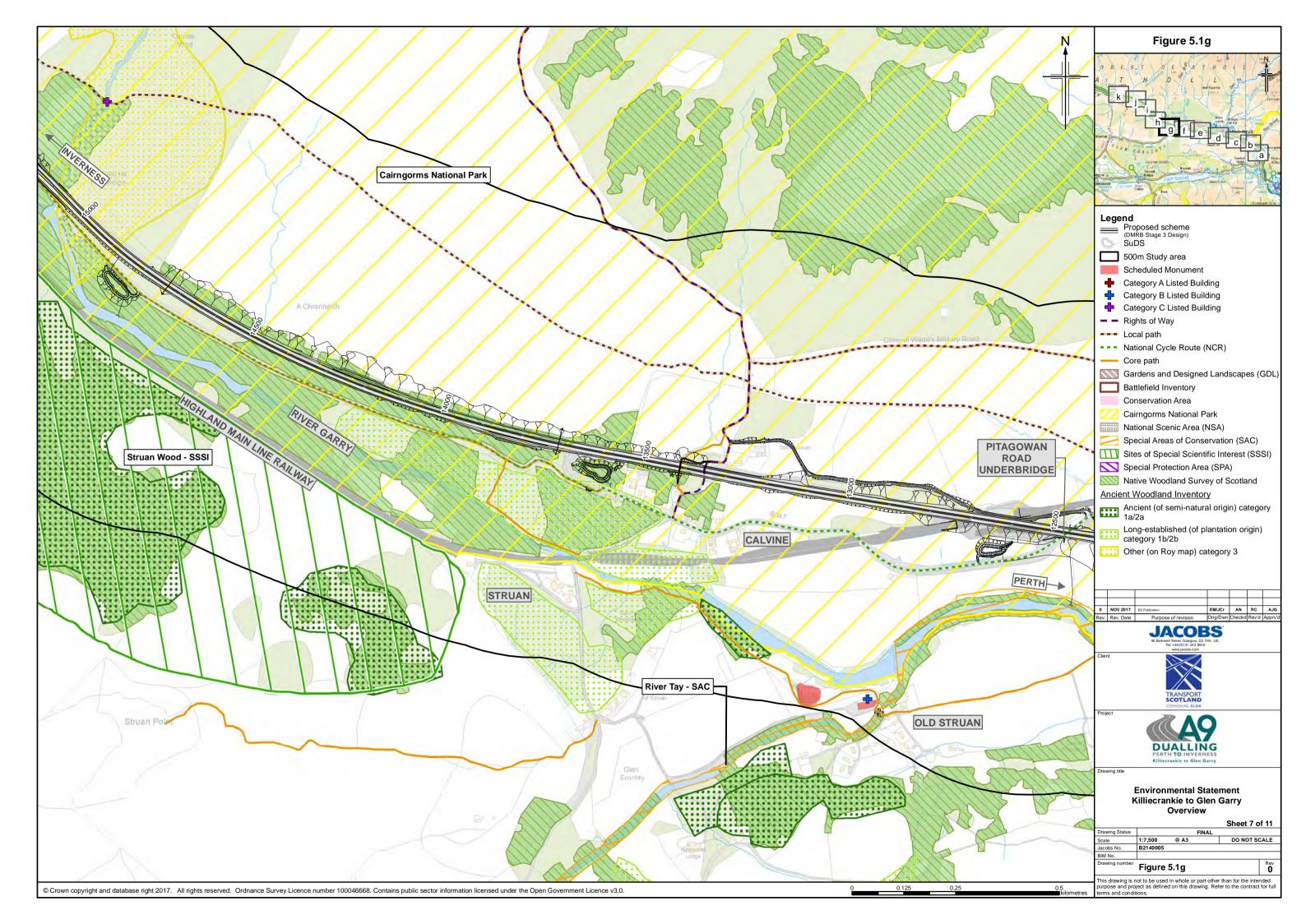


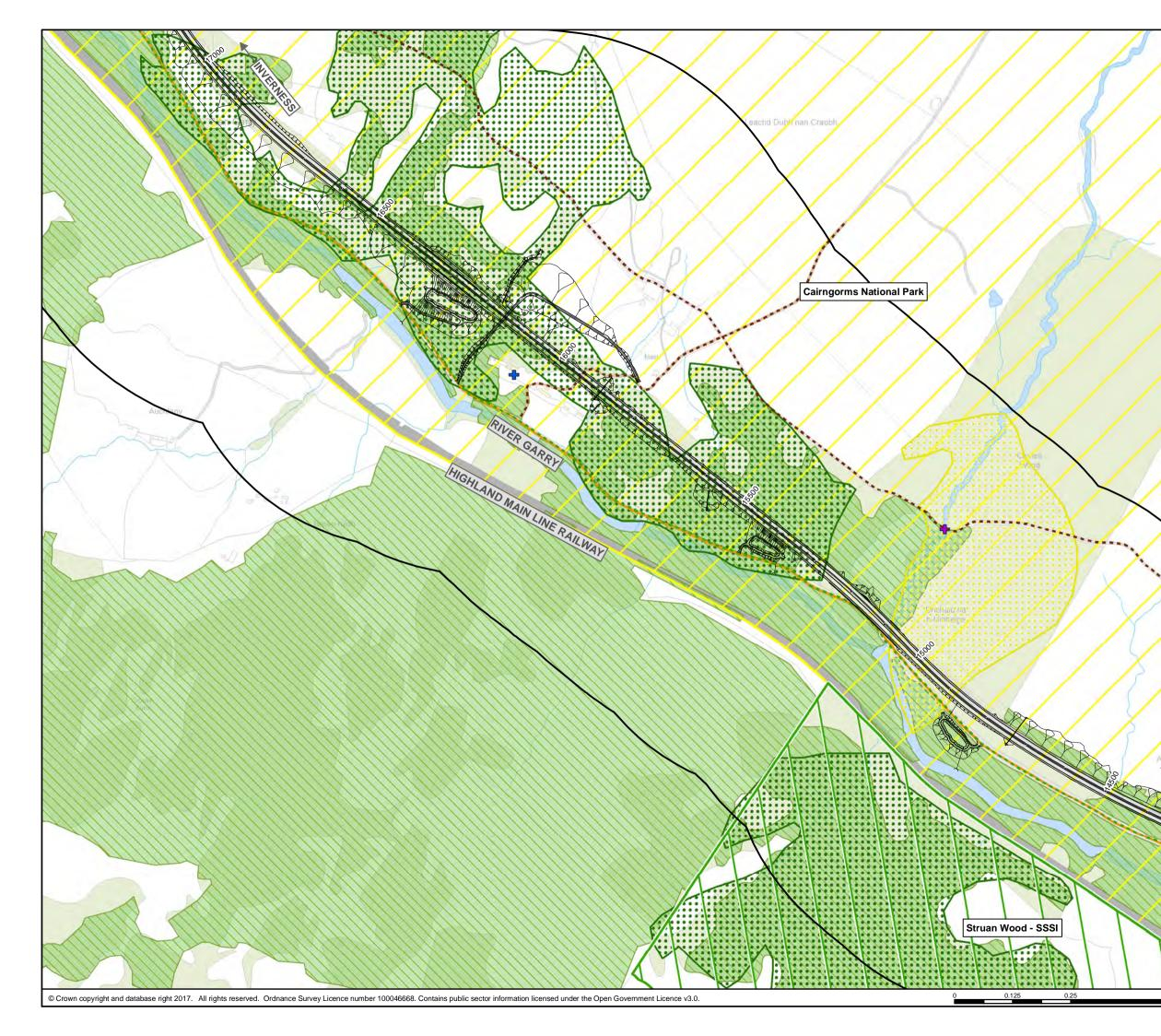


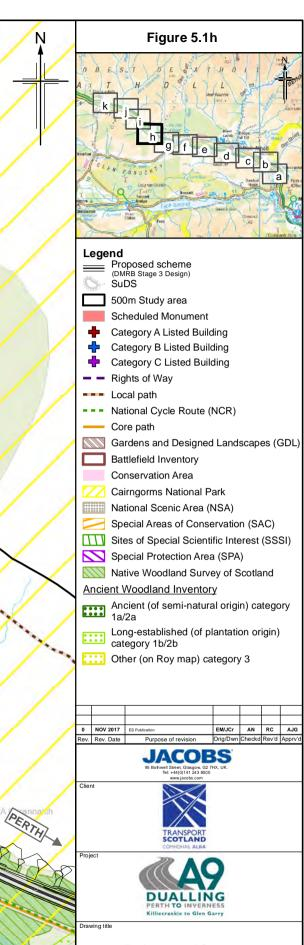








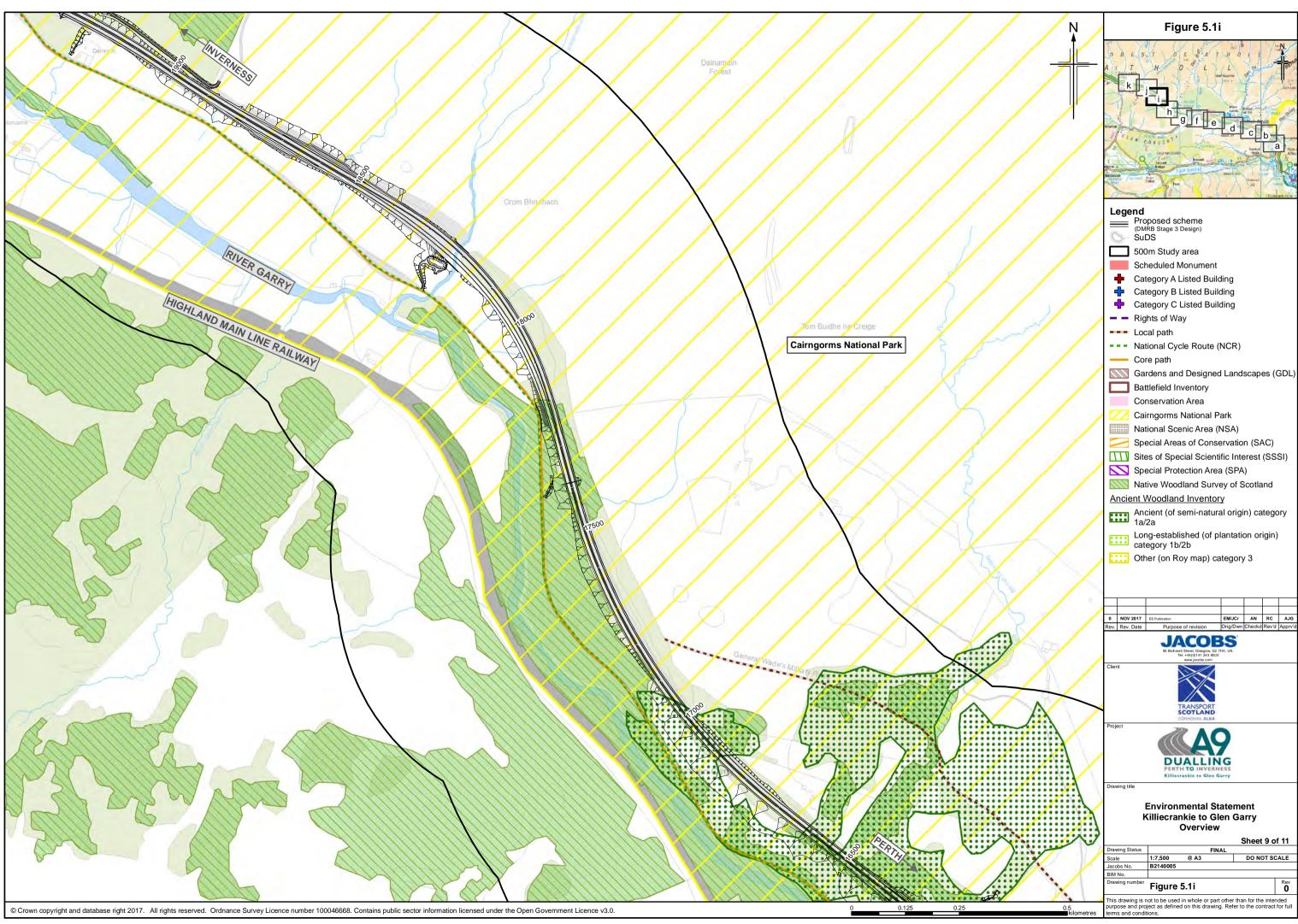


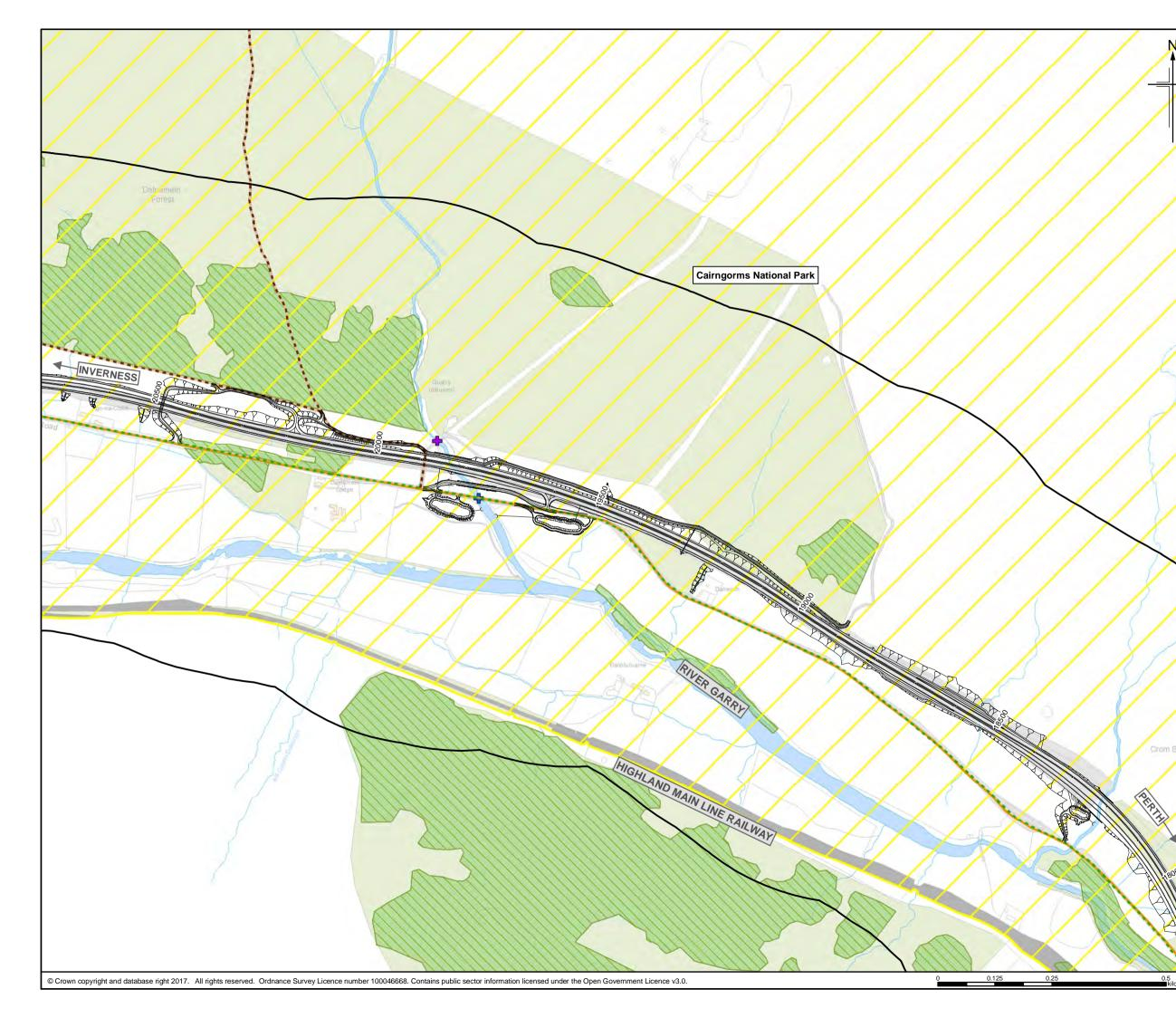


## Environmental Statement Killiecrankie to Glen Garry Overview

Sheet 8 of 11							
Drawing Status			FINAL				
Scale	1:7,500 @ A3 DO NOT SCALE				CALE		
Jacobs No.	B2140005						
BIM No.							
Drawing number Figure 5.1h							
This drawing is not to be used in whole or part other than for the intended purpose and project as defined on this drawing. Refer to the contract for full tarms and conditions.							

0.5 kilometres







N

- Long-established (of plantation origin) category 1b/2b
- Cther (on Roy map) category 3



