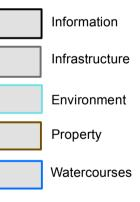


Reproduced by permission of Ordnance Survey on behalf of HMSO. © Crown copyright and database right 2018. All rights reserved. Ordnance Survey Licence number 100046668.

	Blair Atholl		
470 Tulach Hill	1689 Ben Vrackie Killiecrankie 841		
A	Bonskeid House Pass of Killiecrankie		
	Moulin A924		
Queen's View	Cammoch		
A	16# Fasterin Milton of Edradour T Dunfallandy Stone Croffinioan		
igon Loc Dari	Dunfallandy Milton of Dalcapon		
	Strathtay Ballechin Ballechin Tullieme		
Edradyr	Grandtully Ballinluig		
Legend - Design			
	Proposed Scheme		
	Cutting		
44	Embankment		
	Graded Slope		
\succ	Structure		
Leger	nd - Constraints		
\bigcirc	Existing Junction/Access		
	Existing Structure		
	Buildings		
	Roads and Tracks		
	Railway		
	Non-Motorised User Route (Pedestrian, Cyclist and Equestrian)		
÷	Listed Buildings		
	Scheduled Monument		
	Conservation Area		
	Site of Special Scientific Interest (SSSI)		
	Special Area of Conservation (SAC)		
• • • • • • • •	Ancient Woodland Inventory		
	River/Stream/Loch		
	SEPA 1 in 200 Year Fluvial Flood Zone		
	National Scenic Area		

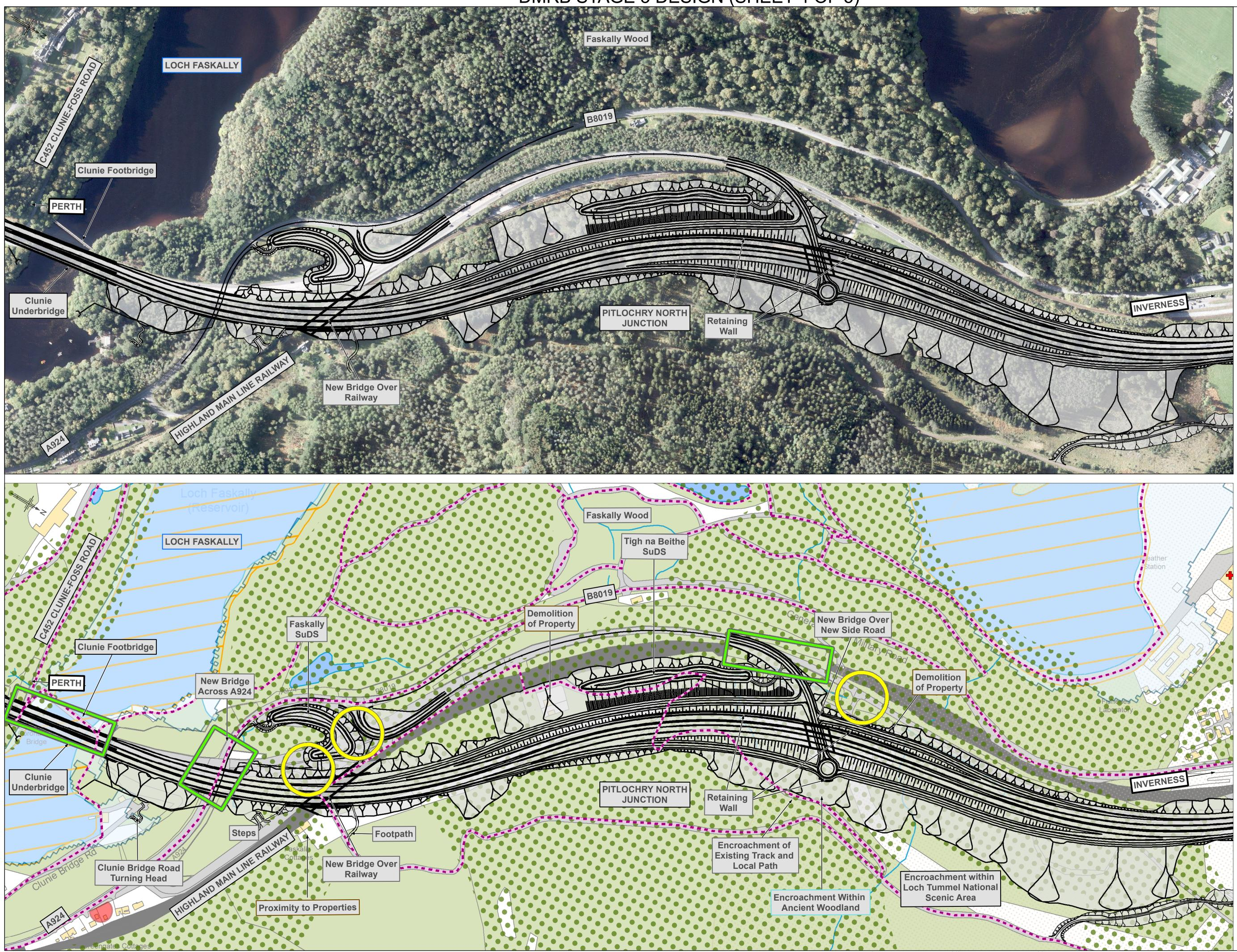
Legend - Annotations





lometre





Reproduced by permission of Ordnance Survey on behalf of HMSO. © Crown copyright and database right 2018. All rights reserved. Ordnance Survey Licence number 100046668.

DMRB STAGE 3 DESIGN (SHEET 4 OF 5)

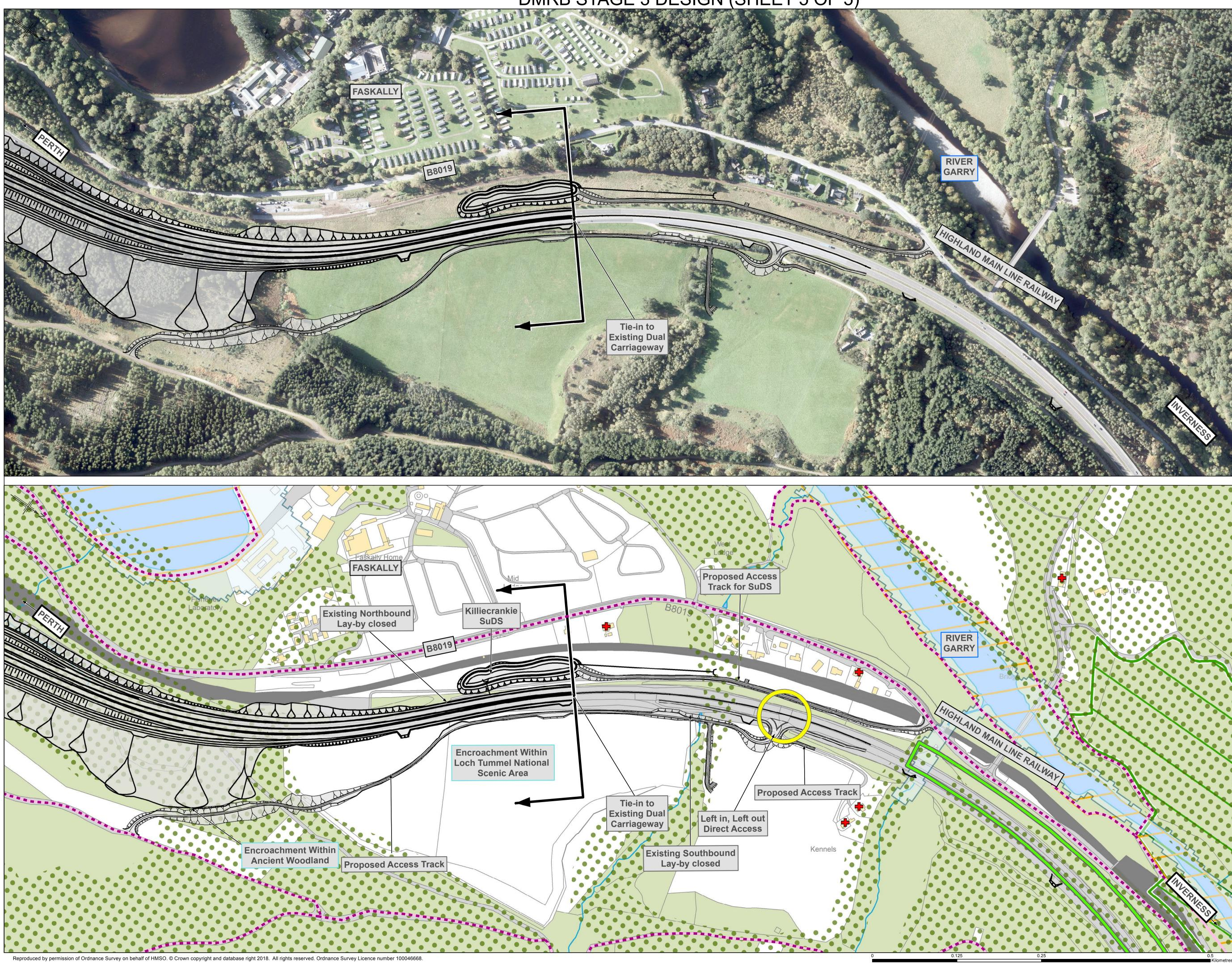
Churry 47C	Blair Atholl Addclune	
Tujach Hill	Idinate Ben Vrackie Killiecrankie S. 6 1	
~	Bonskeid Pass of Killiecrankie	
Queen's Vie	A924	
	Cammoch Hill Paskally Million of Edra dour	
	uch Dunfallandy Stone Croftinioan Dunfallandy	
- Jue	Strathay Ballechin Indiana	
Edira	dynate Grandtully Ballinkuig	
Legend -		
Proposed Scheme		
Cutting		
Embankment		
Graded Slope		
\succ	Structure	
Leger	nd - Constraints	
\bigcirc	Existing Junction/Access	
	Existing Structure	
	Buildings	
	Roads and Tracks	
	Railway	
	Non-Motorised User Route (Pedestrian, Cyclist and Equestrian)	
+	Listed Buildings	
	Scheduled Monument	
	Conservation Area	
	Site of Special Scientific Interest (SSSI)	
	Special Area of Conservation (SAC)	
	Ancient Woodland Inventory	
	River/Stream/Loch	
	SEPA 1 in 200 Year Fluvial Flood Zone	
	National Scenic Area	
Legend - Annotations		

Legend - Annotations

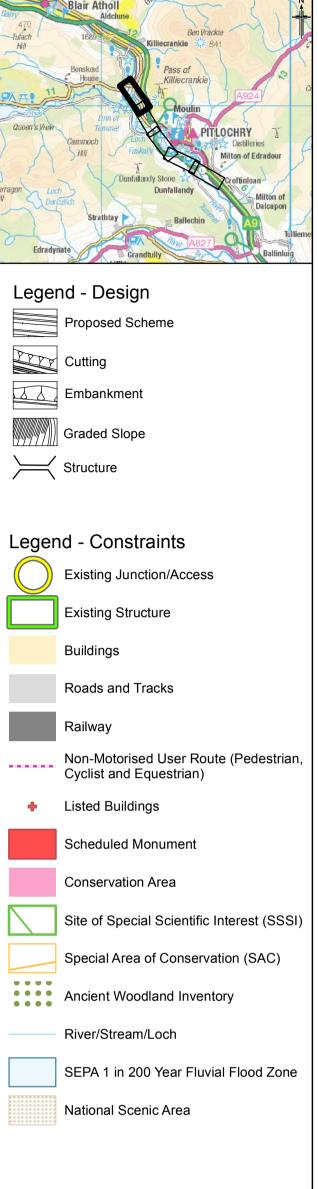
-	
	Information
	Infrastructure
	Environment
	Property
	Watercourses







DMRB STAGE 3 DESIGN (SHEET 5 OF 5)



Legend - Annotations

Information
Infrastructur
Environmen
Property
Watercourse



