

A9 Dualling: Pitlochry to Killiecrankie

Transport Scotland

Draft Orders Public Exhibition Summary Report

A9P04-JAC-XXX-A_ZZZZZZZZZ-RP-SE-0001 | P02

May 2018

TS/MTRIPS/SER/2013/03







A9 Dualling: Pitlochry to Killiecrankie

Project No: B2140004

Document Title: Draft Orders Public Exhibition Summary Report
Document No.: A9P04-JAC-XXX-A_ZZZZZ_ZZ-RP-SE-0001

Revision: P02

Date: 25/05/18

Client Name: Transport Scotland

Client No: TS/MTRIPS/SER/2013/03

Project Manager: Alan Gillies
Author: Gillian Nimmo

File Name: A9P04-JAC-XXX-A_ZZZZZ_ZZ-RP-SE-0001.docx

Jacobs

95 Bothwell Street Glasgow, Scotland G2 7HX United Kingdom T +44 (0)141 243 8000 F +44 (0)141 226 3109 www.jacobs.com

© Crown copyright 2018. You may re-use this information (excluding logos) free of charge in any format or medium, under the terms of the Open Government Licence. To view this licence, visit http://www.nationalarchives.gov.uk/doc/open-government-licence/ or e-mail: psi@nationalarchives.goi.gov.uk.

Where we have identified any third party copyright information you will need to obtain permission from the copyright holders concerned.

Limitation: This report has been prepared on behalf of, and for the exclusive use of Jacobs' Client, and is subject to, and issued in accordance with, the provisions of the contract between Jacobs and the Client. Jacobs accepts no liability or responsibility whatsoever for, or in respect of, any use of, or reliance upon, this report by any third party.

Document history and status

Revision	Date	Description	Checker	Reviewer	Approver
P01.2	14/03/18	Draft issued to TS	Ciaran Hood	John Quail	Kirsty Kelly
P02	25/05/18	FINAL	Ciaran Hood	John Quail	Kirsty Kelly



Contents

1.	Introduction	1
1.1	Scheme Development	1
1.2	Draft Orders Public Exhibition	1
2.	Preparation for Exhibition	3
2.1	Advertising	3
2.2	Exhibition Materials	3
2.3	Exhibition Boards	4
2.4	A9 Geographical Information System (GIS) and Visualisations	4
2.5	Draft Orders and Environmental Statement	5
2.6	Staffing	5
3.	Attendance and Feedback	6
3.1	Attendance	6
3.2	Feedback	6
4.	Summary	7

Appendix A. Exhibition Invitation Letter

Appendix B. Exhibition Advert and Poster

Appendix C. Exhibition Boards



1. Introduction

1.1 Scheme Development

- 1.1.1 The Cabinet Secretary for Infrastructure and Capital Investment launched the Scottish Governments' Infrastructure Investment Plan (IIP) on 6th December 2011, which provides an overview of the Scottish Government's plans for infrastructure investment over the future decades. Contained within the plan is a commitment to complete the dualling of the A9 Trunk Road between Perth and Inverness by 2025.
- 1.1.2 The A9 forms a strategic link between Central Scotland and the Scottish Highlands. The 177 kilometre (km) route between Perth and Inverness consists of seven single carriageway sections interspersed between eight existing dual carriageway sections. Approximately 129km of these single carriageway sections are proposed to be dualled in order to complete the overall dualling of the A9.
- 1.1.3 The overall A9 Dualling Programme has been divided into twelve discrete projects for design and development purposes. In August 2014 Jacobs U.K. Limited (Jacobs) was awarded the commission to progress five of these projects (titled the 'A9 Dualling Perth to Inverness Southern Section: Pass of Birnam to Glen Garry). This report relates to the project titled 'Pitlochry to Killiecrankie', which is approximately 6.4km in length.
- 1.1.4 The A9 Pitlochry to Killiecrankie project has recently completed the Design Manual for Roads and Bridges (DMRB) Stage 3 Assessment, which developed the design of the preferred option for the A9 Pitlochry to Killiecrankie project that was identified in the DMRB Stage 2 Assessment process and displayed at a Public Exhibition in November 2016.
- 1.1.5 Throughout the DMRB Stage 3 Assessment, public consultation has been undertaken to inform the further development, refinement and assessment of the preferred option. Public consultation has been achieved partly via a drop-in, in March 2017, alongside ongoing consultation meetings with land, property and business owners as well as other stakeholders. Throughout the Stage 3 design process they have also been given the opportunity to provide feedback on designs, to help inform the ongoing development and assessment of the dualling proposals.
- 1.1.6 On 15 December 2017, draft Road Orders, Compulsory Purchase Orders and the Environmental Statement were published for the Pitlochry to Killiecrankie project and issued to affected parties. This commenced an eight-week period whereby representations to the draft Orders, including objections, could be made until the closing date of 9 February 2018.

1.2 Draft Orders Public Exhibition

- 1.2.1 This report concerns the draft Orders Public Exhibition held during the statutory consultation period in Pitlochry Town Hall on the 17th and 18th January 2018 as listed in Table 1.1 below and mapped in Figure 1.1 overleaf. The purpose of the exhibition was to present the draft Orders and Environmental Statement for the Pitlochry to Killiecrankie project and information was provided on the background to the project and an explanation of the statutory processes that have been followed.
- 1.2.2 This report provides a summary of the Draft Orders Public Exhibition and any feedback received from the Public Exhibition. It does not discuss any representations to the draft Orders, including objections received.

Table 1.1: Location and Dates of Public Exhibition

Date	Time	Venue	
Wednesday 17 th January 2018	13:00 – 19:00	DW 1 T 11 II DU10 554	
Thursday 18 th January 2018	10:00 – 15:00	Pitlochry Town Hall, PH16 5EA	



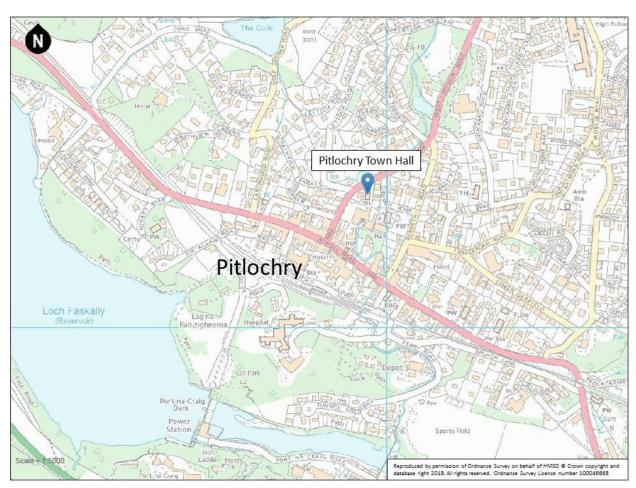


Figure 1.1: Exhibition Location



2. Preparation for Exhibition

2.1 Advertising

- 2.1.1 Prior to the Draft Orders Public Exhibition, letters were issued to landowners, property owners and occupiers within the Pitlochry to Killiecrankie indicative 200 metre wide corridor and to those with direct access to the A9 within the scheme inviting them to attend the public exhibition. In addition, letters were issued to community councils, key stakeholders and other organisations with an interest in the A9 Dualling to inform them of the exhibition. In total 463 letters were issued.
- 2.1.2 Letters were sent to 64 organisations along the A9 corridor from Ballinluig to Kingussie, including village halls, churches, post offices and local shops asking them to display a poster advertising the exhibition for Pitlochry to Killiecrankie as well as exhibitions for Glen Garry to Dalwhinnie and Dalwhinnie to Crubenmore projects which were also being held in January 2018.
- 2.1.3 To further publicise the exhibition, adverts appeared in local newspapers. Alongside the local newspapers, adverts also appeared in a local newsletter, Pitlochry Life, which is delivered to all local households and many local businesses.
- 2.1.4 An example of the exhibition invitation letter is provided as Appendix A of this report and a copy of the exhibition advertisement and poster is provided as Appendix B of this report.

2.2 Exhibition Materials

- 2.2.1 The Draft Orders Public Exhibition material presented included:
 - Exhibition Boards (13 no.);
 - Pitlochry to Killiecrankie Key Plan;
 - Pitlochry to Killiecrankie Strip Plans (5 no.);
 - Pitlochry to Killiecrankie Environmental Mitigation Drawings (7 no.);
 - The A9 Trunk Road (Pitlochry to Killiecrankie) (Trunking) Order 201[];
 - The A9 Trunk Road (Pitlochry to Killiecrankie) (Side Roads) Order 201[];
 - The A9 Trunk Road (Pitlochry to Killiecrankie) (Extinguishment of Public Rights of Way) Order 201[];
 - The A9 Trunk Road (Pitlochry to Killiecrankie) (Prohibition of Specified Turns) Order 201[];
 - The A9 Trunk Road (Pitlochry to Killiecrankie) Compulsory Purchase Order 201[];
 - Environmental Statement Non-Technical Summary;
 - Environmental Statement Volume 1 Main Report;
 - Environmental Statement Volume 2 Technical Appendices; and
 - Environmental Statement Volume 3 Figures.
- 2.2.2 All materials displayed are available to view on the Transport Scotland website at the following location:

https://www.transport.gov.scot/publication/public-exhibition-materials-january-2018-pitlochry-to-killiecrankie-a9-dualling/



2.3 Exhibition Boards

- 2.3.1 The Draft Orders Public Exhibition material was presented on thirteen exhibition boards as listed below. A copy of the exhibition boards is provided as Appendix C of this report.
 - Title
 - 2. Welcome
 - 3. Introduction
 - 4. Scheme objectives
 - 5. Need for the scheme
 - 6. The Pitlochry to Killiecrankie project
 - 7. Protection of the environment
 - 8. Environmental Impact Assessment (EIA)
 - 9. Environmental design and mitigation
 - 10. Environmental design and mitigation (continued)
 - 11. Construction
 - 12. Draft Orders and Environmental Statement
 - 13. What happens next?
- 2.3.2 The exhibition boards included in Appendix C are available to view on the Transport Scotland website at the following location:

https://www.transport.gov.scot/media/41403/exhibition-panels-jan-2018-pitlochry-to-killiecrankie-a9-dualling.pdf.

2.4 A9 Geographical Information System (GIS) and Visualisations

- 2.4.1 To complement the exhibition material and provide the facility to view graphics at a larger scale, an interactive GIS application 'Project Mapper' was presented on a touchscreen display. The GIS application contained digital maps of the proposed Stage 3 design, along with the physical and environmental constraints within the corridor. The system included features such as distance and area measurement tools, address search and item identification, all of which were useful in facilitating discussions around design and constraints at specific locations. Transport Scotland and Jacobs staff assisted visitors in moving around the maps and were on-hand to explain the information on display.
- 2.4.2 To assist in the communication of the proposed scheme, a 3D visualisation was created to display all Stage 3 design features including planting and landscaping proposals. This enabled the public to view the proposed design and gain a greater understanding of the scheme and how they could be affected. Feedback on the displays was positive.
- 2.4.3 The 3D visualisation of the scheme is available to view on the Transport Scotland website at the following location:

https://www.transport.gov.scot/media/public-exhibition-fly-through-visualisation-january-2018-pitlochry-to-killiecrankie-a9-dualling/



2.5 Draft Orders and Environmental Statement

- 2.5.1 Copies of the draft Orders and the Environmental Statement where available at the exhibition for attendees to view. CD copies of the Environmental Statement were available to take away upon request. Copies of these were also on display at Pitlochry Library and the offices of Transport Scotland from the 15th December 2017 to the 9th February 2018.
- 2.5.2 Each attendee was provided with a copy of the Environmental Statement Non-Technical Summary.
- 2.5.3 The draft Orders and Environmental Statement are available to view on the Transport Scotland Website at the following location:

https://www.transport.gov.scot/publication/draft-orders-and-environmental-statement-pitlochry-to-killiecrankie-a9-dualling/.

2.6 Staffing

2.6.1 The event was staffed by representatives of Transport Scotland and Jacobs.



3. Attendance and Feedback

3.1 Attendance

3.1.1 A total of 152 people attended over the two days, with 98 attendees on Wednesday 17th January 2018 and 54 on Thursday 18th January 2018. The majority of attendees were local residents, as can be seen in Figure 3.1 below. Attendees from outside the local community were either visitors, tourists or people who travel along the A9 regularly.

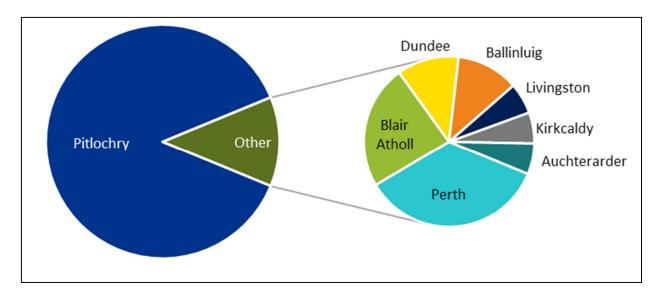


Figure 3.1: Area of Residence of Exhibition Attendees

3.2 Feedback

- 3.2.1 As the draft Road Orders, Compulsory Purchase Orders and Environmental Statement for the scheme had been published on the 15th December 2017, there was no formal feedback form provided to exhibition attendees. Attendees were invited to make representations to the draft Orders, including objections, in writing to Transport Scotland via either the postal address or email address displayed at the exhibition. The addresses were also included within the Non-Technical Summary of the Environmental Statement handed out to attendees. The deadline for representations and objections was stated as 9th February 2018.
- 3.2.2 Comments from attendees during the exhibition varied from general questions about the scheme design and road design to specific queries and issues regarding land take and Compulsory Purchase Orders. A small number of attendees enquired about the objection process, the potential route to a Public Local Inquiry and the likely timescales for the A9 Dualling Programme.



4. Summary

- 4.1.1 The A9 Dualling: Pitlochry to Killiecrankie public exhibition held on the 17th and 18th January 2018 presented and allowed the public to discuss the draft Orders and Environmental Statement for the Pitlochry to Killiecrankie project and information was provided on the background to the project and an explanation of the statutory processes that have been followed.
- 4.1.2 In total 152 people attended the exhibition over the two days.
- 4.1.3 The exhibition was advertised on the Transport Scotland website and by direct invitation to stakeholders, landowners, residents and interested parties. The event was also promoted using posters displayed in local businesses, post offices and community facilities as well as advertisements in the local press.
- 4.1.4 The exhibition was held at Pitlochry Town Hall over two days, which allowed people to visit more than once to discuss the scheme and their concerns.
- 4.1.5 The exhibition boards were well received, containing a proportional amount of text and visual representation. The 3D visualisations were the most popular medium at the exhibition. The visualisations allowed the public to view the proposed design in relation to the surrounding landscape from different heights and positions and this greatly enhanced their understanding of the design. The copies of the Environmental Statement Non-Technical Summary were also well received by attendees.



Appendix A. Exhibition Invitation Letter

Design Team 3 **Major Transport Infrastructure Projects**

Buchanan House, 58 Port Dundas Road, Glasgow G4

Direct Line: 0141 272 7100 A9Dualling@transport.gov.scot



«NameML»

«Address 1»

«Address 2»

«Address_3»

«Address 4»

«Address 5»

«Address 6»

«Post Code»

A9/ORDEV/PtoK/«Person_ID»

Our ref:

19 December 2017

Dear «Title»,

A9 Dualling Programme: Perth to Inverness Pitlochry to Killiecrankie **Draft Orders Public Exhibitions**

Following the Publication of Draft Orders and Environmental Statement on 15th December 2017 for the Pitlochry to Killiecrankie project, part of the A9 Dualling Programme, we write to advise you of the public exhibitions which will be held in Pitlochry on consecutive days.

The purpose of the public exhibitions is to present the Draft Orders (formal notification of the plans for the project) and the Environmental Statement to local communities, road users and other stakeholders. Transport Scotland officials and our design consultant, Jacobs, will be at the exhibitions to answer any questions.

The details of the public exhibitions are as follows:

Venue	Pitlochry Town Hall, PH16 5EA
Date	Wednesday 17th January 2018
Open to Public	1.00pm to 7.00pm

Venue	Pitlochry Town Hall, PH16 5EA	
Date	Thursday 18th January 2018	
Open to Public	10.00am to 3.00pm	

Outwith these exhibitions, copies of the Draft Orders and Environmental Statement can be viewed at the following locations up to and including Friday 9th February 2018.



Pitlochry Library

26 Atholl Road Pitlochry Perthshire PH16 5BX

Telephone: 01796 47463

Wednesday 14:00 – 16:00 and 17:00 – 19:00 Thursday 10:00 – 12:00 and 14:00 – 19:00

Friday 14:00 – 16:00 Saturday 09:00 – 13:00 **Transport Scotland**

Major Transport Infrastructure Projects (MTRIPS) Buchanan House 58 Port Dundas Street Glasgow G4 0HF

Telephone: 0141 272 7100

Monday to Thursday 08:30 – 17:00 Friday 08:30 – 16:30

In addition, the Draft Orders and Environmental Statement can be viewed at https://www.transport.gov.scot/projects/a9-dualling-perth-to-inverness/a9-pitlochry-to-killiecrankie/

If you are unable to attend, the materials on display at the public exhibitions will be available to view on the website following the event.

If you have any further questions, please contact our Consultant's Stakeholder Manager, Fergus Allan, by email fergus.allan@jacobs.com or by telephone 0131 659 1579 or 07470 199266.

Yours sincerely,

Gordon Ramsay Project Manager

cc Jacobs



Appendix B. Exhibition Advert and Poster

A9 Dualling Draft Orders public exhibitions



Public exhibitions are being held on **17 and 18 January 2018** for three of the dualling projects which are part of the A9 Dualling Programme.

Locals and road users will be able to view our proposals for the Pitlochry to Killiecrankie, Glen Garry to Dalwhinnie, and Dalwhinnie to Crubenmore projects following publication of draft Orders and the Environmental Statement for each project in December 2017.

Transport Scotland officials and project design consultants will be on hand to discuss the design work and answer any questions.

Details of the public exhibitions are as follows:

Pitlochry to Killiecrankie project

Pitlochry Town Hall Wednesday 17 January, 1pm – 7pm Thursday 18 January, 10am – 3pm Pitlochry Town Hall, West Moulin Road, Pitlochry PH16 5DR

Glen Garry to Dalwhinnie and Dalwhinnie to Crubenmore projects

Dalwhinnie Village Hall Wednesday 17 January, 1pm – 8pm Thursday 18 January, 10am – 3pmDalwhinnie Village Hall, Dalwhinnie
PH19 1AB

For further information, please visit: **transport.gov.scot/a9dualling**



A9 Dualling

Draft Orders public exhibitions





Public exhibitions are being held on 17 and 18 January 2018 for three of the dualling projects which are part of the A9 Dualling Programme.

Locals and road users will be able to view our proposals for the Pitlochry to Killiecrankie, Glen Garry to Dalwhinnie, and Dalwhinnie to Crubenmore projects following publication of draft Orders and the Environmental Statement for each project in December 2017.

Transport Scotland officials and project design consultants will be on hand to discuss the design work and answer any questions.



Details of the public exhibitions:

Pitlochry to Killiecrankie project

Pitlochry Town Hall Wednesday 17 January, 1pm – 7pm Thursday 18 January, 10am – 3pm Pitlochry Town Hall, West Moulin Road, Pitlochry PH16 5DR

Glen Garry to Dalwhinnie and Dalwhinnie to Crubenmore projects

Dalwhinnie Village Hall Wednesday 17 January, 1pm – 8pm Thursday 18 January, 10am – 3pmDalwhinnie Village Hall, Dalwhinnie PH19 1AB

For further information, please visit: **transport.gov.scot/a9dualling**





Appendix C. Exhibition Boards





A9 Dualing

Pitlochry to Killiecrankie project

Draft Orders public exhibitions

transport.gov.scot/project/a9-pitlochry-killiecrankie

A9 Dualling draft Orders public exhibitions

DUALLING PERTH TO INVERNESS Pitlochry to Killiecrankie

Welcome

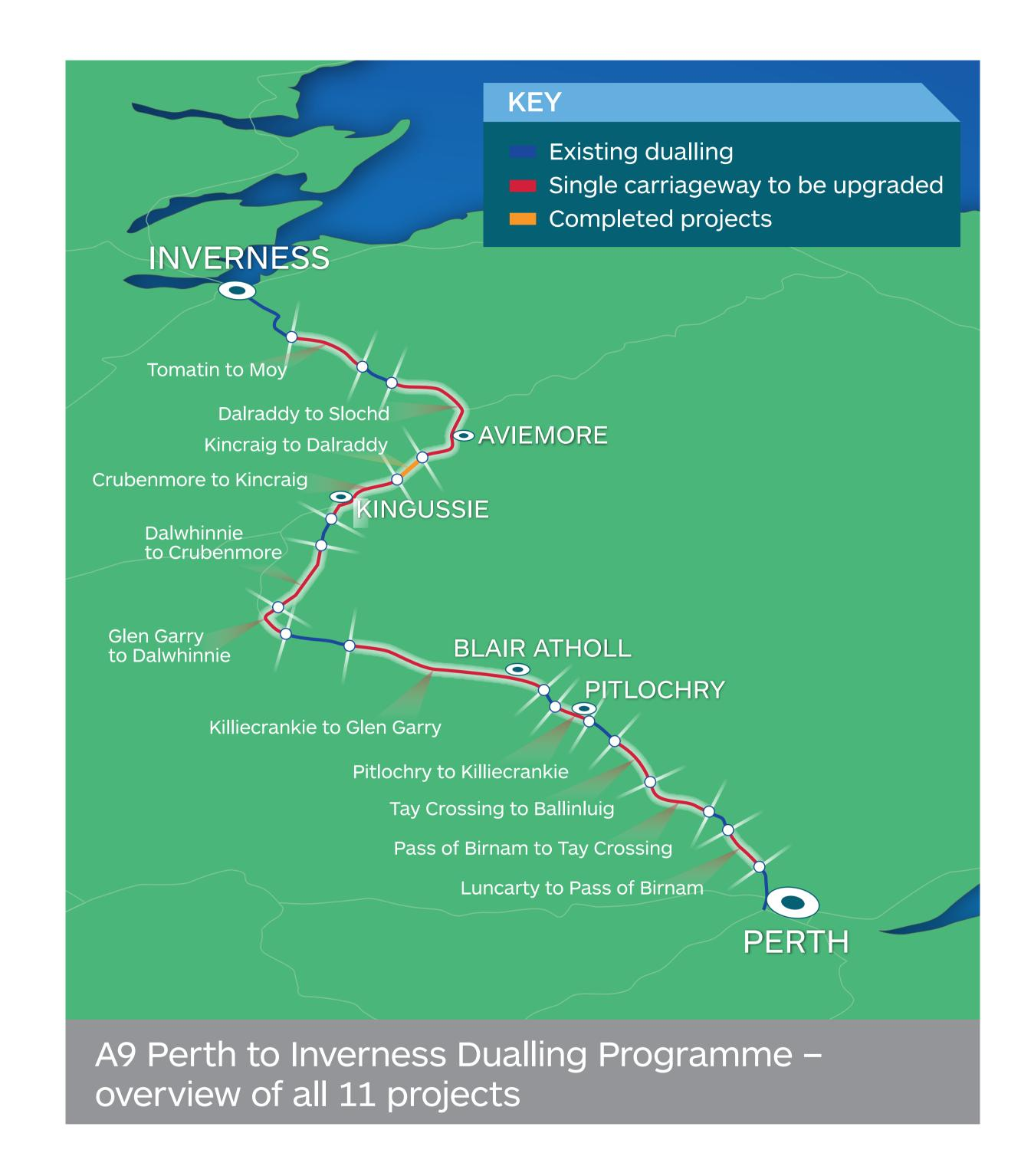
In December 2011, the Scottish Government announced its commitment to dual the A9 between Perth and Inverness by 2025.

This exhibition presents the draft Orders and Environmental Statement for the Pitlochry to Killiecrankie project, which is one of the 11 sections that make up the A9 Dualling Programme.

Information on the following panels includes details of this project and an explanation of the statutory process that has been followed.

Copies of the Environmental Statement Non-Technical Summary are available for you to take away.

Transport Scotland staff and their consultants, Jacobs, will be happy to assist you with any queries you may have.





Further information can be found on the project website:

transport.gov.scot/project/a9-pitlochry-killiecrankie



DUALLING PERTH TO INVERNESS Pitlochry to Killiecrankie

Introduction

In December 2012, Transport Scotland started its programme of public engagement to support the design and development of dualling the A9 from Perth to Inverness.


Then, in June 2013, Transport Scotland presented details of the corridor assessment work carried out for the A9 Dualling Programme as a whole.

In July 2015, Transport Scotland presented and sought feedback on the route option development carried out for the Pitlochry to Killiecrankie section. Then, in November 2016, the preferred option for the

section was announced and further feedback was sought from members of the public.

The 6.4km long section of the A9 between Pitlochry and Killiecrankie includes 5.8km of single carriageway which will be upgraded to a dual carriageway.

Following consultation with landowners, tenants, residents and other interested parties, the design of the project has now been developed to a stage where a sufficient level of detail exists to establish the land-take requirements and to progress the project through the statutory processes.





DUALLING PERTH TO INVERNESS Pitlochry to Killiecrankie

Scheme objectives

The Scottish Government has committed to dualling the A9 between Perth and Inverness by 2025. The A9 Dualling Programme objectives are to:

- Improve the operational performance of the A9 by:
 - Reducing journey times
 - Improving journey time reliability
- Improve safety for both motorised and Non-Motorised Users (NMUs) by:
 - Reducing accident severity
 - Reducing driver stress
- Facilitate active travel within the corridor
- Improve integration with public transport facilities.







DUALLING PERTH TO INVERNESS Pitlochry to Killiecrankie

Need for the scheme

The A9 is an important transport link which is used by a combination of different vehicle types including coaches, heavy goods vehicles (HGVs), agricultural vehicles, tourist transport, local and long-distance traffic.

This diversity of road usage affects journey times and journey time reliability, and has led to an increase in driver frustration, particularly during the summer months and holiday periods. Along this section of the A9, and in common with the rest of the route between Perth and Inverness, there is a lack of safe overtaking opportunities, which can lead to driver frustration.

This can result in a higher proportion of severe accidents. When incidents occur they can cause severe delays.







The Pitlochry to Killiecrankie project



The existing 5.8km stretch of single carriageway between Pitlochry and Killiecrankie will be upgraded to a dual carriageway, providing safe and guaranteed overtaking opportunities in both directions.

Faskally Wood

A section of the road next to Faskally Wood will be built offline to the east of the existing A9, avoiding the woods.

Junctions

The Pitlochry South junction will be upgraded to improve the alignment of slip roads. A new Pitlochry North junction will take the form of a diamond grade-separated junction layout, allowing for travel in all directions. In addition, two left-in/left-out junctions will be provided on the southbound carriageway; one in the location of the existing Foss Road junction and one to connect the Clunie-Foss Road to the A9.

River crossings

The existing River Tummel crossing will carry the southbound carriageway, with a new bow-string arch bridge constructed alongside to carry the northbound carriageway.

The existing crossing at Loch Faskally will be retained to carry the northbound carriageway and the A9 will be widened to the east of the existing bridge, with a new structure mirroring the existing one and carrying the southbound carriageway.

Accesses

Several new access roads and tracks will be constructed to provide properties with safe access to the A9, via local roads and the new grade-separated junctions. This includes two direct accesses on to the A9. Other structures, such as retaining walls and culverts, will also be required.

Lay-bys

One new lay-by will be provided in the northbound direction and is located to the north of the River Tummel crossing. The lay-by will be separated from the carriageway by a small island and will provide 100 metres length for parking.

Non-Motorised Users (NMUs)

A number of new combined footpaths and footways will be provided which will maintain and enhance the local path network for NMUs. This includes a new underpass at the Rob Roy Way, providing a safe crossing point passing underneath the A9.

Drainage

The drainage design has been developed in accordance with Sustainable Drainage Systems (SuDS) guidance, and through consultation with the Scottish Environment Protection Agency (SEPA).



Aerial visualisation view of Pitlochry North junction

Plans of the project are available to view here today.

Please speak to a member of our team if you need any assistance or have any questions.







Protection of the environment

One of the main considerations has been the need to avoid or reduce potential adverse effects on the environment. The design of the project has therefore been informed by detailed environmental assessments, which have considered the ecological, physical and historic environment, local communities and landowners, and the current or planned future use of the environment.

The mitigation we have developed has considered the environment in the vicinity of the route, building on the strategic environmental and design work carried out for the wider A9 Dualling Programme, to provide a consistent approach.

An Environmental Impact Assessment (EIA) of the project has been completed. Environmental constraints and issues have been identified and considered as part of the decision-making process throughout the design development of the project. Transport Scotland has published an Environmental Statement (ES) for the project, which reports the findings of the EIA.







Environmental Impact Assessment (EIA)



The Environmental Statement (ES) contains full details of the EIA, including the mitigation to avoid or reduce potential impacts. A Non-Technical Summary (NTS) outlines the key issues in the ES, including the beneficial and adverse impacts considered to be of particular importance. Copies of the ES are available to view here today. A copy of the NTS is available for you to take away.

The Environmental Statement provides information regarding:

- Community and private assets: private properties; local communities and community facilities; community land; development land; and agricultural, forestry and sporting interests
- Effects on all travellers: pedestrians, cyclists, equestrians (referred to as Non-Motorised Users or NMUs), and vehicle travellers
- Geology, contaminated land and groundwater
- Road drainage and the water environment: hydrology and flood risk; erosion risk and sediment flow in rivers; and water quality
- Ecology and nature conservation: protected species such as otters, Atlantic salmon and

- bats; habitats; ecosystems; and designated sites including the River Tay Special Area of Conservation (SAC)
- Landscape and visual: impacts on the landscape resource and views experienced from buildings, outdoor public areas, local roads and NMU routes
- Cultural heritage: archaeological remains, historic buildings and landscapes
- Air quality
- Noise and vibration
- Materials: use and consumption of resources and management of waste.





To inform the EIA process, extensive consultation was carried out with statutory consultees including: **Perth and Kinross Council**, **Historic Environment Scotland**, **Scottish Natural Heritage** and **Scottish Environment Protection Agency**, non-statutory consultees, interested parties and community councils.

We have also gathered information and feedback from consultation with local landowners, residents and local communities. The project team has worked closely with these groups to develop a design that aims to reduce environmental impacts through careful design and by avoiding sensitive features.



DUALLING PERTH TO INVERNESS Pitlochry to Killiecrankie

Environmental design and mitigation

The Pitlochry to Killiecrankie project begins approximately 1km south of the existing River Tummel crossing, lying to the south of Pitlochry, and extends 6.4km north. The first 4.4km is predominantly online widening and generally follows the same line and level of the existing A9. This helps limit adverse environmental impacts. The dualling moves offline to the east at Loch Faskally, prior to tying back into the existing dual carriageway section at the Pass of Killiecrankie, at the northern end of the project.

The project passes through a rural area with some environmentally sensitive and protected areas. Most residential properties are located within Pitlochry and the communities of Dalshian and Moulin, the remainder are scattered rural dwellings. In addition to explaining measures taken to avoid or reduce impacts, the Environmental Statement presents mitigation commitments prepared for the project as needed to protect the environment.

Some examples of environmental mitigation measures include:

- Planting to replace loss of habitat, screen views and help integrate the new A9 with the surroundings
- Design of the River Tummel and Loch Faskally crossings to avoid encroachment within the River Tay SAC
- New and re-routed access tracks and footpaths, and new community links, including a new underpass to connect the Rob Roy Way to Pitlochry (see below)
- Measures to reduce the potential impact of flooding including installation of a new flood relief culvert and drainage improvements
- Installation of bat and red squirrel boxes in areas of existing woodland
- Installation of new mammal underpasses alongside culverts, to support the safe movement of otter and other species underneath the upgraded carriageway

- The use of road surfacing with low noise properties
- Sensitive grading of earthworks, modifying embankments and cutting slopes, and woodland planting along the route, in order to smoothly integrate the project into the surrounding natural landform and wider landscape
- Translocation of Northern Marsh Orchids which have been recorded on the verge of the existing A9
- A range of measures to be implemented during construction, including pollution control, noise and dust controls and timing of works to avoid sensitive periods or night-time working.



Environmental design and mitigation



River Tummel crossing

The River Tummel crossing carries the A9 over the River Tummel, which forms part of the River Tay Special Area of Conservation (SAC) and supports important populations of Atlantic salmon, fresh water pearl mussels and otter. The new structure will run parallel to it and will form the northbound carriageway. The structure has been designed to minimise potential environmental impacts and has the following benefits:

- No need for the existing structure to be demolished
- The bow-string arch allows for a slender deck, reducing the visual impact in comparison to other options
- No piers constructed in the river channel of the SAC
- Neutral impact on flood risk with the lowest loss of floodplain of the different bridge options considered.

Rob Roy Way

An underpass will connect the Roy Roy Way to Foss Road, providing a segregated crossing point for Non-Motorised Users (NMUs), improving connectivity and safety to Pitlochry by removing the need for NMUs to cross the A9. This will also provide local access for a number of properties.

Loch Faskally crossing


At Loch Faskally the existing Clunie underbridge will carry northbound traffic, with a new structure to be constructed to the southbound side of the bridge, mirroring its form and dimensions. The Clunie footbridge will be retained.



Pitlochry North junction

A new full grade-separated junction will be provided at the north of Pitlochry. This will involve raising the A9 to separate trunk road and local traffic and also to improve the horizontal alignment of the road. The initial design of this junction had the southbound slip roads in a staggered arrangement. This layout was amended, with a roundabout incorporated into the design. This allowed the southbound merge to be aligned closer to the A9, reducing the overall land requirements of the road.







A9 Dualling draft Orders public exhibitions

Pitlochry to Killiecrankie

Construction

Construction of the project can only start following approval under the statutory procedures. The timetable for construction will be determined at that stage.

Construction of the project will generally include work to widen the road to dual carriageway and to construct an offline section at the northern extent. Other works will include construction of the River Tummel and Loch Faskally crossings.

Key construction features will include:

- One lane of traffic in both directions to be kept open as far as possible to minimise disruption
- Potential lane closures for particular activities such as demolition, bridge beam lifting and tie-in construction
- Measures to restrict the use of certain roads during construction may be implemented
- The works are expected to take approximately three to three-and-a-half years to complete.



A9 looking south at Foss Road

Further consultation with key stakeholders such as Perth and Kinross Council, the emergency services and community councils will be undertaken in the development of the construction stage contract documentation.



DUALLING PERTH TO INVERNESS Pitlochry to Killiecrankie

Draft Orders and Environmental Statement

Plans showing the draft Orders are available for viewing here today. These are statutory documents that define the line of the road, associated works and the land to be acquired for the project.

The **draft Orders** and the **Environmental Statement** are also available to view on Transport Scotland's website:

transport.gov.scot/project/a9-pitlochry-killiecrankie

Copies of the draft Orders and Environmental Statement are available for inspection at the following locations:

26 Atholl Rd, Pitlochry PH16 5BX

Telephone: 01796 474 635

Wednesday: 2pm – 4pm and 5pm – 7pm Thursday: 10am – 12pm and 2pm – 7pm

Friday: 2pm – 4pm Saturday: 9am – 1pm

Buchanan House, 58 Port Dundas Road,

Glasgow G4 0HF

Telephone: 0141 272 7100

Monday to Thursday: 8:30am – 5pm

Friday: 8:30am - 4:30pm



DUALLING PERTH TO INVERNESS Pitlochry to Killiecrankie

What happens next?

The Environmental Statement and draft Orders for the Pitlochry to Killiecrankie project were published on 15 December 2017. This marked the start of the statutory procedures.

There is an eight-week objection period associated with the draft Orders and an eight-week representation period associated with the Environmental Statement. Both the Environmental Statement and draft Orders can be viewed online at:

transport.gov.scot/project/a9-pitlochry-killiecrankie

Should we receive objections to the draft Orders which we cannot resolve, there may be the need for a Public Local Inquiry (PLI) before the project can proceed.

The normal statutory six-week period for the Environmental Statement and draft Orders has been extended to eight weeks to take account of the festive break, and will therefore end on:

Your comments

Representations to the draft Orders, including objections, can be made in writing to Transport Scotland, by **9 February 2018** at the latest, to the address below:

Director of Major Transport Infrastructure Projects
Transport Scotland
Buchanan House
58 Port Dundas Road
Glasgow
G4 0HF

Or by email to: a9dualling@transport.gov.scot

Further information

For further information on the Pitlochry to Killiecrankie project, and to view the exhibition materials, drawings and strip plans, please visit:

transport.gov.scot/project/a9-pitlochry-killiecrankie

For further information on the wider A9 Dualling Programme, please visit the Transport Scotland website at:

transport.gov.scot/a9dualling

