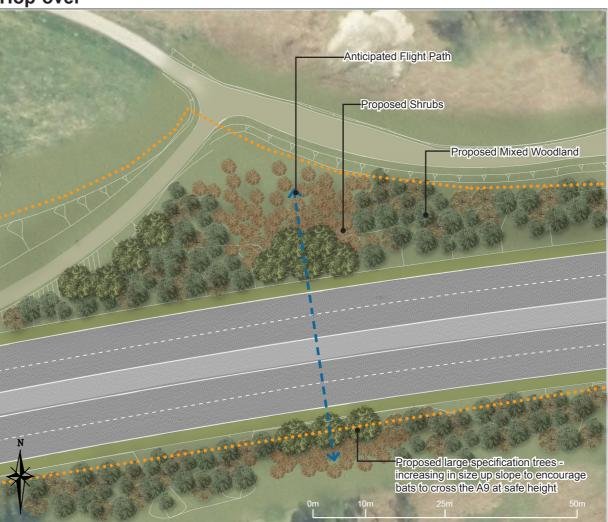
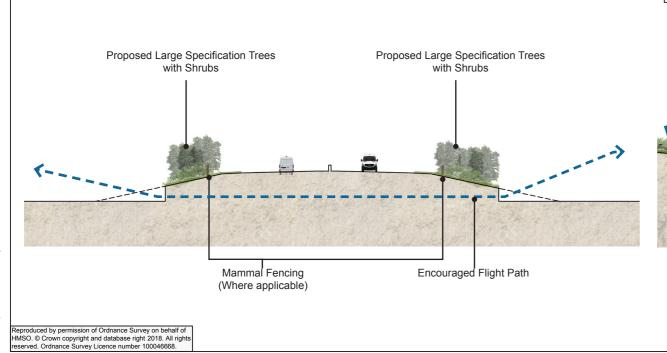


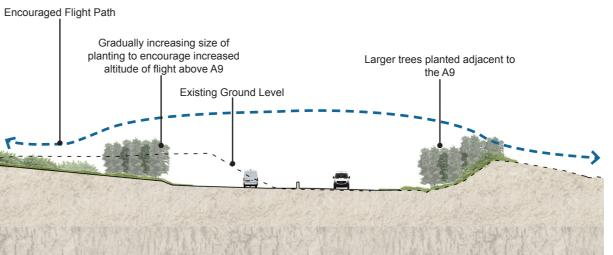
Illustrative Plan: Example of Planting Principle (Indicative) at Bat Hop-over



Illustrative Section of Structure







Proposed A9/Side Road

Proposed Access Track

Existing Watercourses

Proposed SuDS Features

Proposed Verge Grassland Mix

Proposed Acid Grassland Mix

Proposed Wet Grassland Mix

Proposed Dry Heath

Proposed Coniferous Woodland

Proposed Scattered Trees

Proposed Large SpecificationTrees

Proposed Rock

Proposed Retaining Walls

Proposed Mammal Fencing

P04	SW	JM	SB	10/08/18		
P03	SW	JM	SB	20/07/18		
P02	SW	JM	SB	23/05/18		
P01.1	SW	JM	SB	20/04/18		
FIRST ISSUE						
Rev	Drawn / Des	Checked	Approved	Date		

Description

FINAL B

TRANSPORT SCOTLAND
CÒMHDHAIL ALBA



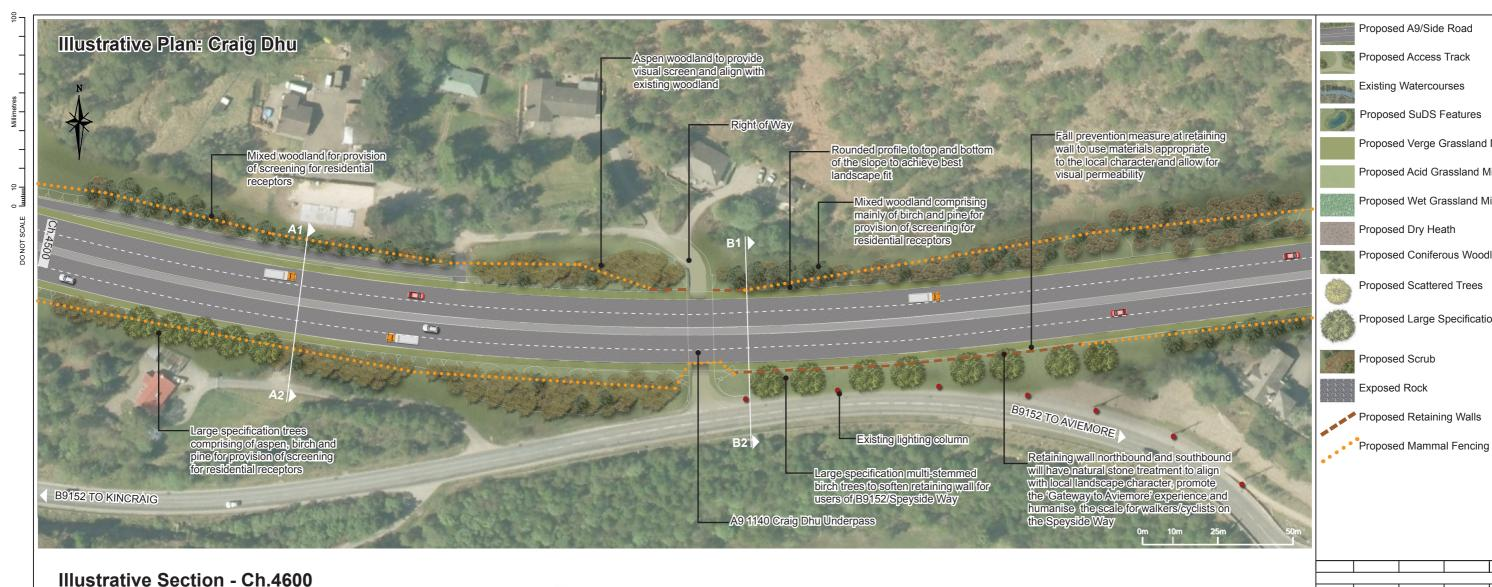
PERTH TO INVERNESS
Dairaddy to Slochd

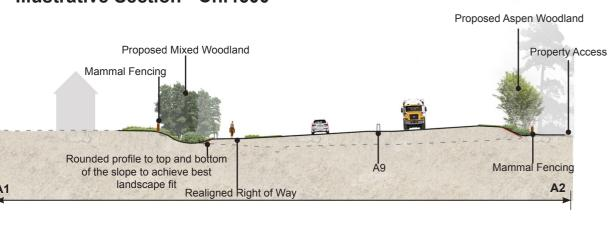
∧TKINS mouchel iii

Figure 13.5 Landscape Design:
Bat Crossing Locations
Sheet 3 of 12

AS SHOWN	SW SW	JM	SB	SB
Original Size	Date 20/04/18	Date 20/04/18	Date 20/04/18	Date 20/04/18
Drawing Number Project	l Originat	tor I	Volume	Revision

Plotted: Apr 20, 2018 - 9:35am bv: DEEP3101





Landscape Earthworks

Engineering Profiles

---- Existing Ground Level

Illustrative Section - Ch.4750	Proposed Large Specification Mostemmed Birch Trees	ulti-
Proposed Mixed Woodland	Fall prevention barrier	Existing Woodland
Earthwork graded out to improve A9 landscape fit of junction B1	TIME AND THE	B9152 B2

FINAL TRANSPORT SCOTLAND
CÒMHDHAIL ALBA

Drawn / Des Checked Approved

SW

SB 23/05/18

Date

Proposed A9/Side Road

Proposed Access Track

Existing Watercourses

Proposed SuDS Features

Proposed Verge Grassland Mix

Proposed Acid Grassland Mix

Proposed Wet Grassland Mix

Proposed Coniferous Woodland

Proposed Large Specification Trees

Proposed Scattered Trees

Proposed Dry Heath

Proposed Scrub

Exposed Rock



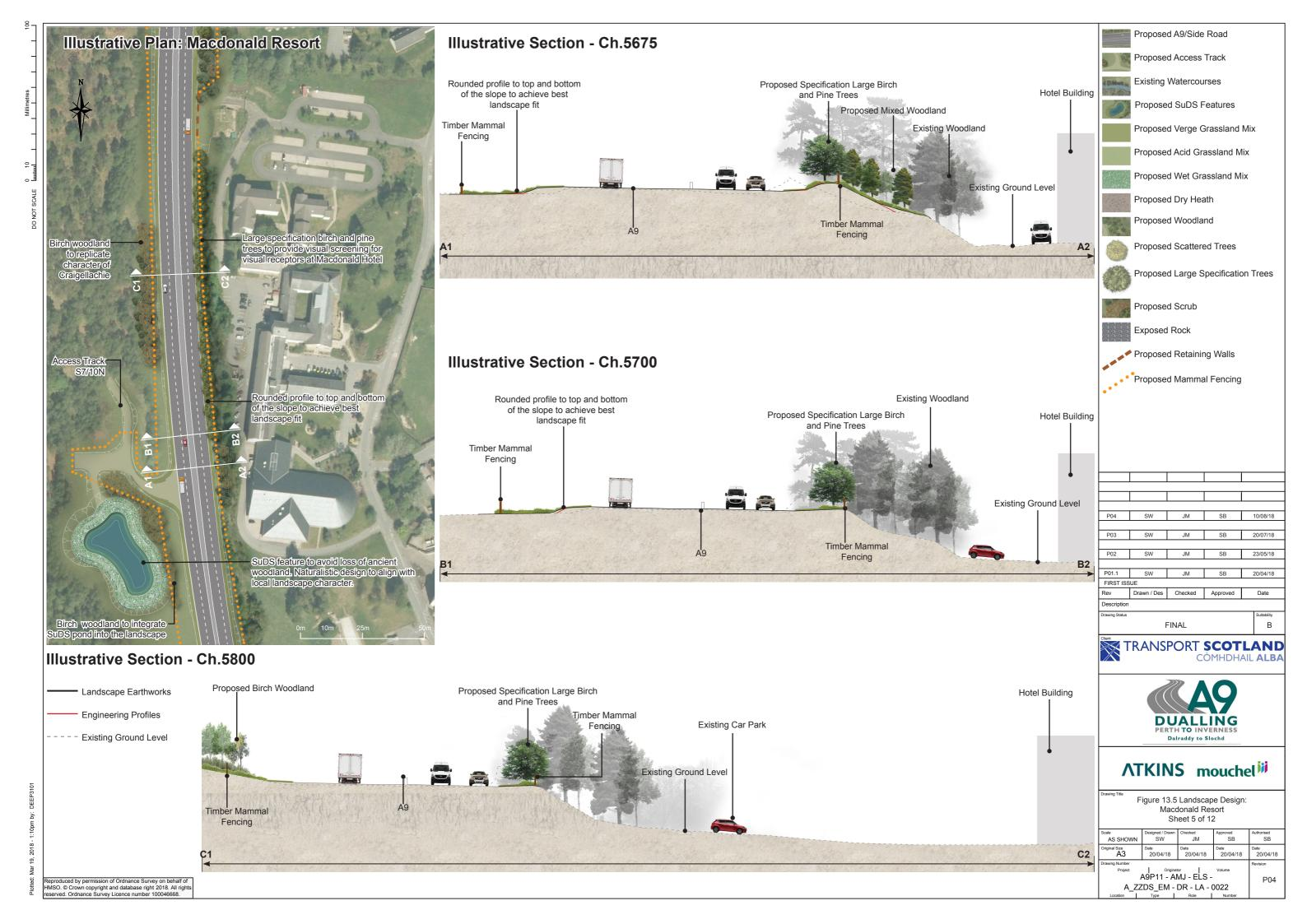
∧TKINS mouchel iii

Figure 13.5 Landscape Design: Craig Dhu Sheet 4 of 12

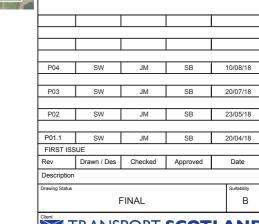
Scale	Designed / Drawn	Checked	Approved	Authorised
AS SHOWN	SW	JM	SB	SB
Original Size	Date 20/04/18	Date 20/04/18	Date 20/04/18	Date 20/04/18
Drawing Number Project Originator Volume			Revision	

A9P11 - AMJ - ELS -A_ZZDS_EM - DR - LA - 0021

eproduced by permission of Ordnance Survey on behalf of MSO. © Crown copyright and database right 2018. All rights served. Ordnance Survey Licence number 100046668.







Landscape Earthworks

Engineering Profiles



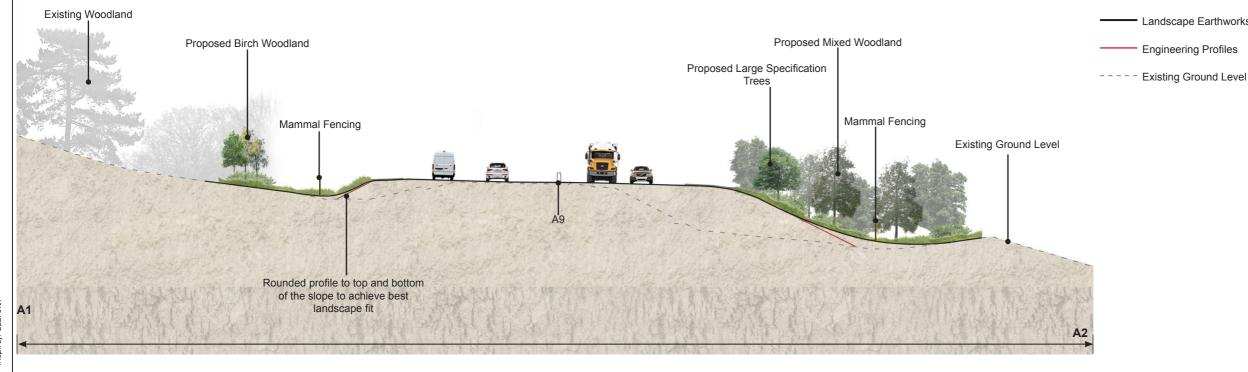


∧TKINS mouchel iii

Figure 13.5 Landscape Design: Scandinavian Village Sheet 6 of 12

AS SHOWN	SW SW	JM	Approved SB	Authorised SB	l
Original Size A3	Date 20/04/18	Date 20/04/18	Date 20/04/18	Date 20/04/18	
Drawing Number Project	Originat	or	Volume	Revision	l

A9P11 - AMJ - ELS -A_ZZDS_EM - DR - LA - 0023



eproduced by permission of Ordnance Survey on behalf of MSO. © Crown copyright and database right 2018. All rights served. Ordnance Survey Licence number 100046668.