# Appendix 11.3

Flood Risk Assessment Part 4



# Appendix 11.3

Flood Risk Assessment Annex D: Figures



#### CONTENTS

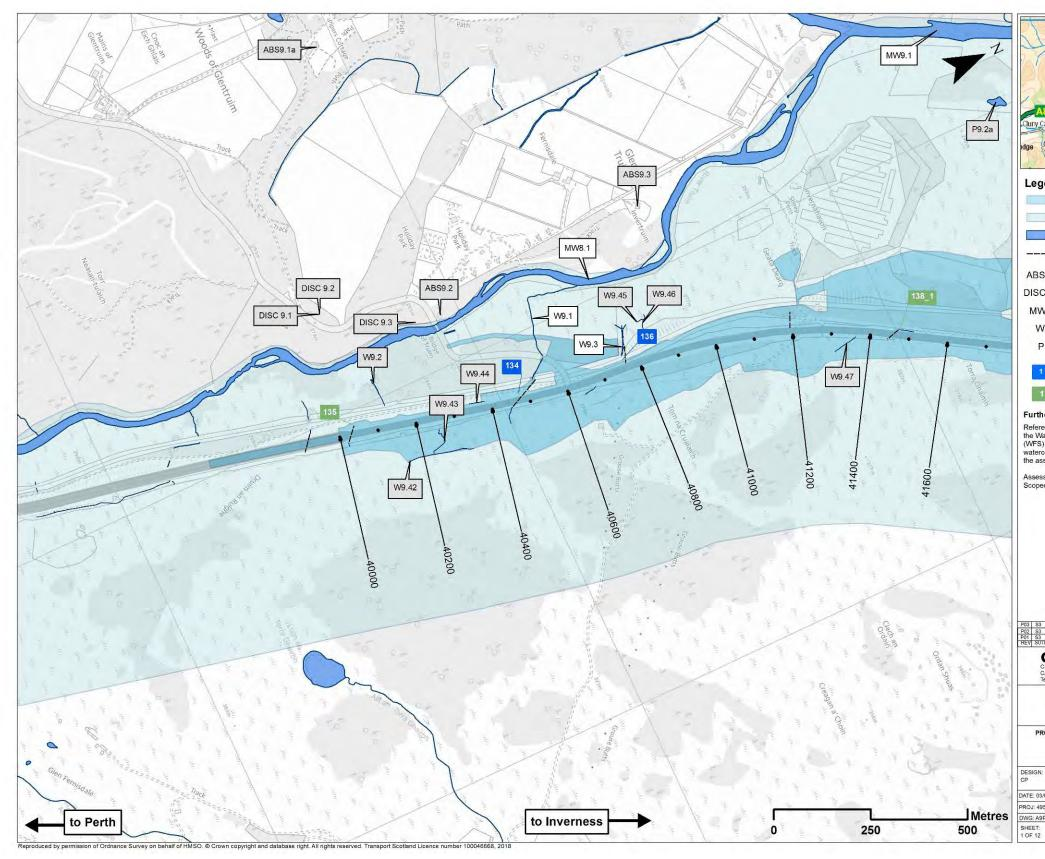
		Page No.
D.1	Water Features Plans	3
	Figure WFP1	3
	Figure WFP2	4
	Figure WFP3	5
	Figure WFP4	6
	Figure WFP5	7
	Figure WFP6	8
	Figure WFP7	9
	Figure WFP8	10
	Figure WFP9	11
	Figure WFP10	12
	Figure WFP11	13
	Figure WFP12	14
D.2	Catchment Plan	15
	Figure CTP1	15
D.3	Flood Extents – Pre-development	16
	Figure FEX1	16
	Figure FEX2	17
	Figure FEX3	18
	Figure FEX4	19
	Figure FEX5	20
	Figure FEX6	21
	Figure FEX7	22
	Figure FEX8	23
	Figure FEX9	24
	Figure FEX10	25
	Figure FEX11	26
	Figure FEX12	27
D.4	Flood Extents – Post-development	28
	Figure FPO1	28
	Figure FPO2	29
	Figure FPO3	30
	Figure FPO4	31
	Figure FPO5	32
	Figure FPO6	33
	Figure FPO7	34
	Figure FPO8	35
	Figure FPO9	36
	Figure FPO10	37
	Figure FPO11	38
	Figure FPO12	39
	-	



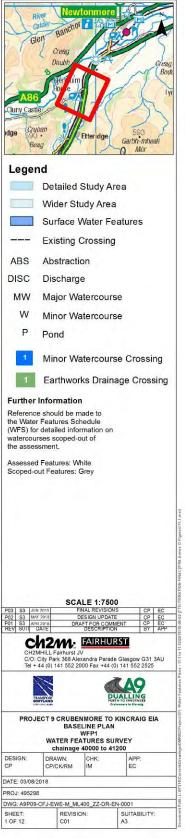
		Page No.
D.5	Potential Flood Risk Receptors	40
	Figure PFR1	40
	Figure PFR2	41
	Figure PFR3	42
	Figure PFR4	43
	Figure PFR5	44
	Figure PFR6	45
	Figure PFR7	46
	Figure PFR8	47
D.6	Compensatory Storage Areas	48
	Figure CSA1	48
	Figure CSA2	49
	Figure CSA3	50
	Figure CSA4	51
	Figure CSA5	52
	Figure CSA6	53
	Figure CSA7	54
	Figure CSA8	55
	Figure CSA9	56

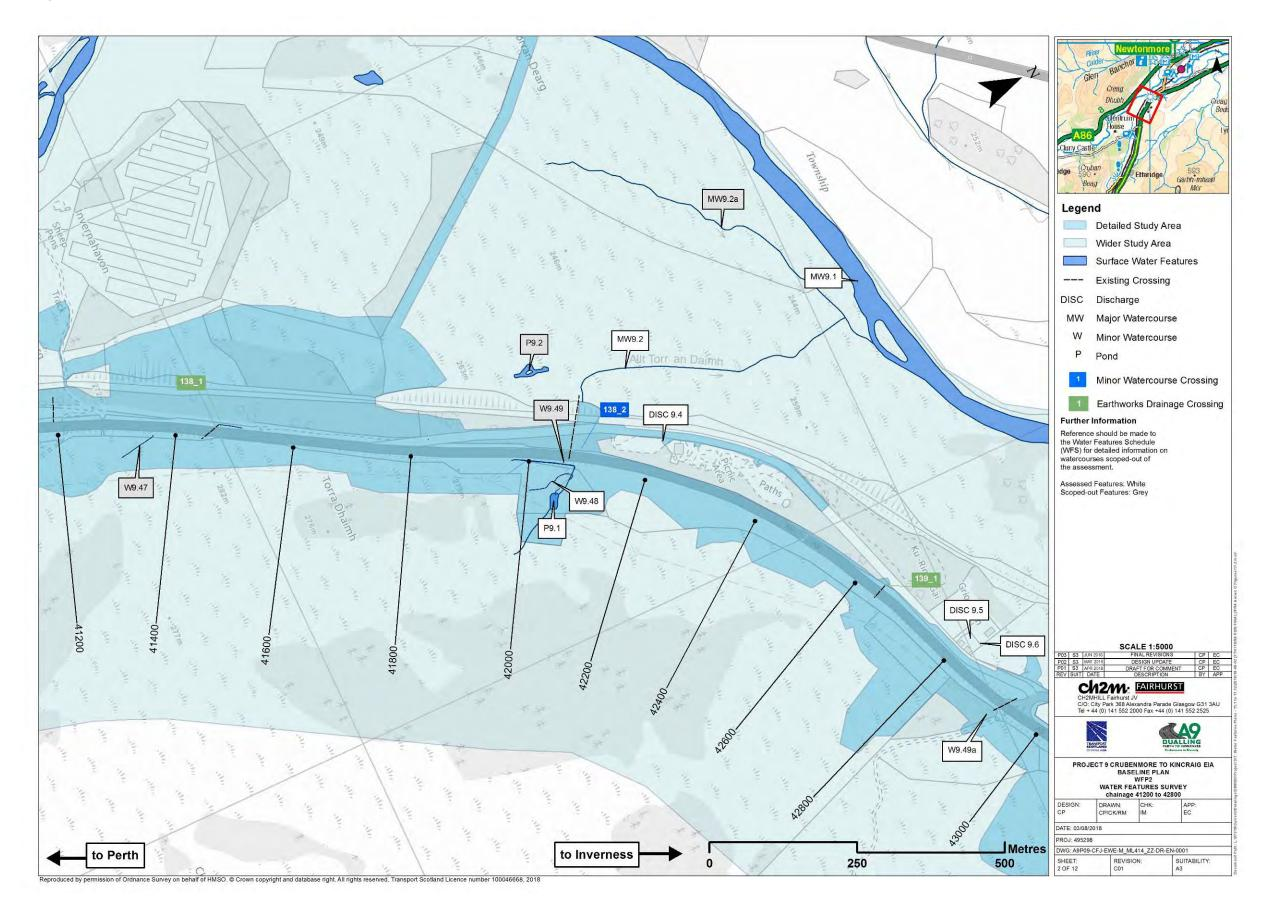


## D.1 Water Features Plans

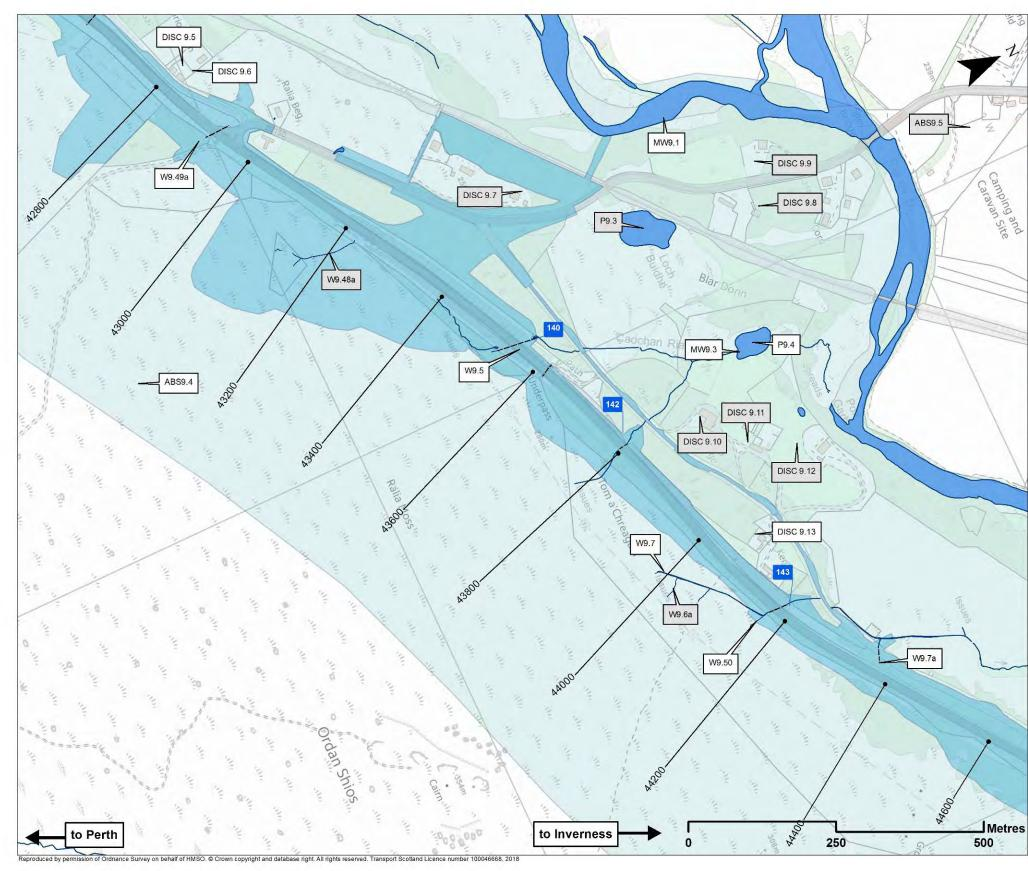




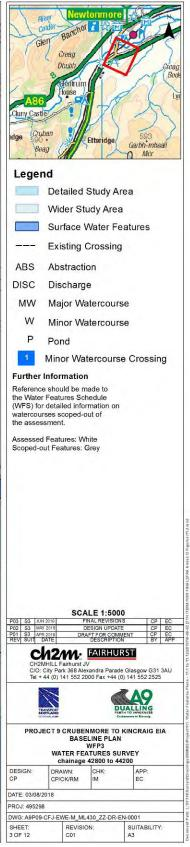


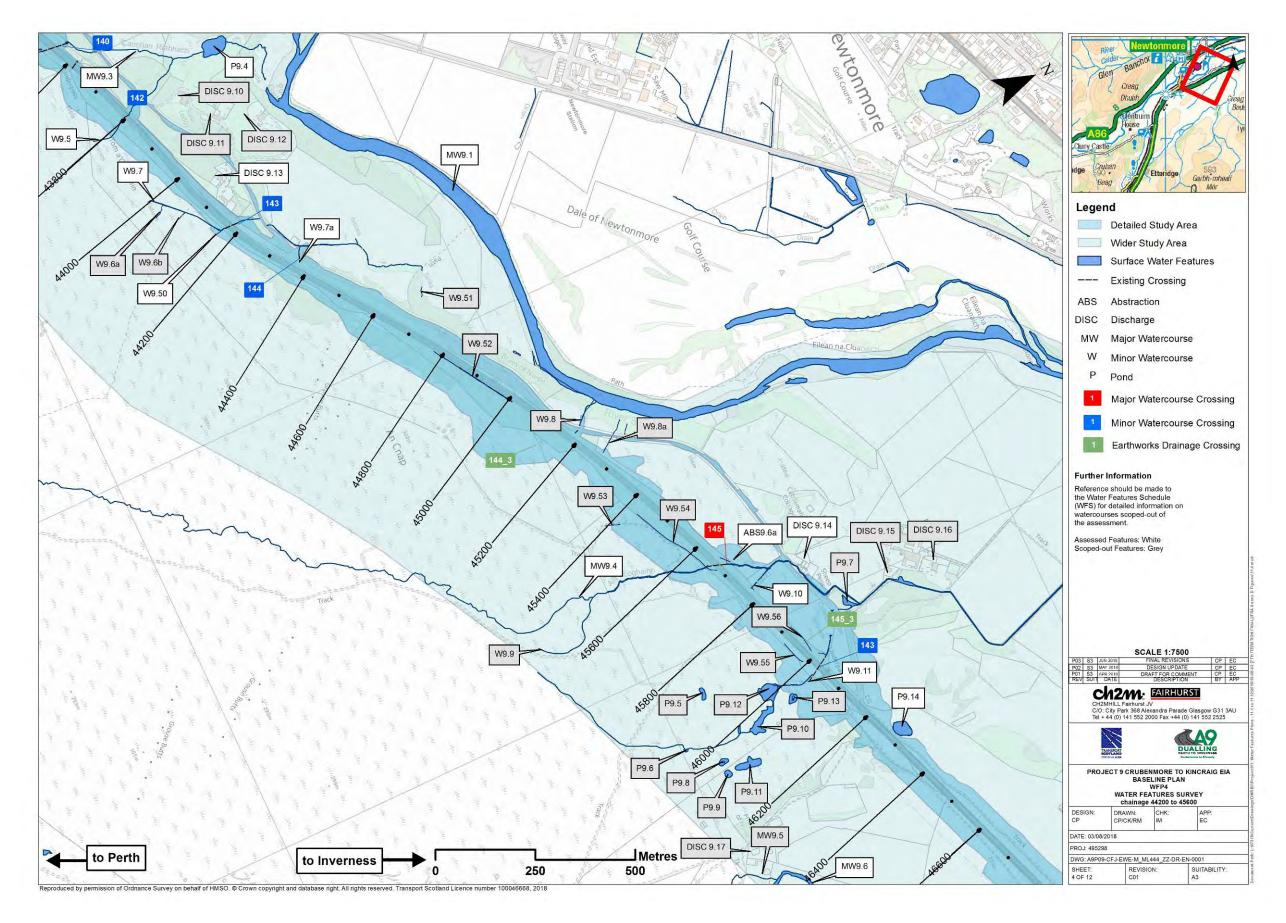




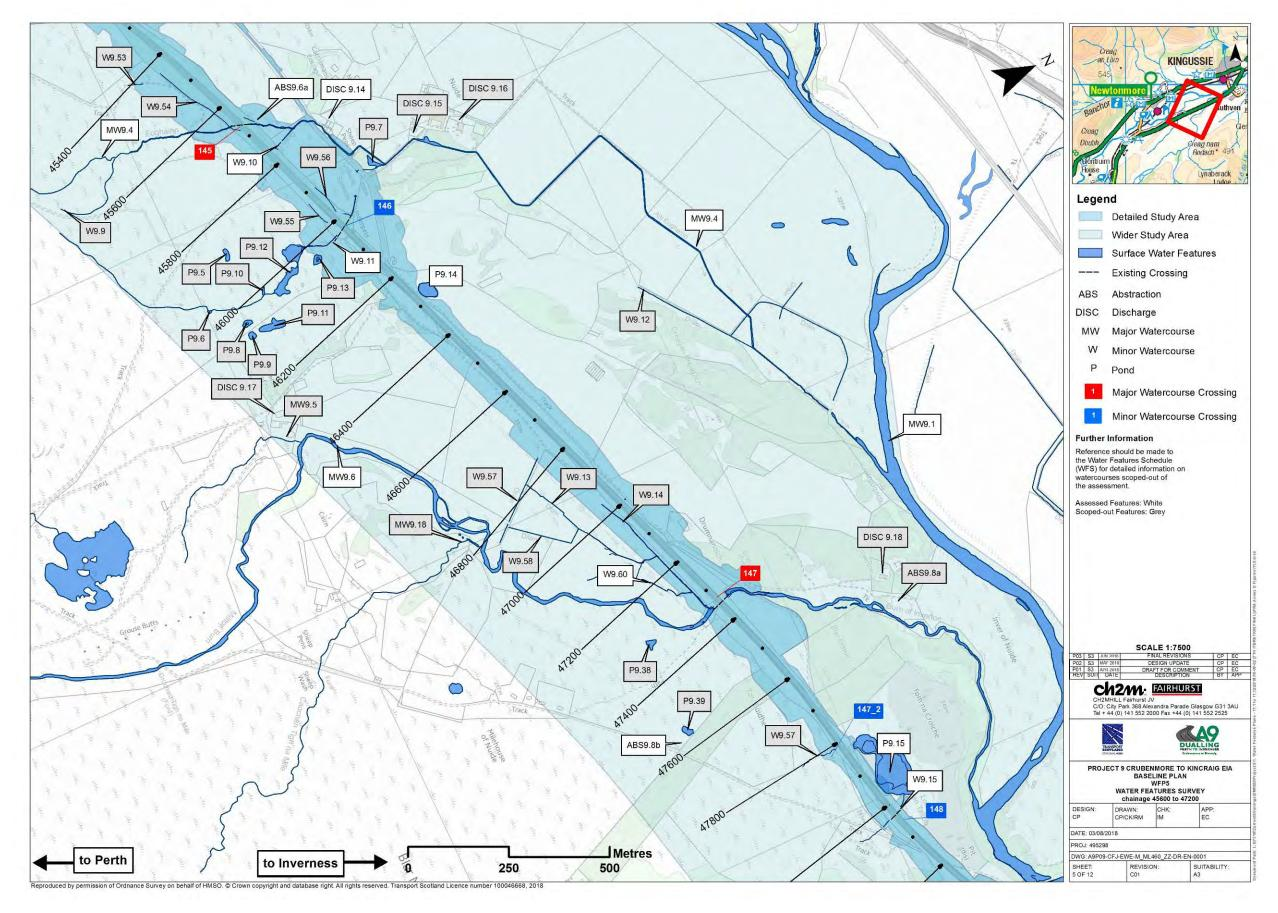




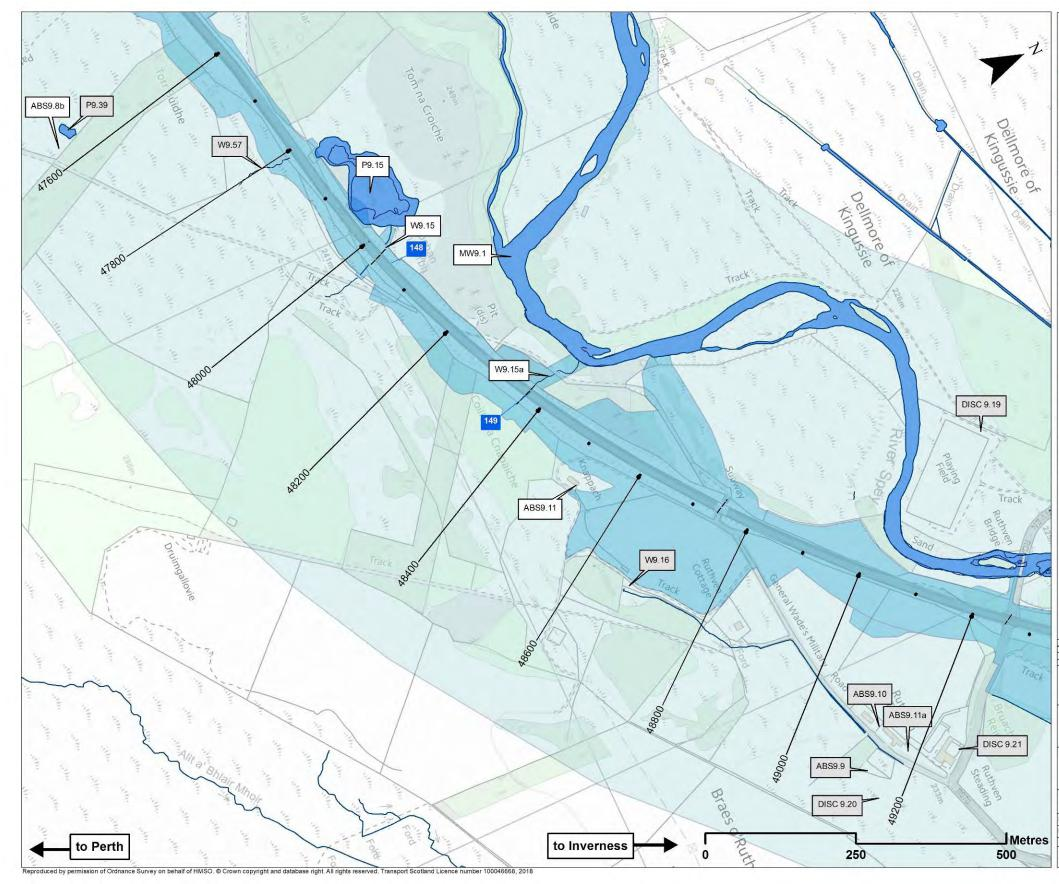




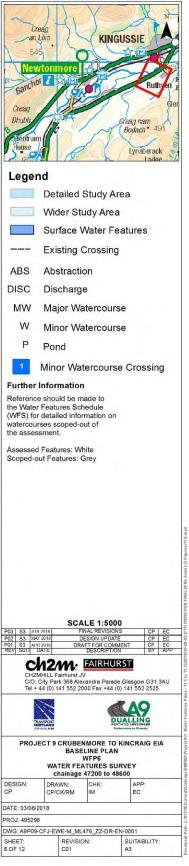


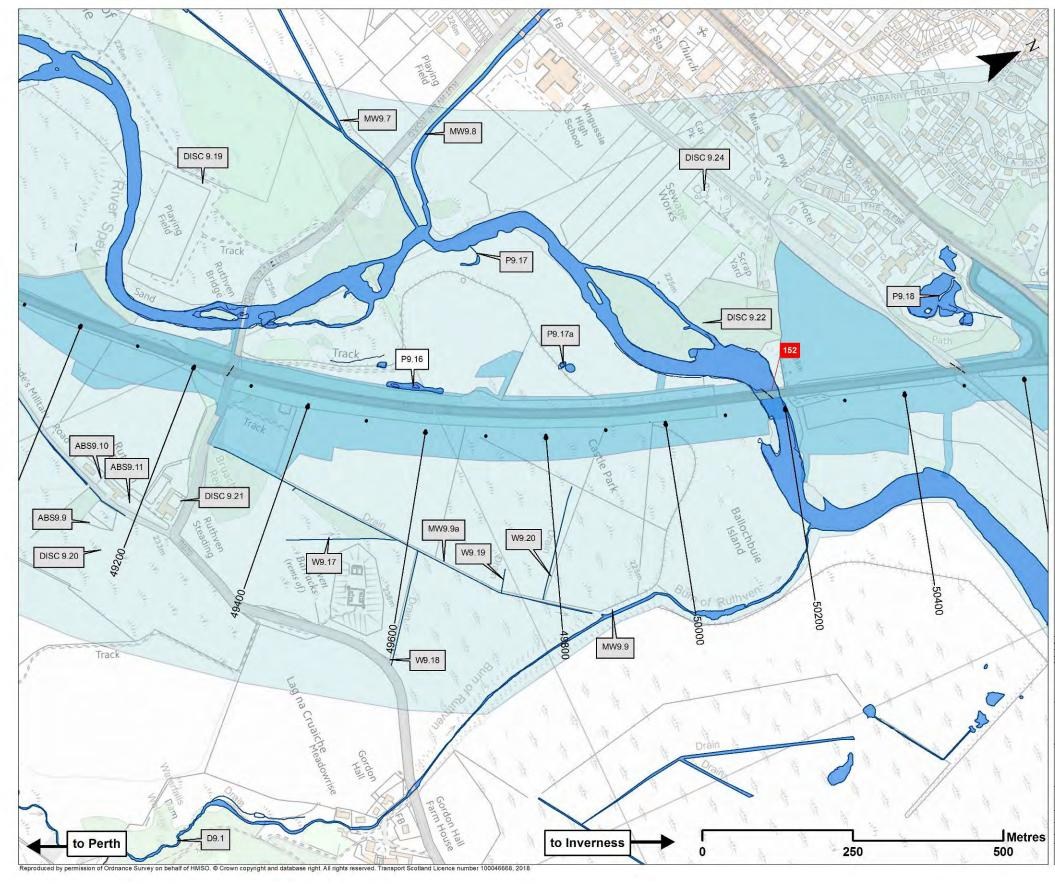






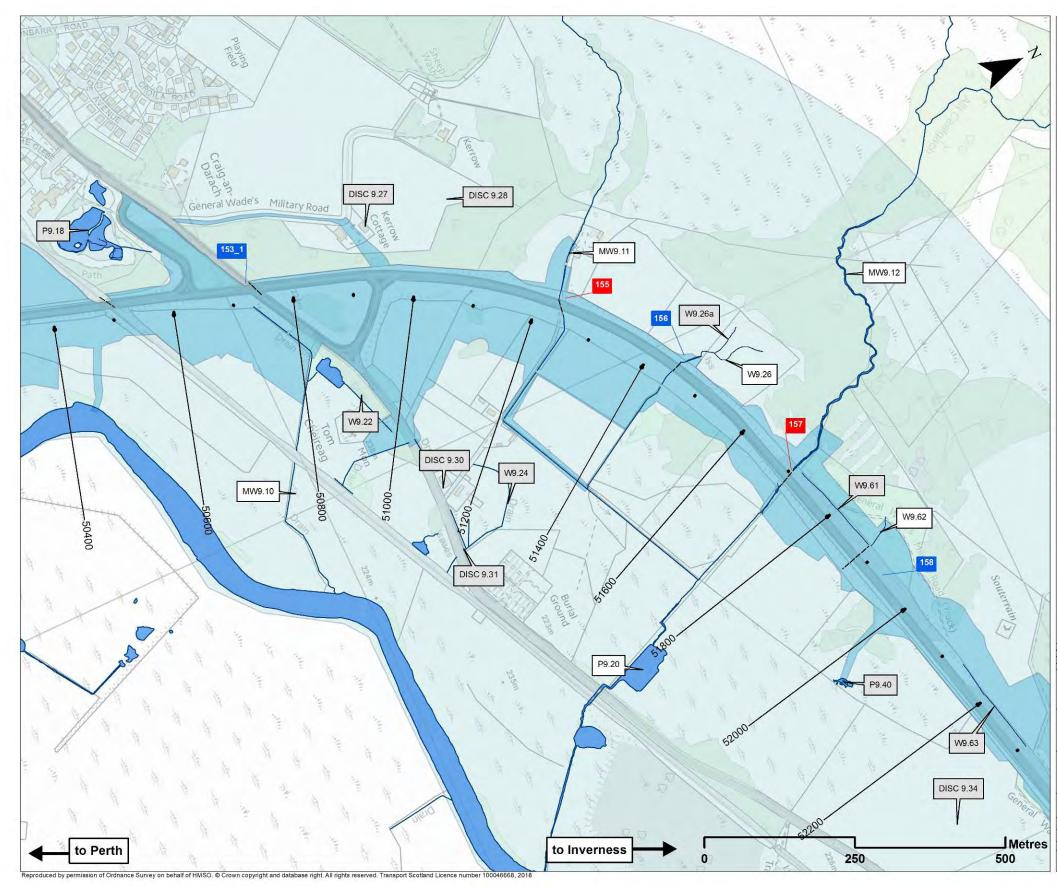




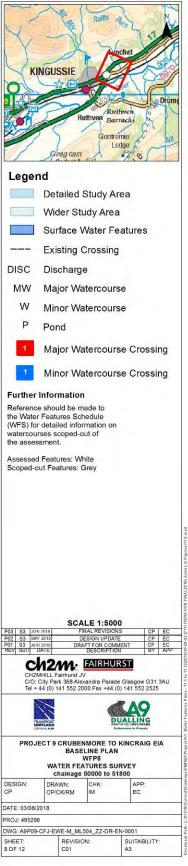


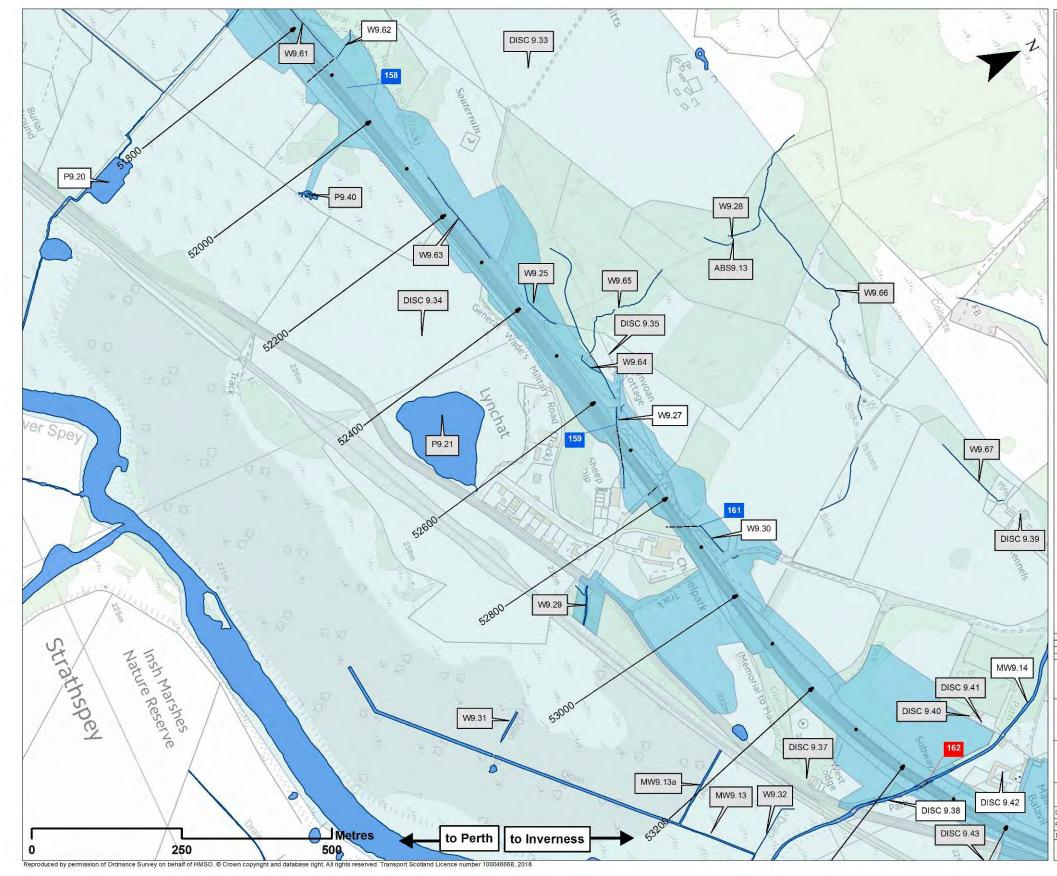


Creag	RIY		A Mine	*
an Lùin	K	KINGUSS	SIE	
545 Newton			-17	5
anchor		M	Ruthven Barn	
	Se	55	Glentron	n
eag ubh	AT /	Greag	nam	0
entrum	1	Boa	ach* 491	
use .	R	L Ly	Lodge A	4
Legen	d			
	Detailed	Study Ar	ea	
	Wider St	udy Area		
	Surface V	Water Fe	atures	
	Existing	Crossing		
ABS	Abstracti	ion		
DISC	Discharg	e		
MW	Major Wa	atercours	e	
W	Minor Wa	atercours	e	
Р	Pond			
1	Major Wa	atercours	e Crossing	
Reference the Water (WFS) for	Information should be n Features Sc detailed info ses scoped-o sment.	nade to hedule rmation on		
	Features: W ut Features:			
P03 S3 JUN	2018 F	ALE 1:5000	S CB EC	bx in 2 11 Journal of Annox 0 12 March 10 March
P02 S3 MAY P01 S3 APR REV SUII D		AFT FOR COMM DESCRIPTION	E CP EC ENT CP EC BY APP	18-08-02
	12m	FAIRHUR		12/20181
CH2M C/O: C	HILL Fairhurst J	exandra Parade	Glasgow G31 3AU ) 141 552 2525	lans - 11.1 to 11
TRA		PL	ALLING MATCHING	Water Features F
PROJE	BASE WATER FE	ELINE PLAN WFP7 ATURES SUF		um ent Path: L'927380 Current/Drawings/DMRB3/Project971, Wider Features Plans - 11,1 to 11,12203818-08-05-07-07 HTEPA
DESIGN:	chainage DRAWN:	48600 to 50 CHK:	APP:	Trawingsit
CP	CP/CK/RM	IM	EC	Current D
DATE: 03/08/20 PROJ: 495298	018			L:973181
DWG: A9P09-0 SHEET:	CFJ-EWE-M_ML		N-0001 SUITABILITY:	ent Path:
7 OF 12	C01		A3	Dooum

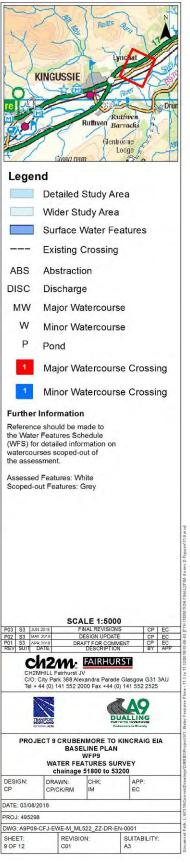


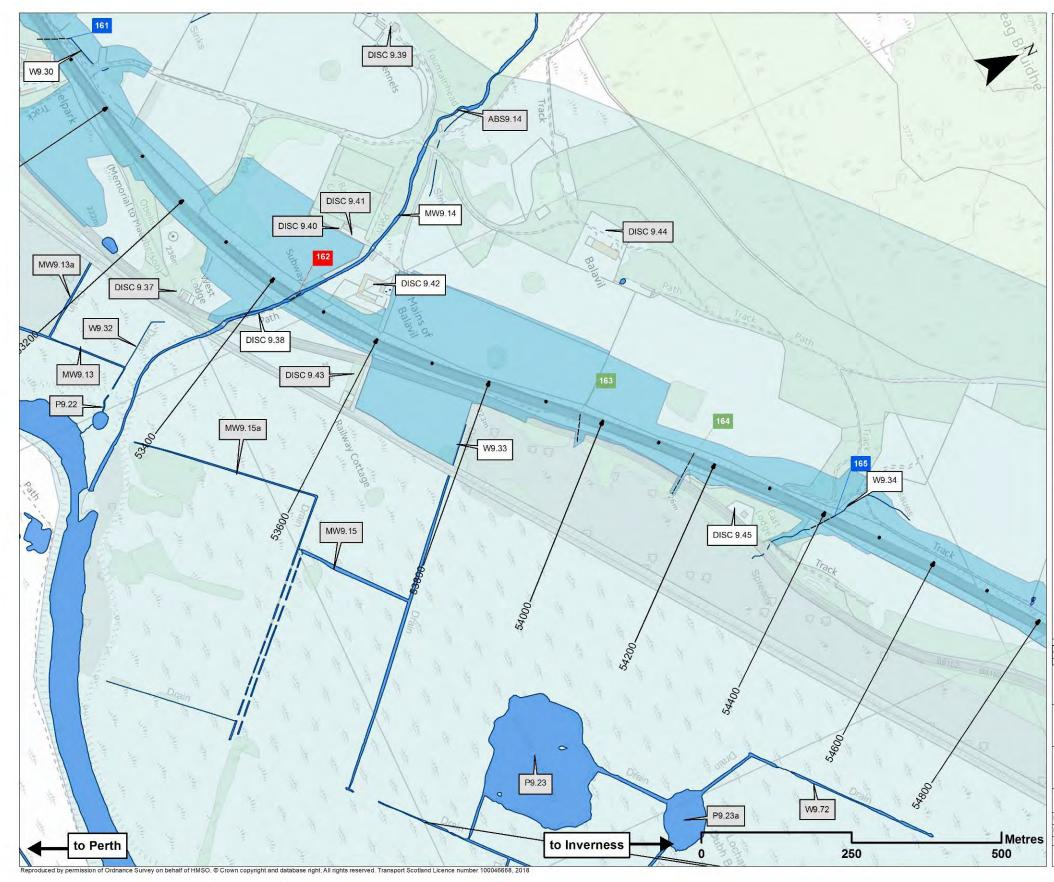




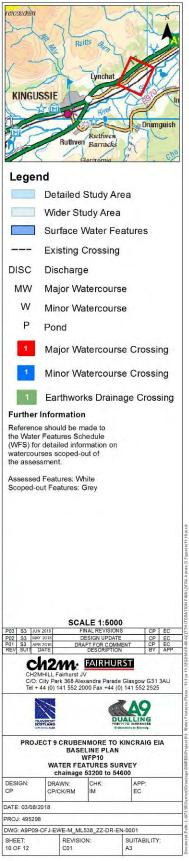


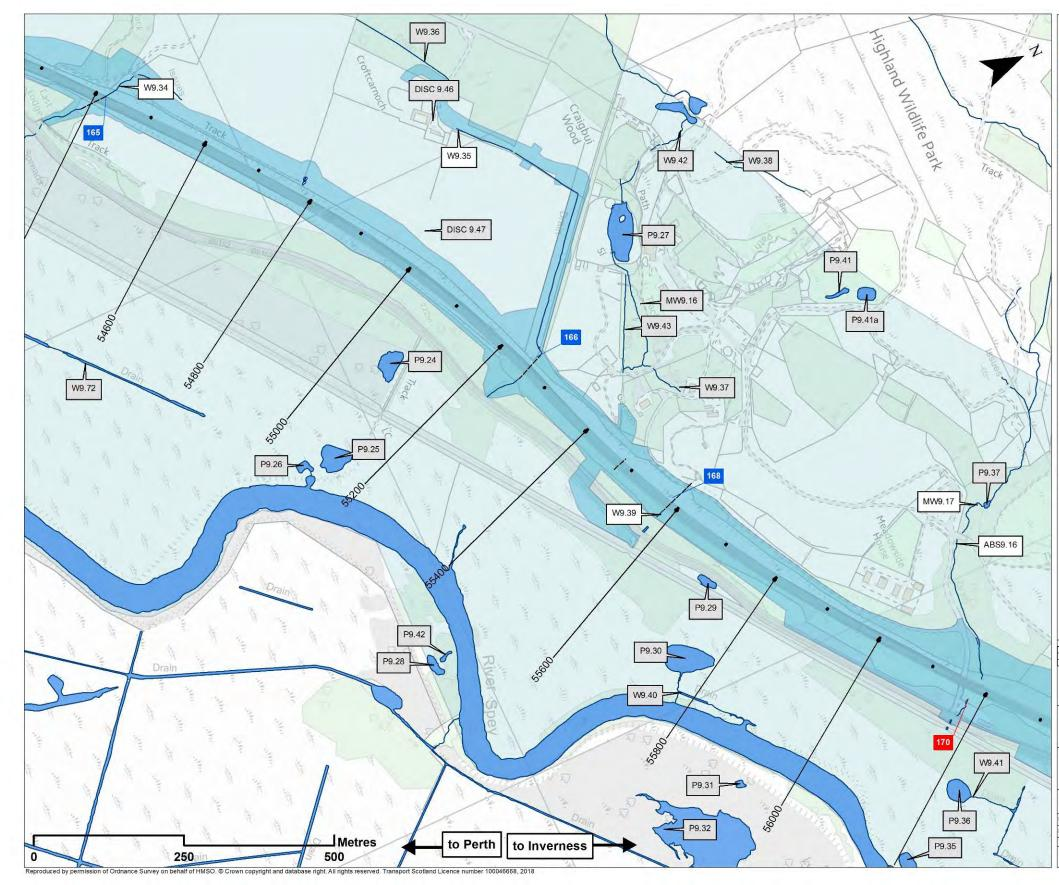




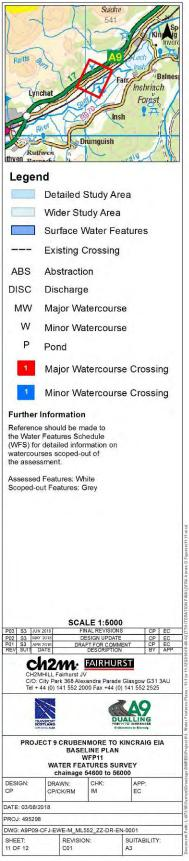


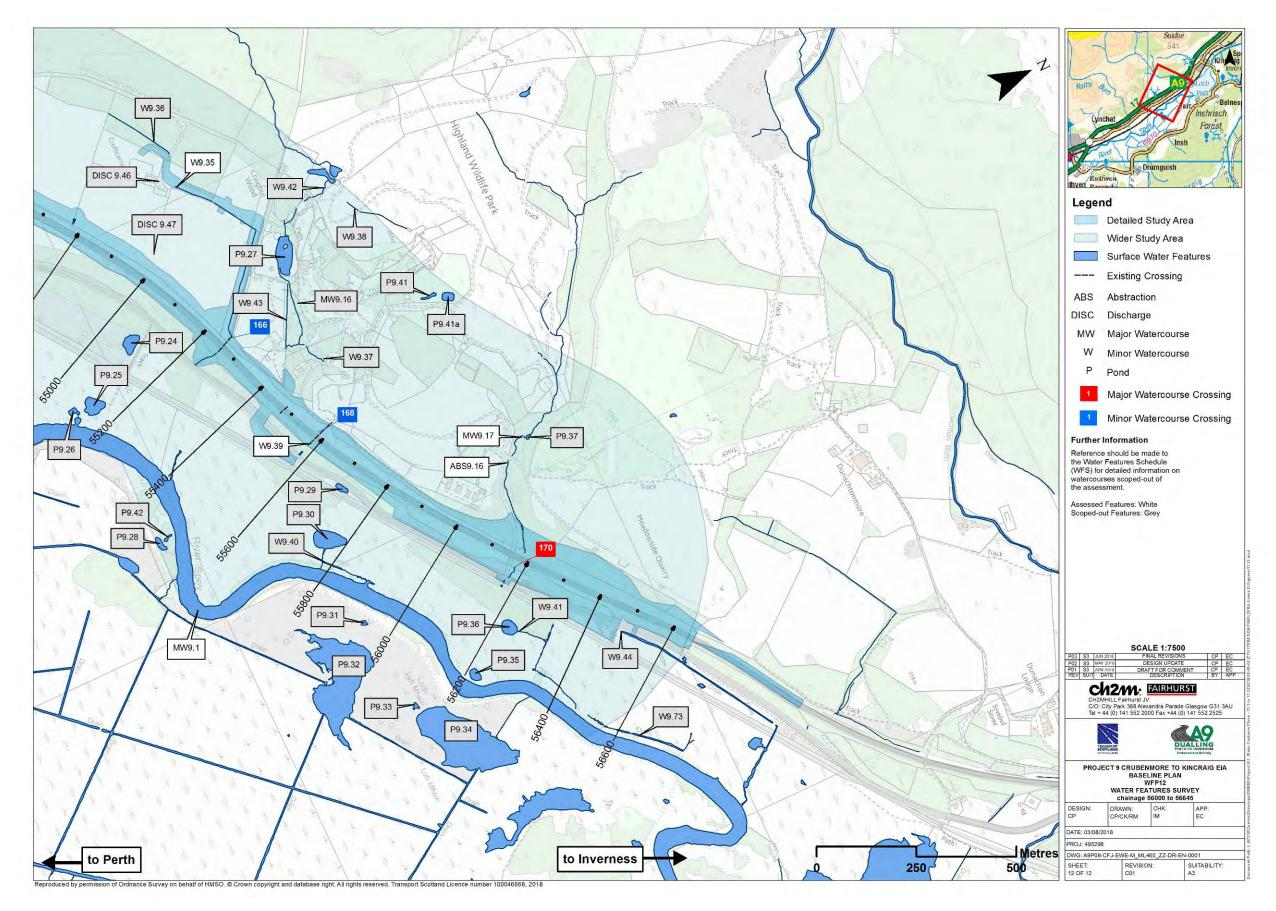








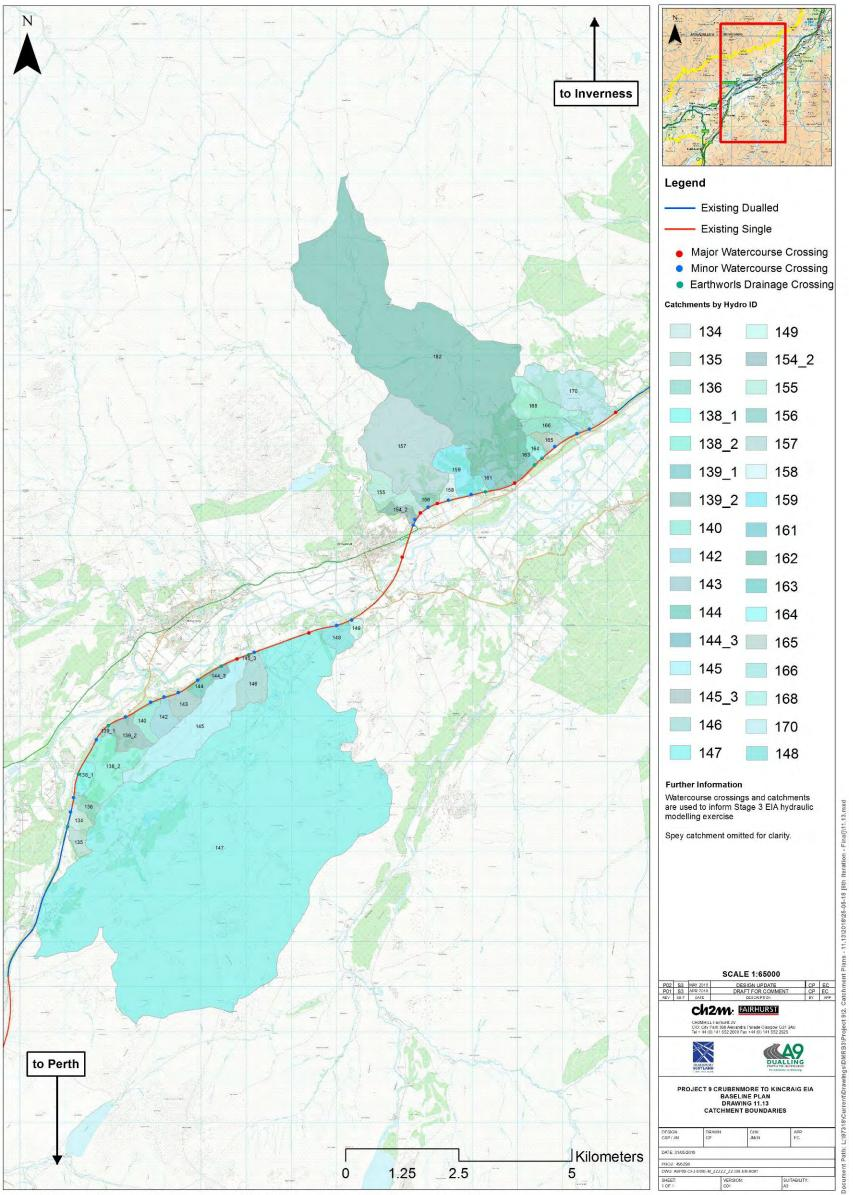






#### D.2 Catchment Plan

#### Figure CTP1

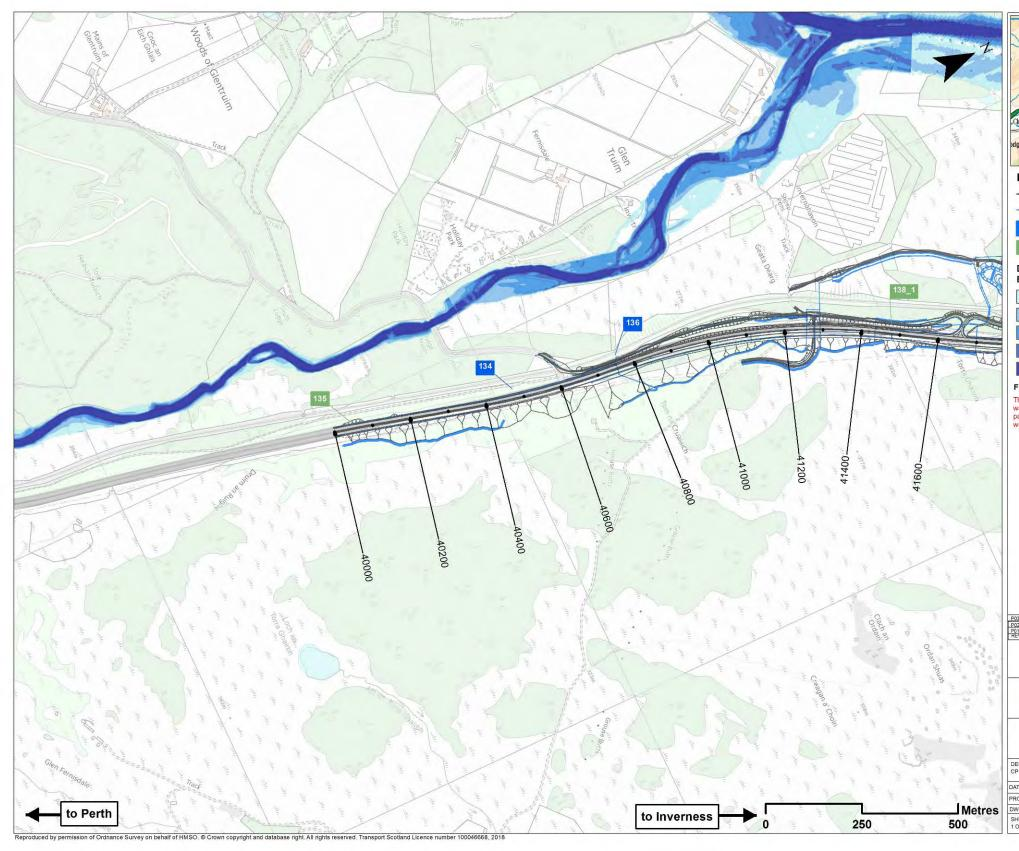


Reproduced by permission of Ordnance Survey on behalf of HMSO. © Crown copyright and database right. All rights reserved. Transport Scotland Licence number 100046668, 2018

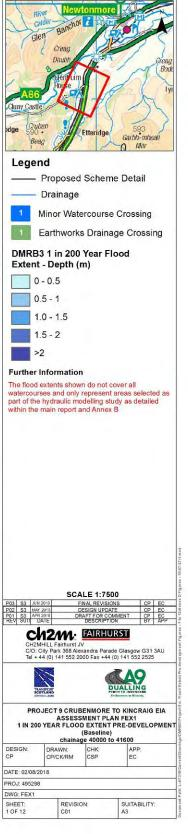


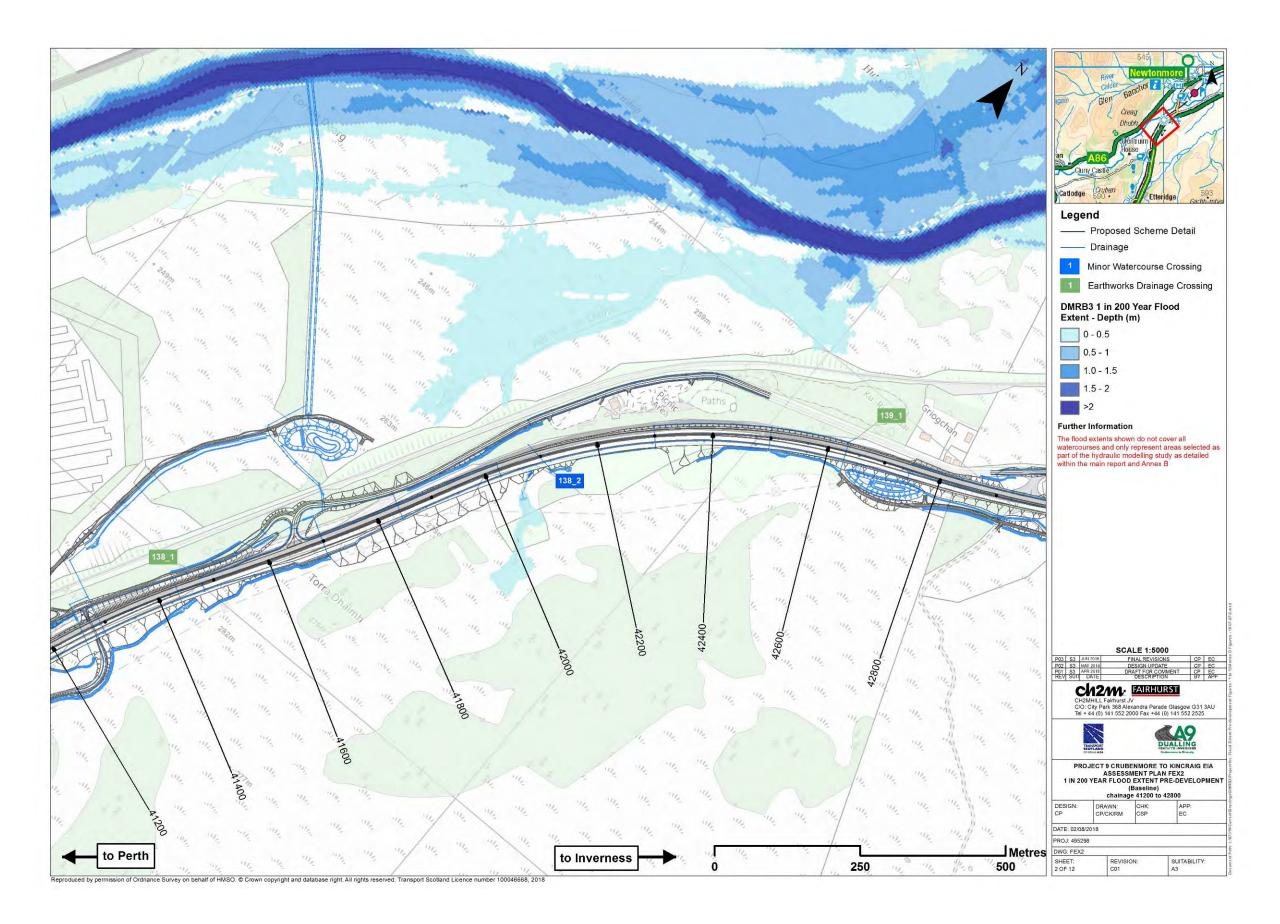
Appendix 11.3 – Annex D Page 15

## D.3 Flood Extent: Pre-development

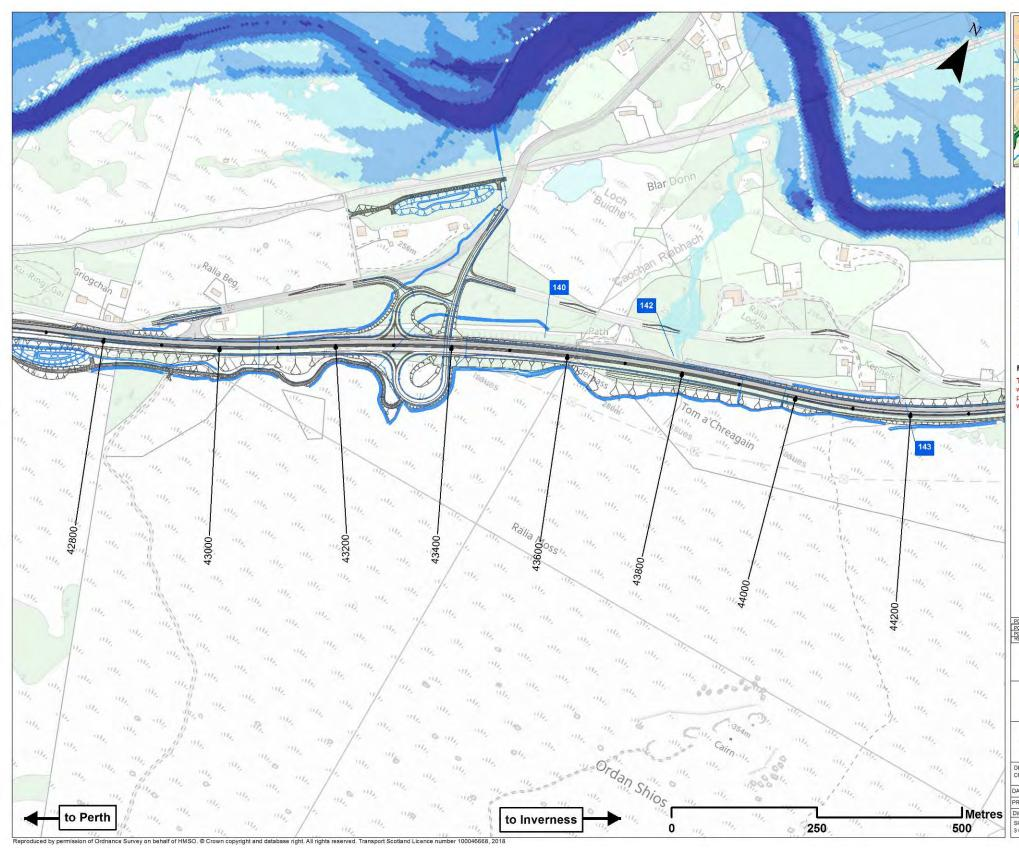




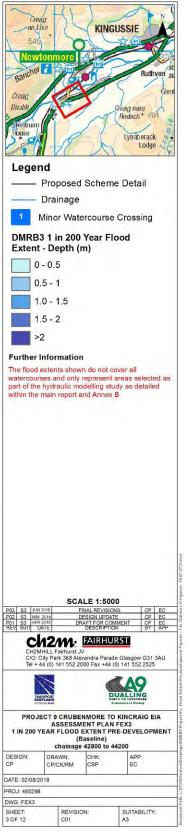


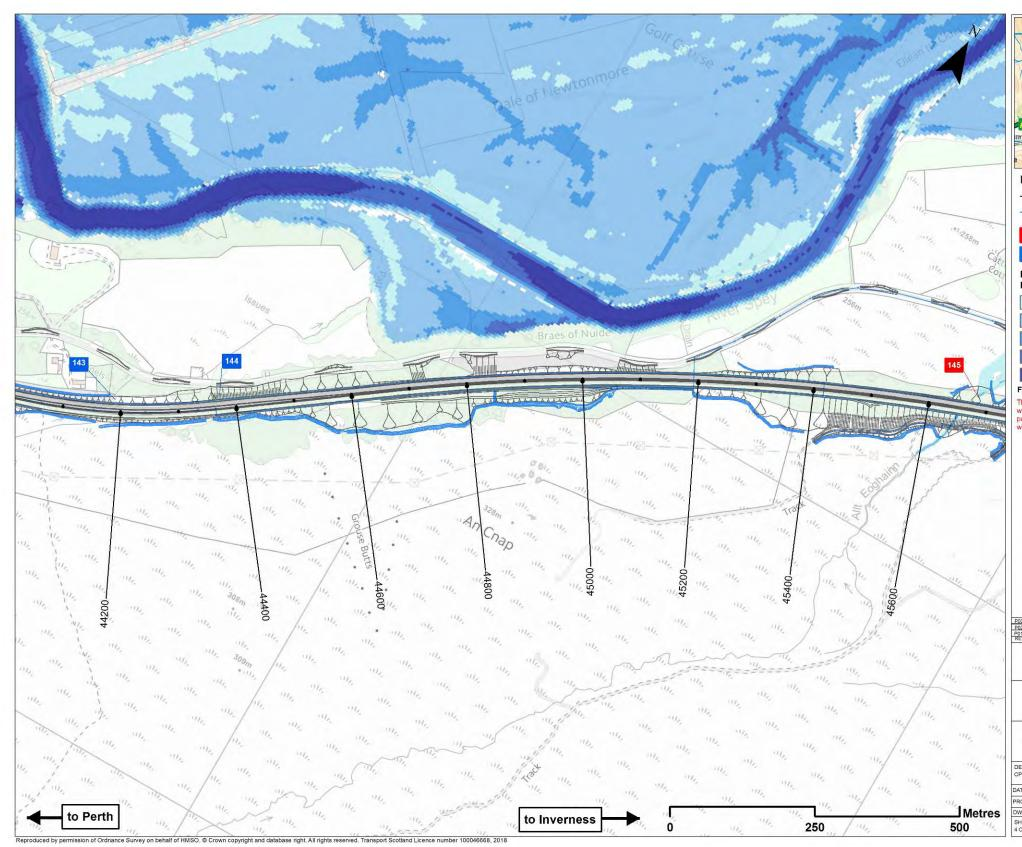




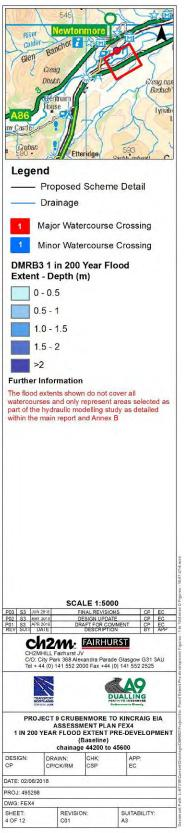


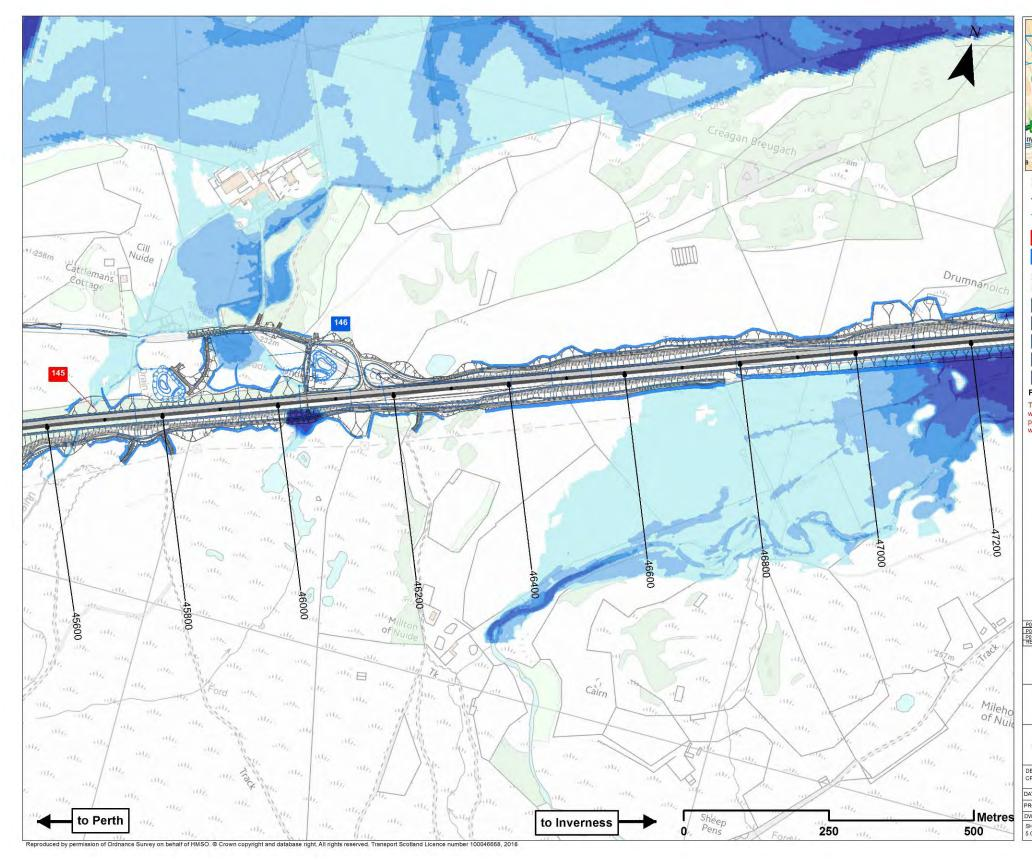




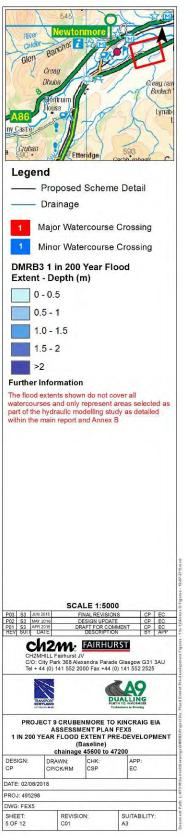


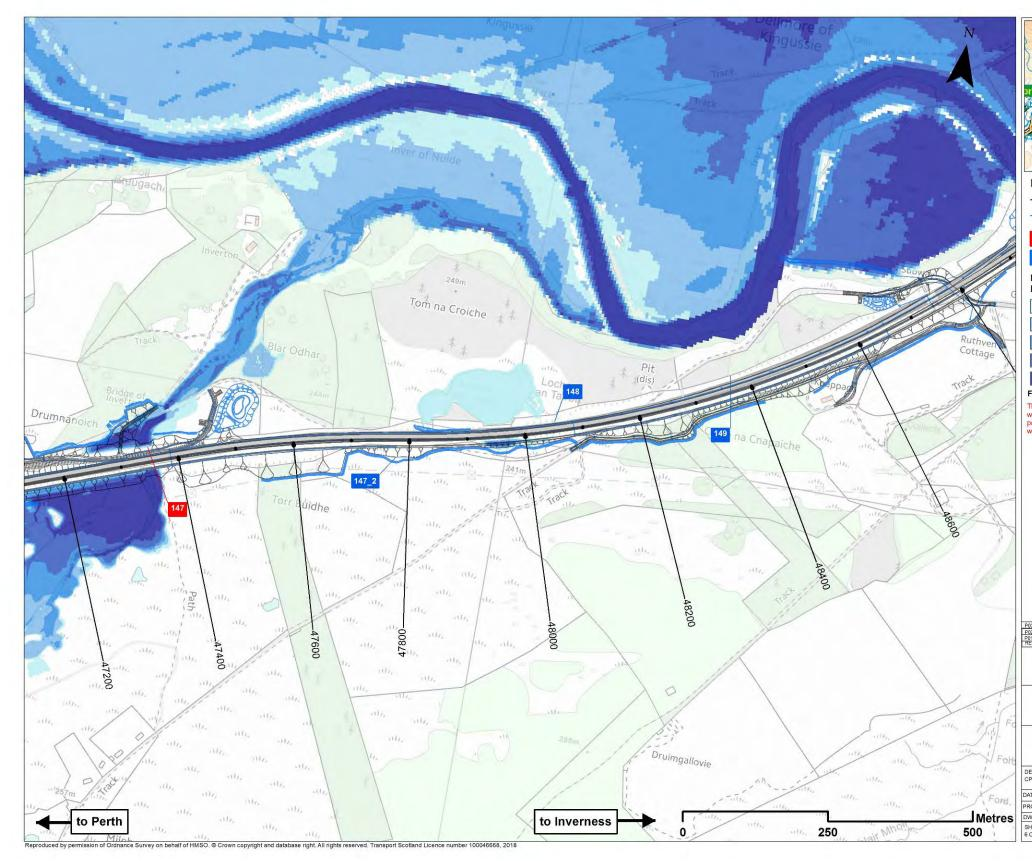




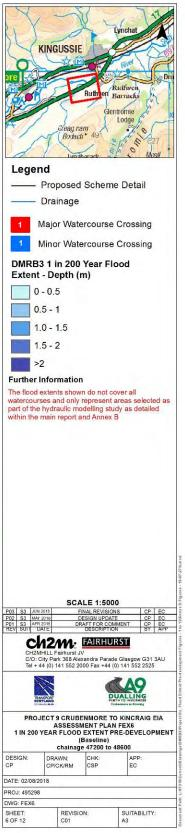


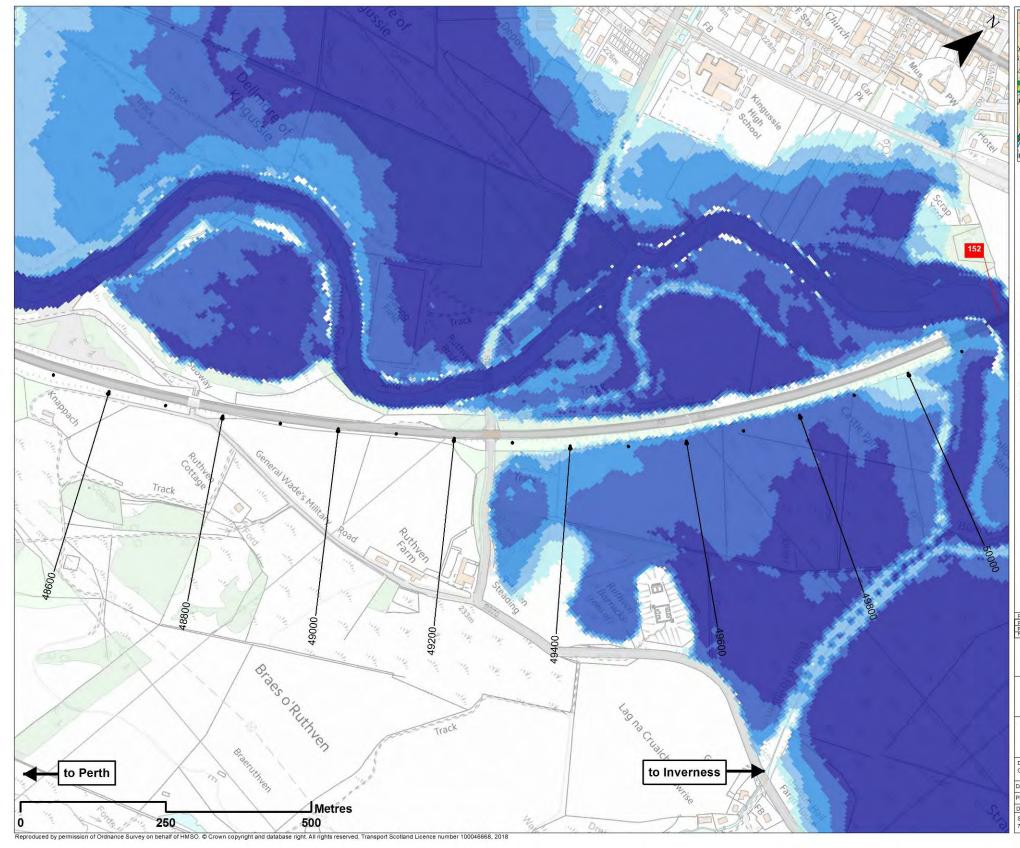




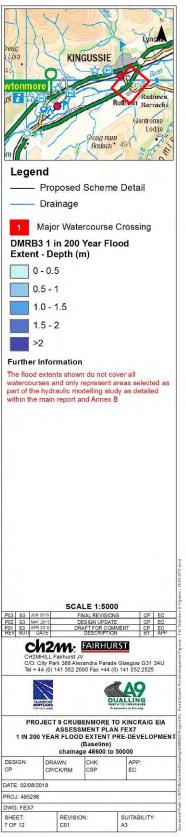


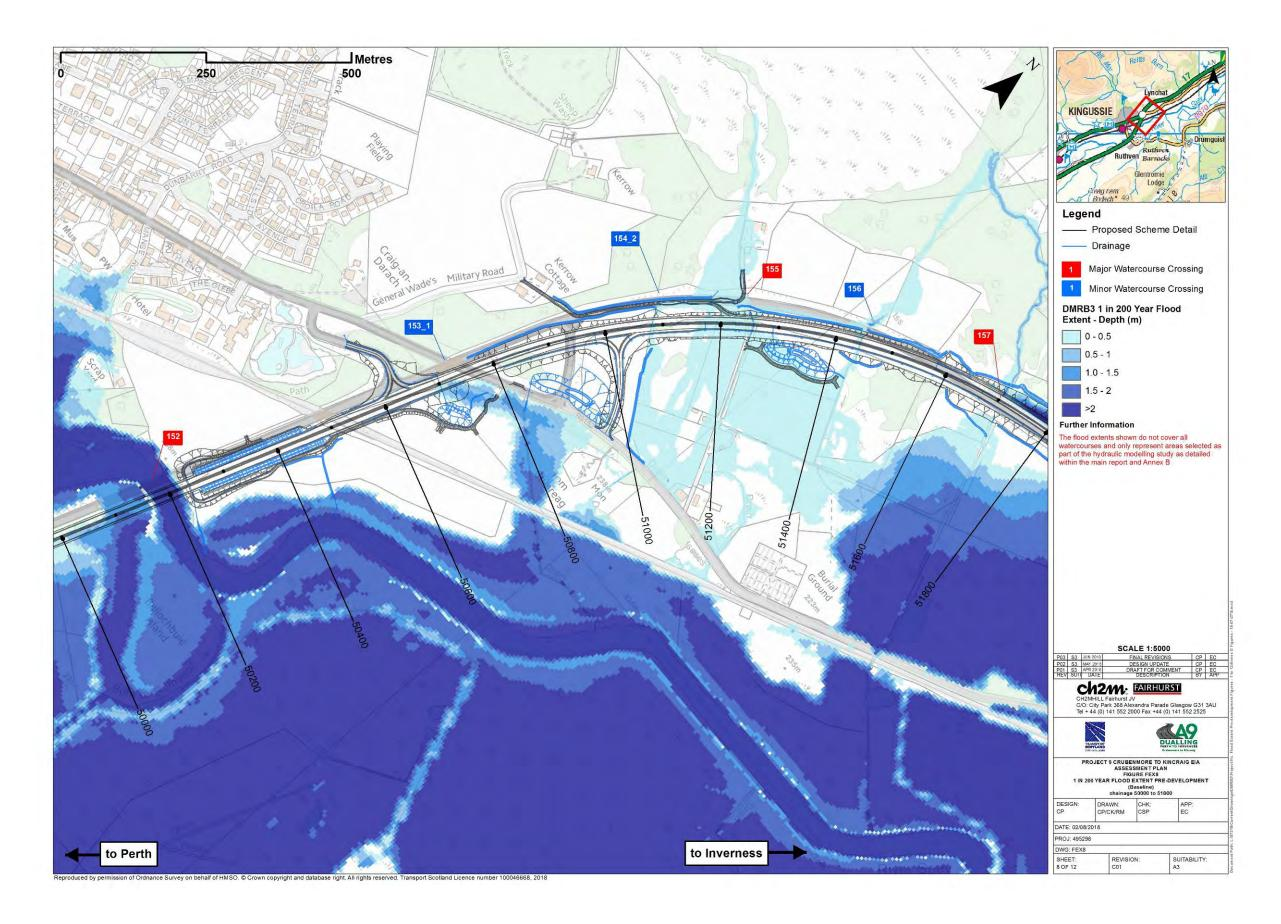




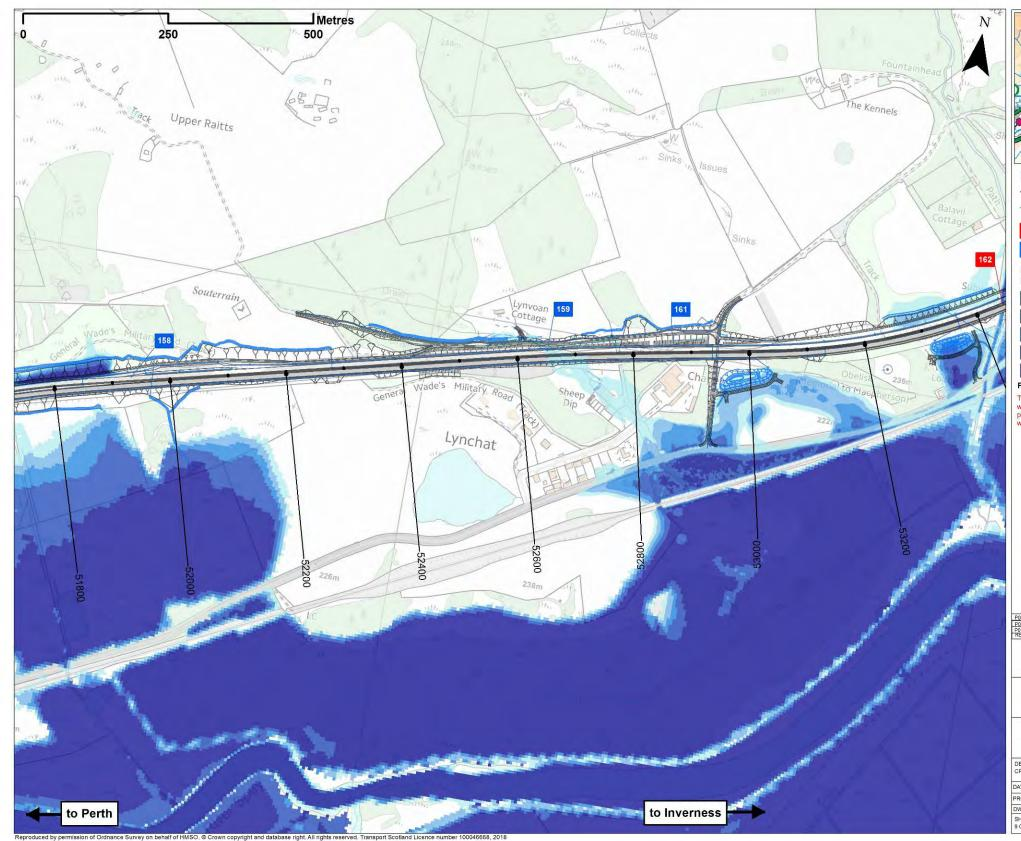




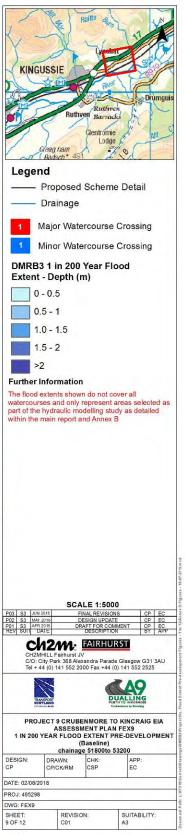


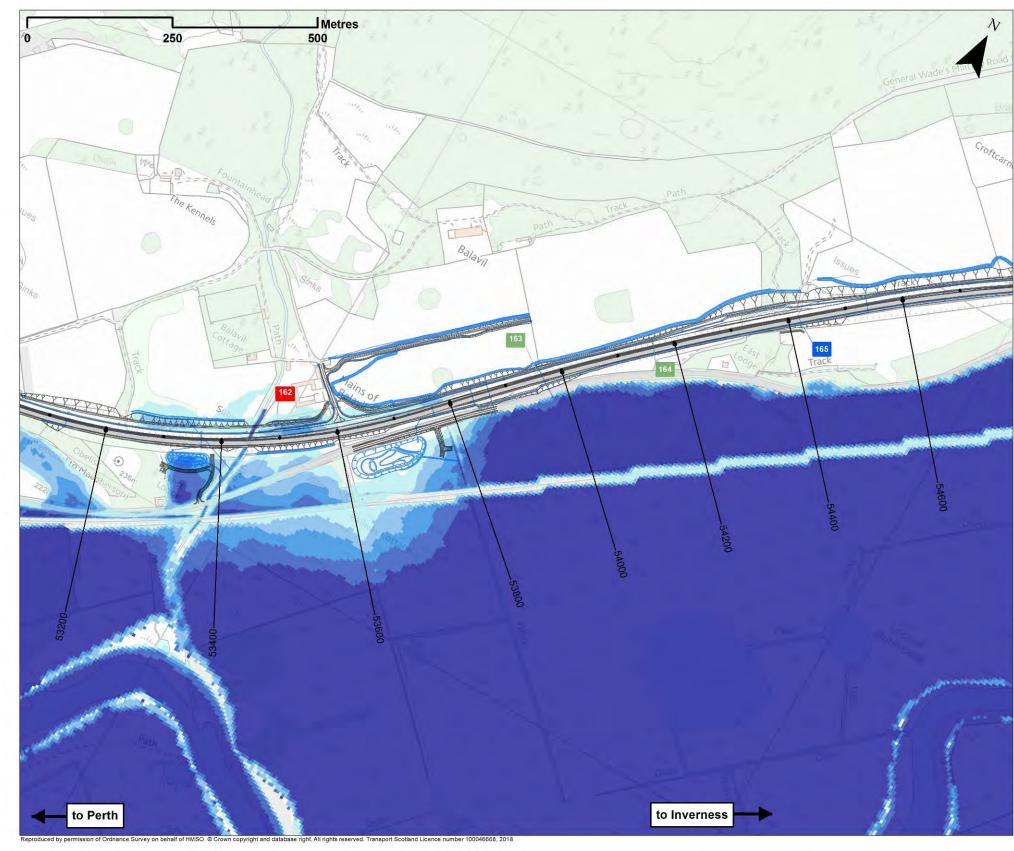




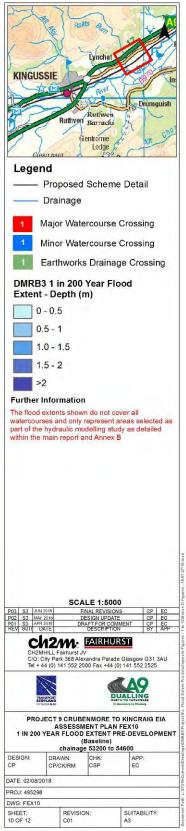


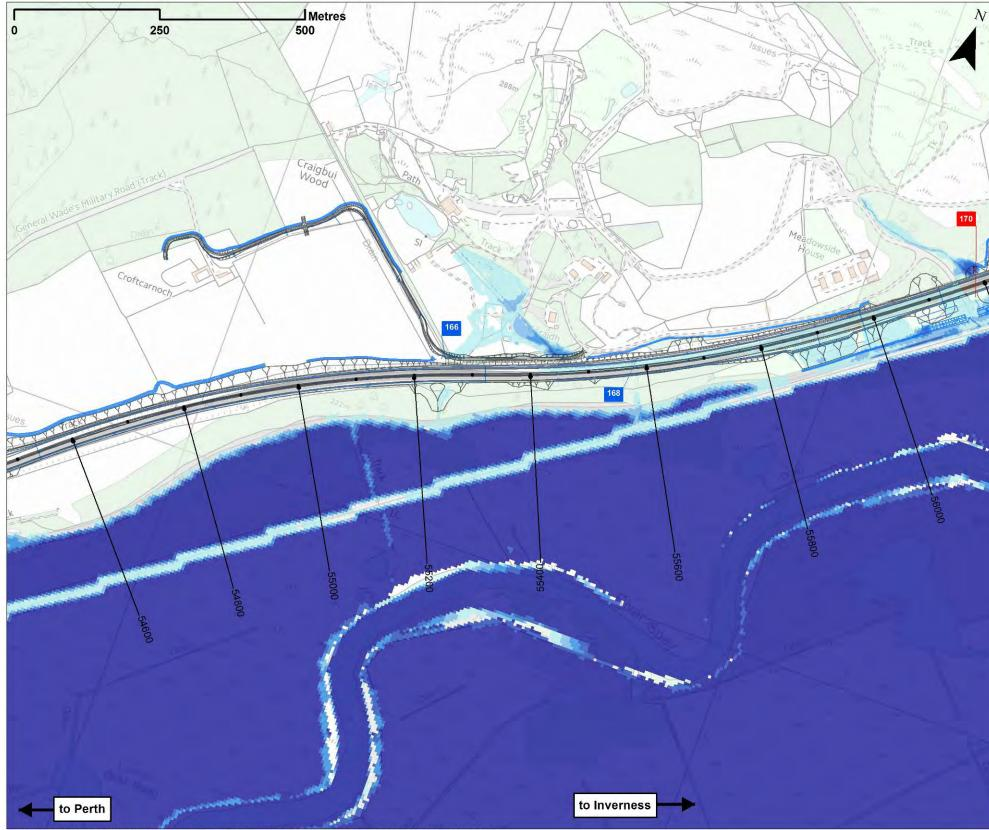








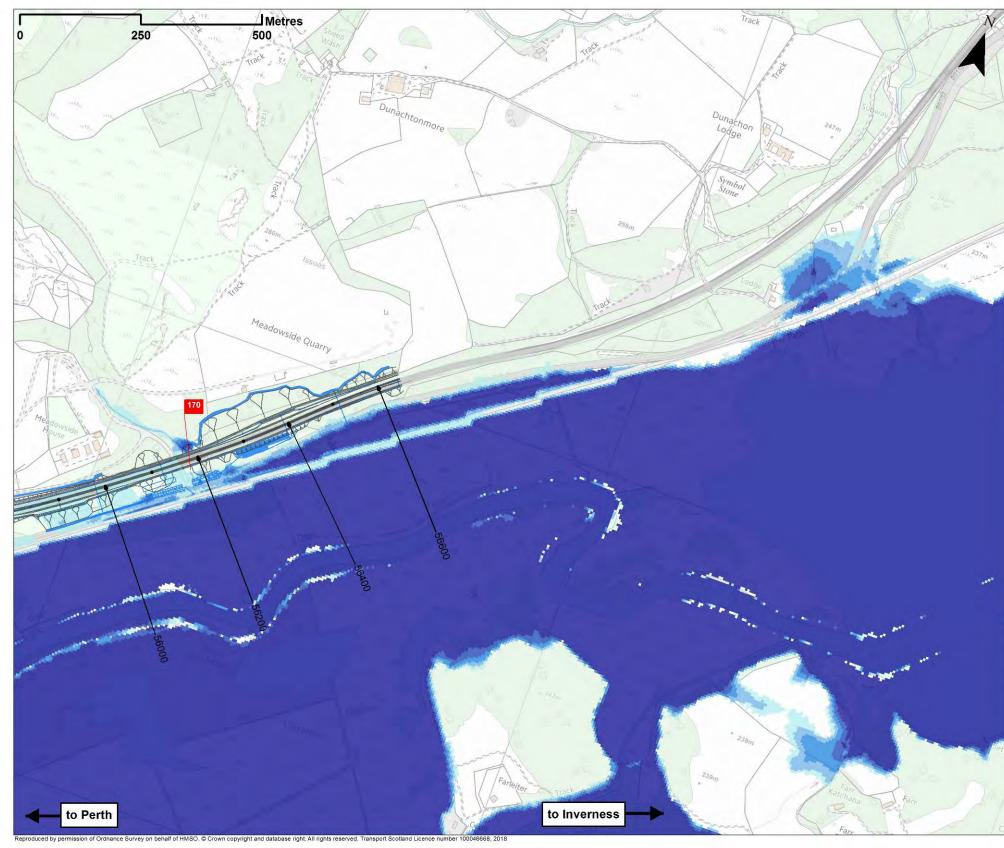




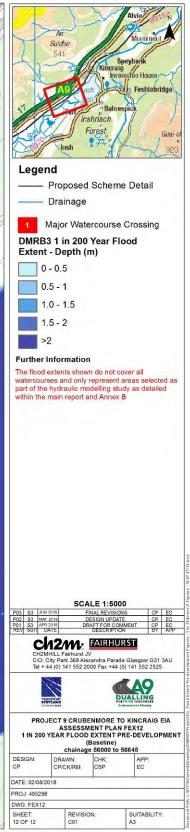




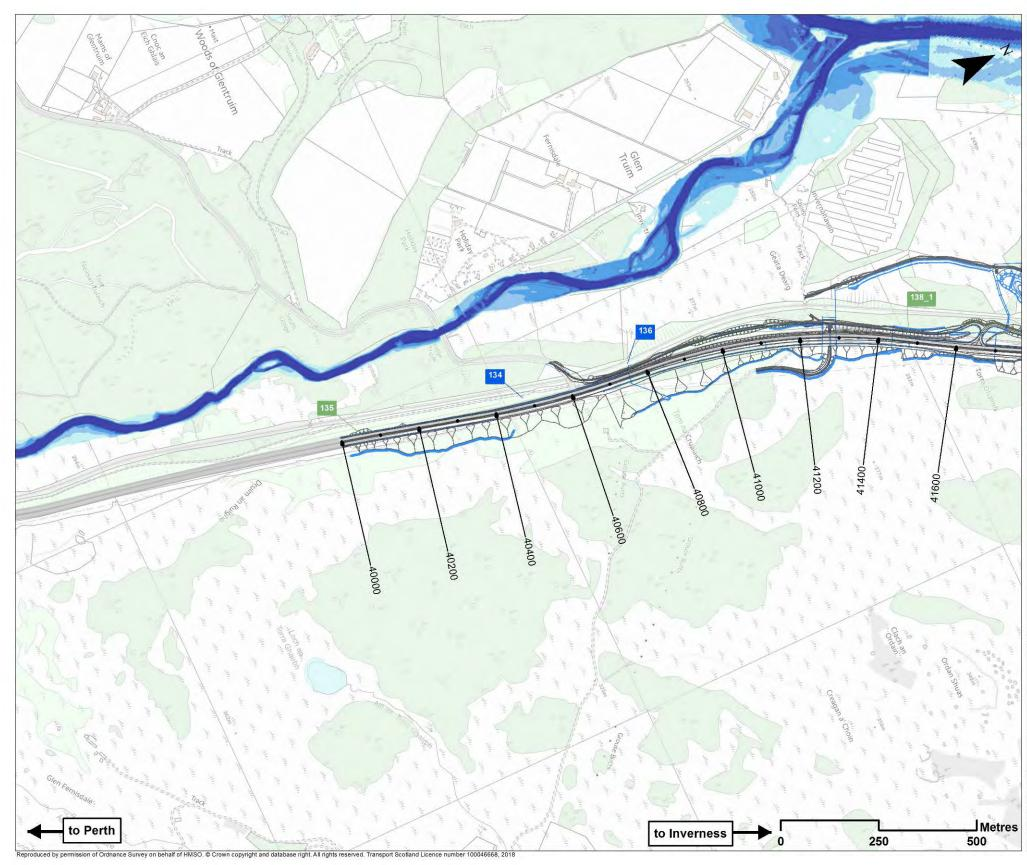
4	1		idhe 41	1		1	INICHICA STATE	
2	2	2-		1	Kinc		shie Ho	
Bun		1	A9	Loci		N	Fest	
Lynchat		A	Fart	Insi	"Bal	Inesp	ličk	
Lynchat				Fo	nest	K	)	
River	F	4	Insh			1	7	
Ruthwen	SR.	Drùmguis			1		/	
Legend								
Proposed Scheme Detail								
C	Drai	nage						
1 M	lajo	r Wate	rcours	e (	Cross	ing	4	
1 N	lino	r Wate	rcours	se (	Cross	ing	ŝ.	
DMRB3				lo	od			
Extent -	0.5		"					
	5 - 1							
	) - 1							
1.5	5 - 2	2						
>2								
Further In	for	mation						
The flood e watercourse						electe	ed as	
part of the h within the n						etaile	d	
		SCA						
P03 S3 JUN 21   P02 S3 MAY 2   P01 S3 APR 2   REV SUIT DA	810	DE	IAL REVIS	ATE		CP CP CP BY	EC EC APP	
REV SUIT DA	-	1.02	FAIRH			BY	APP	
CH2MH C/O: CI	ILL F	airhurst JV k 368 Alex	andra Par	ade	Glasgow	G31	3AU	
Tel + 44	(U) 1	41 552 200	w ⊦ax +4	4 (0)	141 002	2525		
TRAN	CORT		(	DU		G		
PRO	ECT	9 CRUBEN	MORE TO MENT PL	D KII	NCRAIG	EIA	_	
1 IN 200	YEAR	FIGU FLOOD E	RE FEX11		DEVELO	PMEN	т	
DESIGN:	DRA	chainage !	CHK:	5600	0 APF	<u>.</u>		
CP	CP/C	CK/RM	CSP		EC			
DATE: 02/08/201 PROJ: 495298	18		-				_	
DWG: FEX11								
SHEET: 11 OF 12		REVISIO C01	N:		SUITAE A3	BILITY	1	
				_				



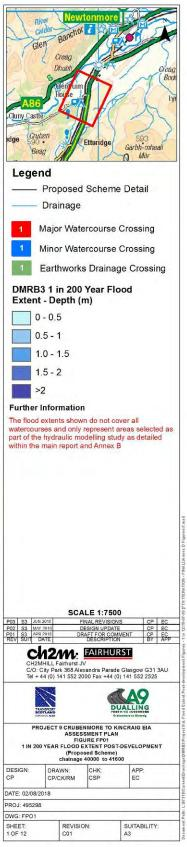




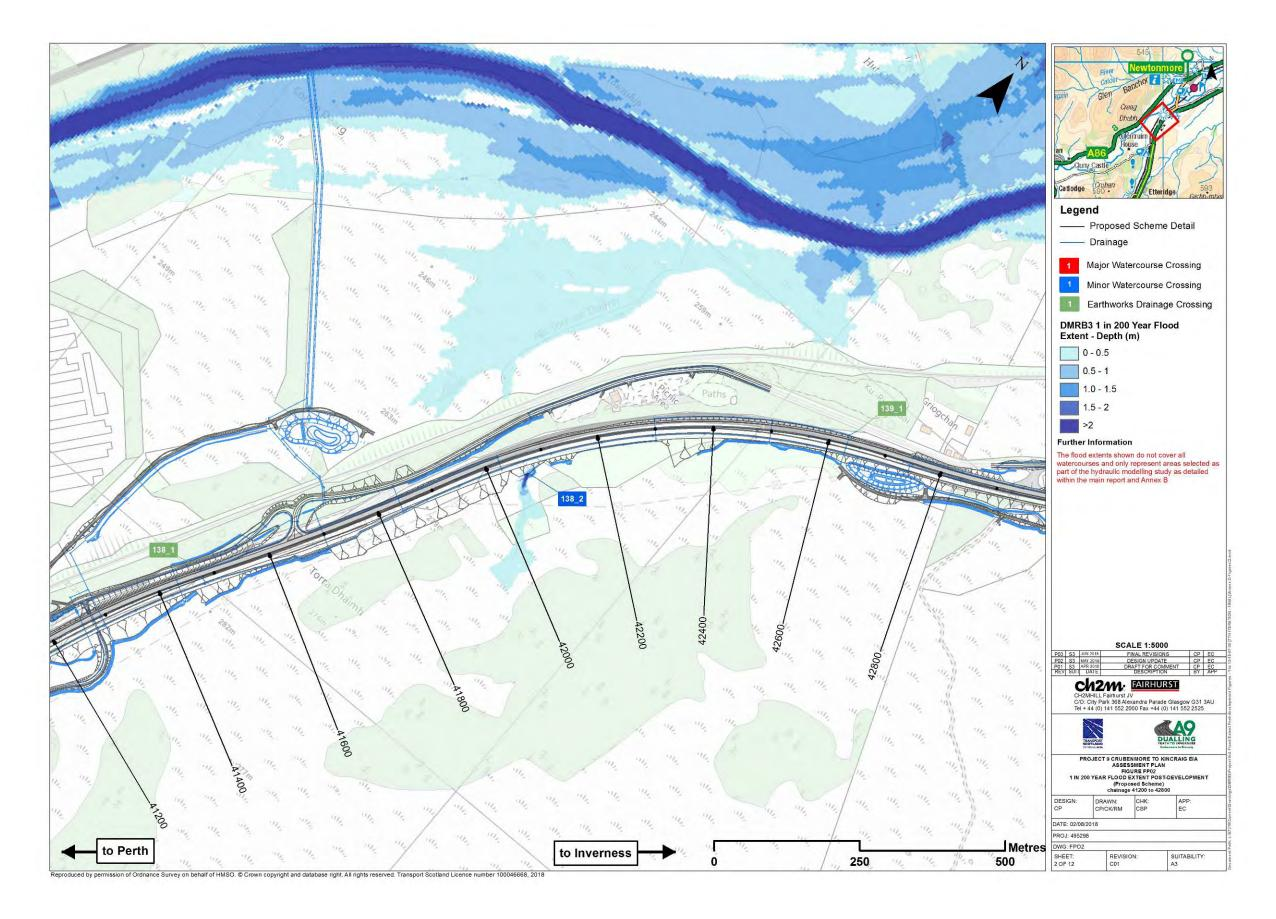
## D.4 Flood Extent: Post-development



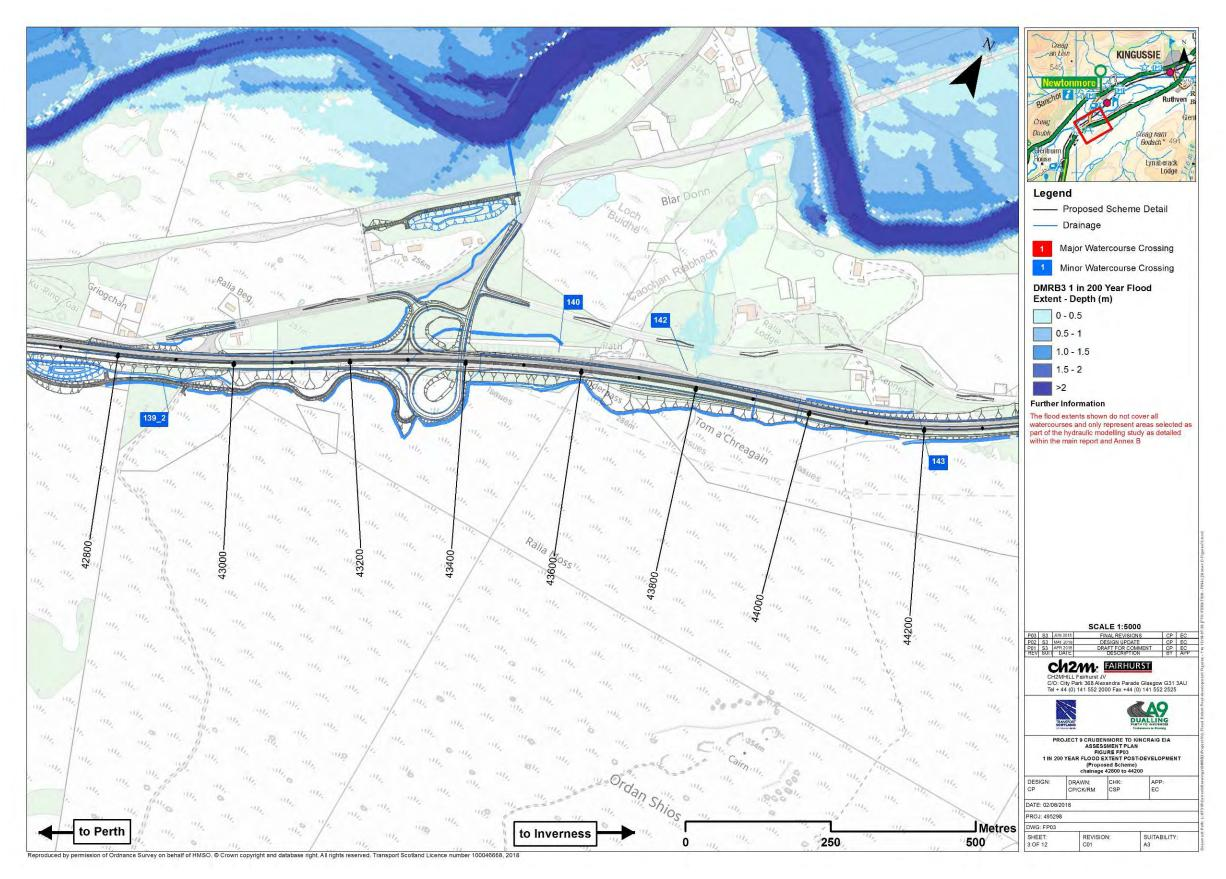




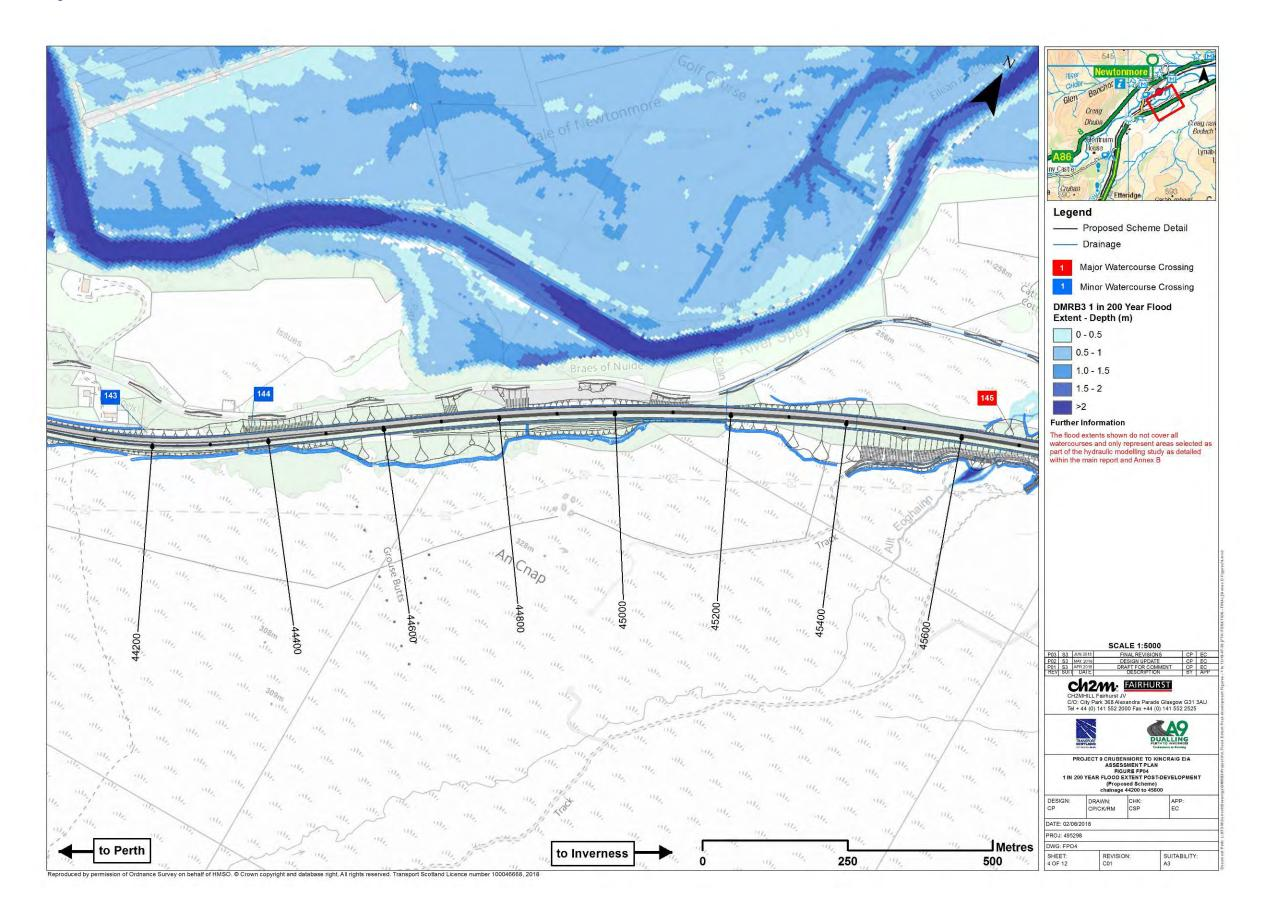
Appendix 11.3 – Annex D Page 28



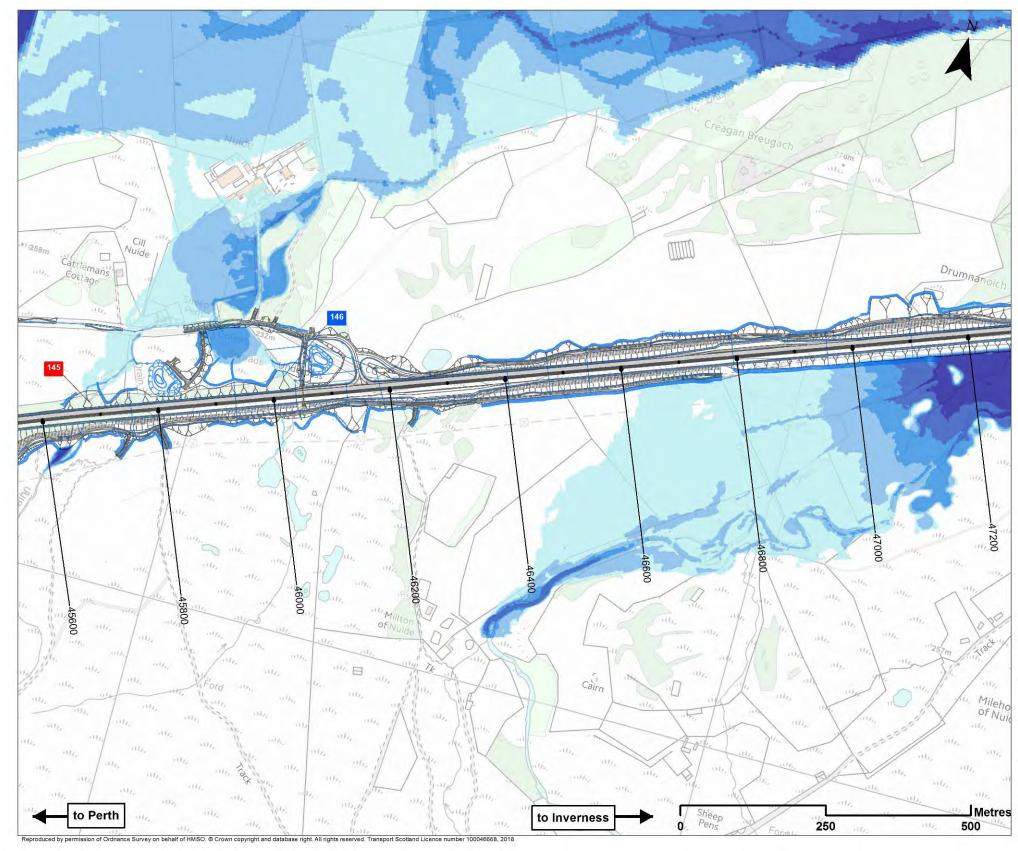




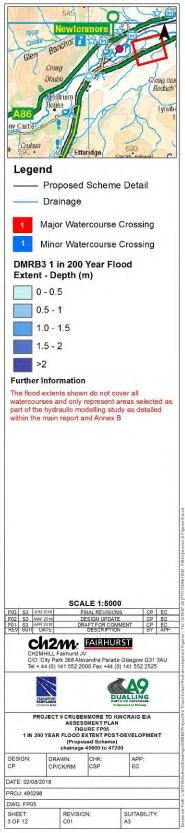


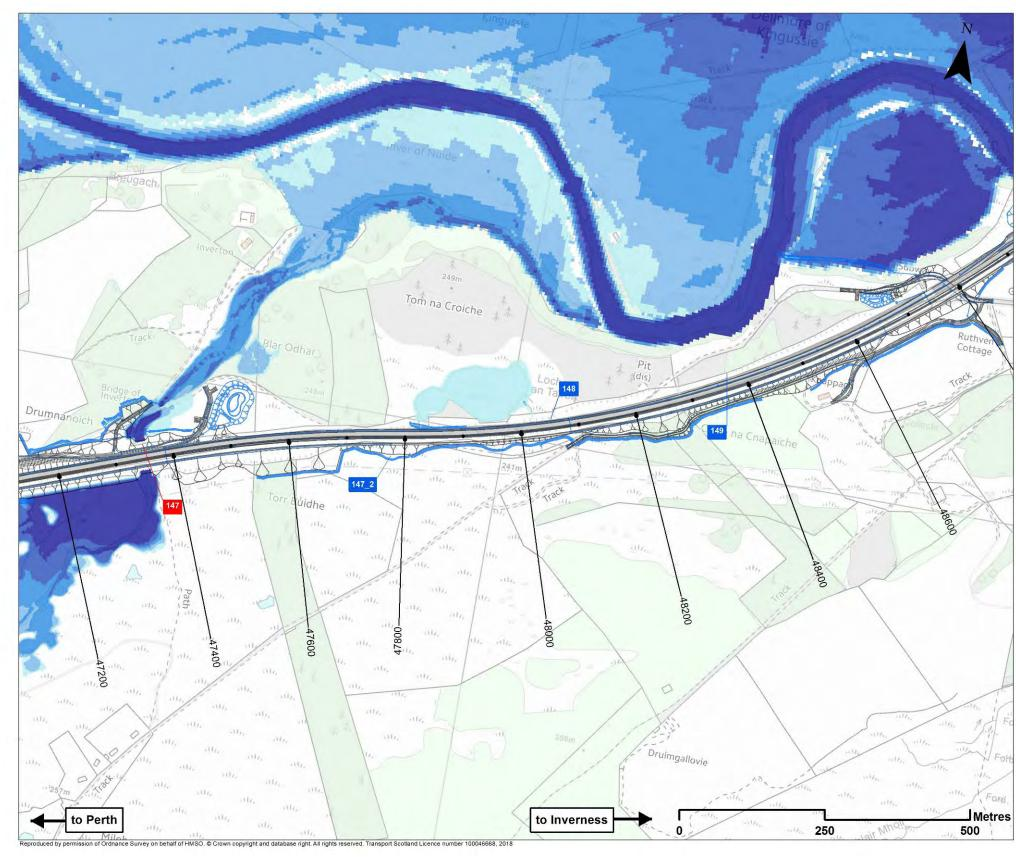




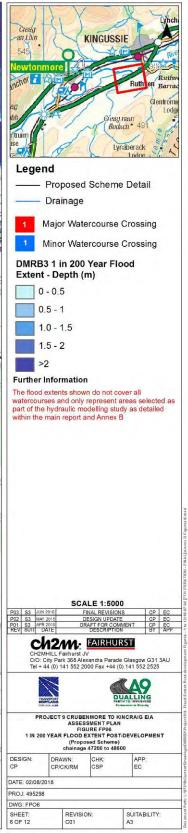


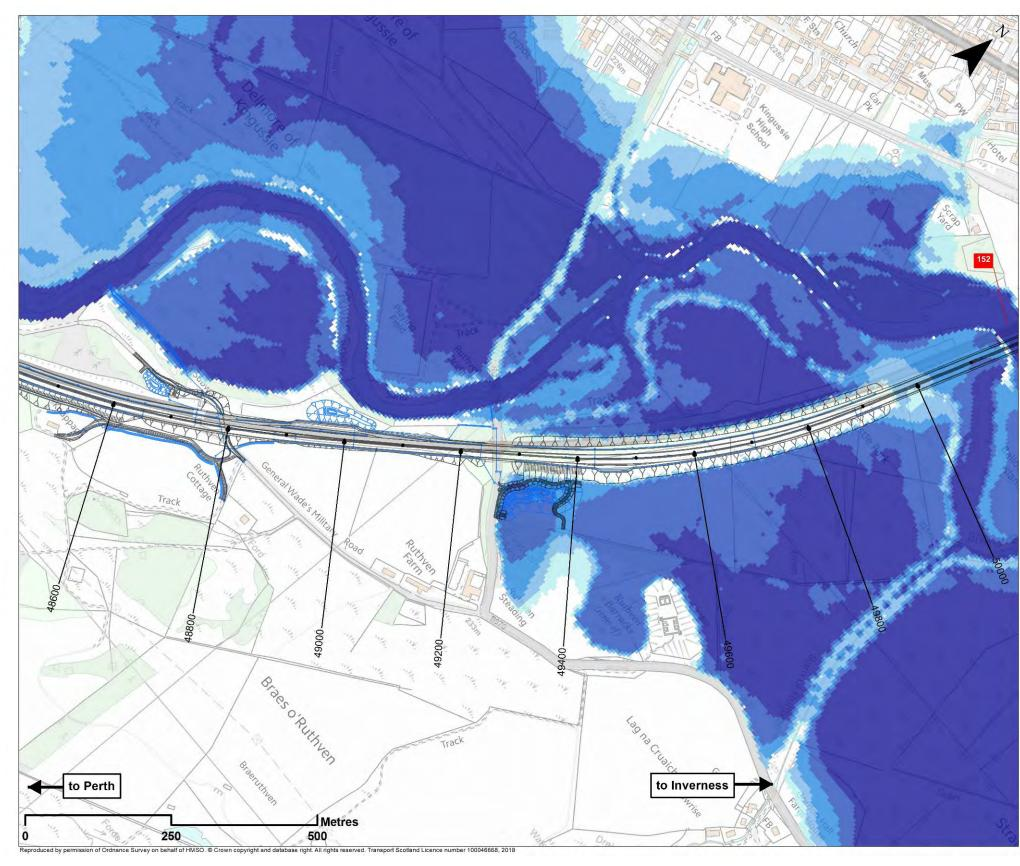




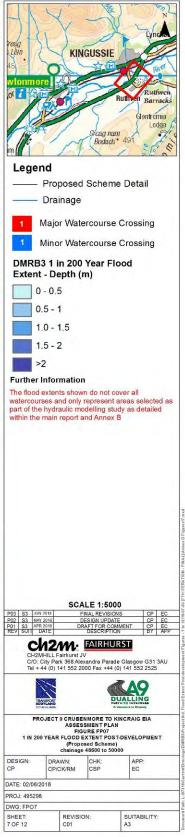


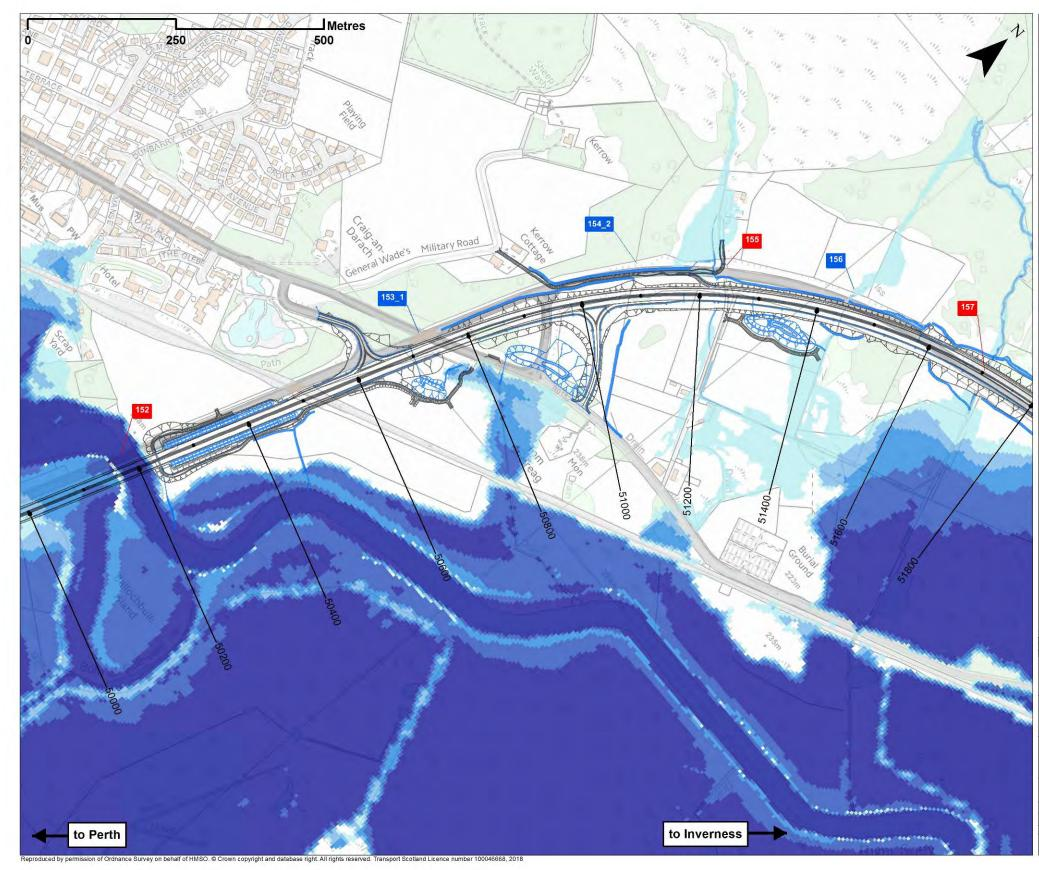






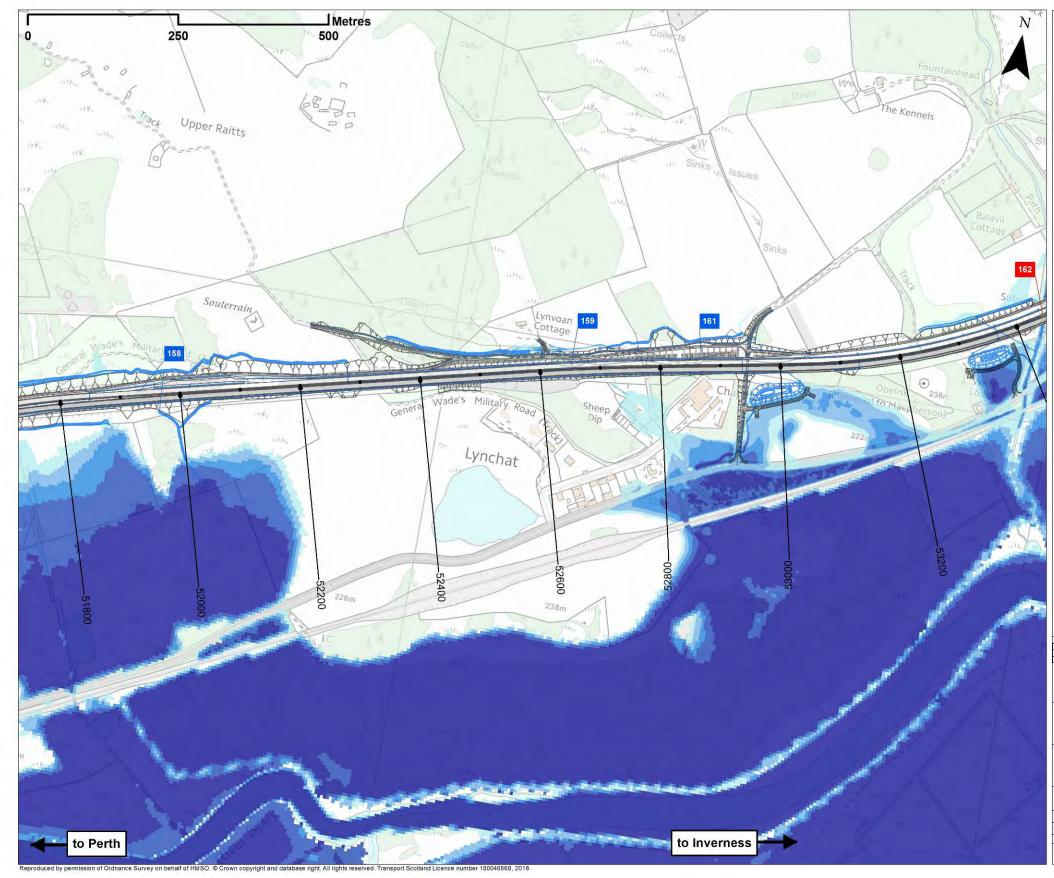




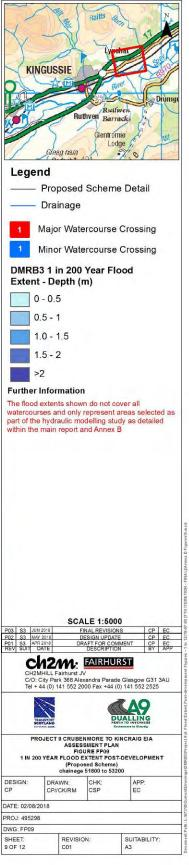


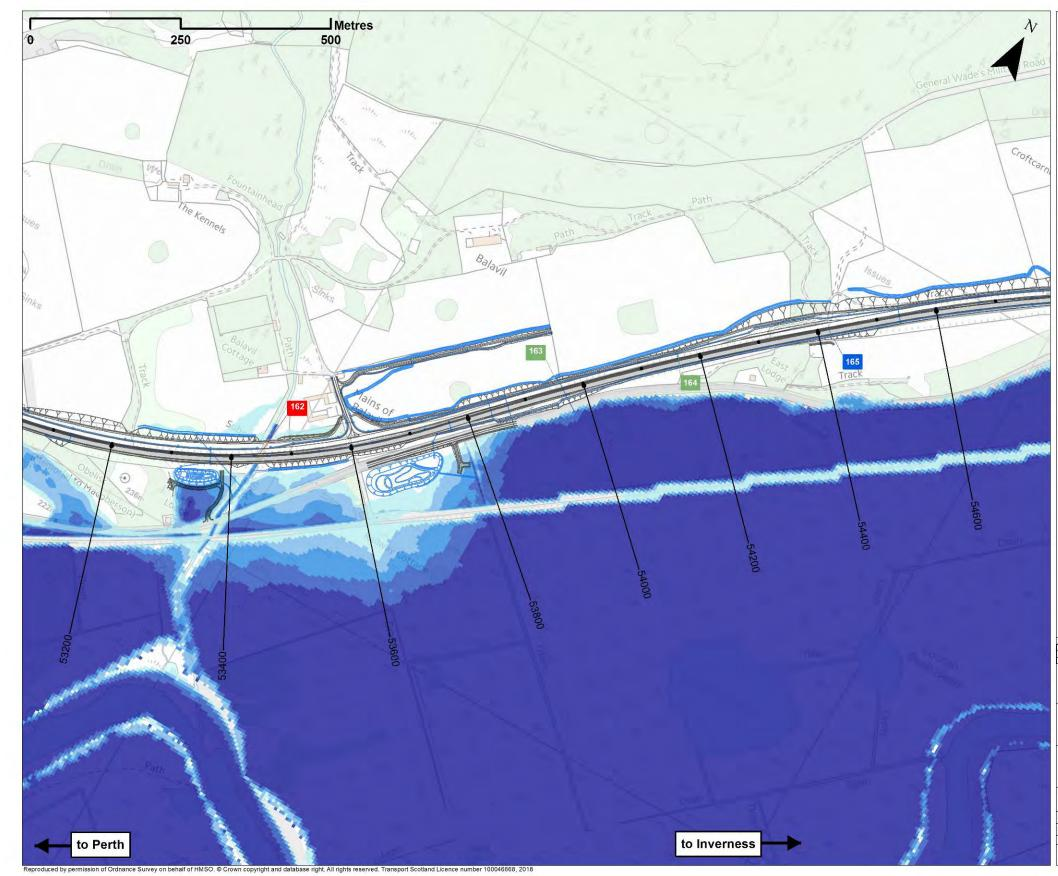


Legend P D D M D MRB3 Extent - 0 0.5 1.0 0.5 1.0 1.5 22 Further In The flood ex watercourse	Ruthve ag nam ndtath 491 roposed rainage ajor Wate inor Wate 1 in 200 Y Depth (n 0.5 - 1 - 1.5 - 2 formation tents shown s and only n ydraulic mos	rcourse ( rcourse ( Year Flo 1) do not cor epresent a felling stud	P Detail Crossing Crossing rod
	SCAL	E 1:5000	
P03 S3 JUN 20 P02 S3 MAY 20	18 DE	IAL REVISIONS	CP EC
P01 S3 APR 20 REV SUIT DAT	100000000000000000000000000000000000000	TFT FOR COMM DESCRIPTION	AENT CP EC BY APP
CH2MHI C/O: City	LL Fairhurst JV	FAIRHUR andra Parade 10 Fax +44 (0)	
CIO. City Park 388 Alexandra Parade Glasgow G31 3AU Tel + 44 (0) 141 552 2000 Fax +44 (0) 141 552 2525			
PROJ	ECT 9 CRUBEN	MORE TO KI	NCRAIG EIA
PROJECT 9 CRUBENMORE TO KINCRAIG EIA ASSESSMENT PLAN FIGURE FP03   1 IN 200 YEAR FLOOD EXTENT POST-DEVELOPMENT (Proposed Scheme) chainage 50000 to 51800   DESIGN: DRAWN: CP CHK: APP: CSP   DRAWN: CHK: CSP EC   DATE: 02/08/2018 PROU: 45298 V V			
DESIGN: DRAWN: CHK: APP: CP CP/CK/RM CSP EC			
DATE: 02/08/201	8		
PROJ: 495298			
DWG: FPO8 SHEET:	REVISIO	N:	SUITABILITY:

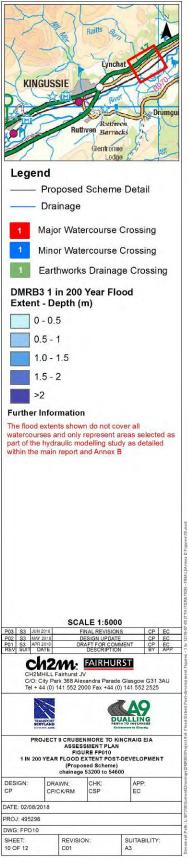


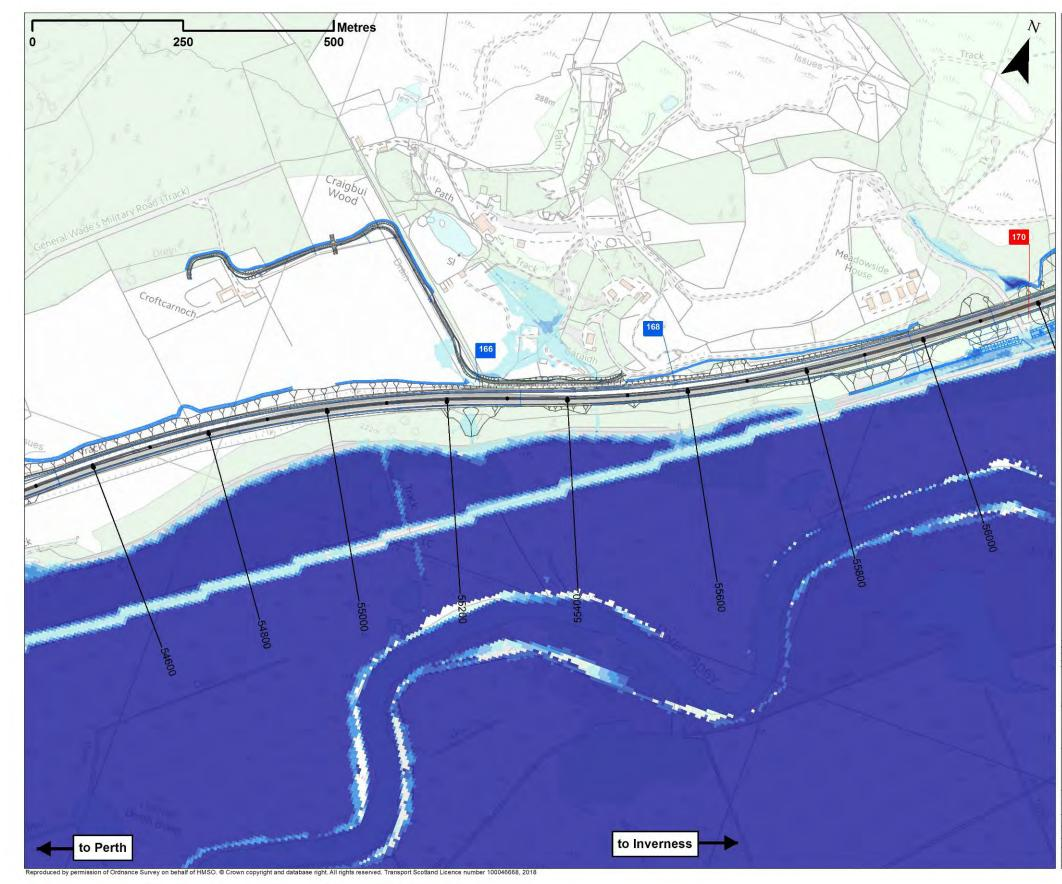




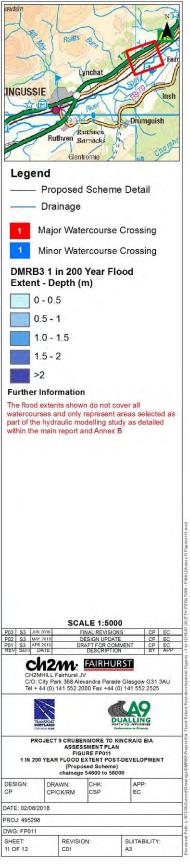


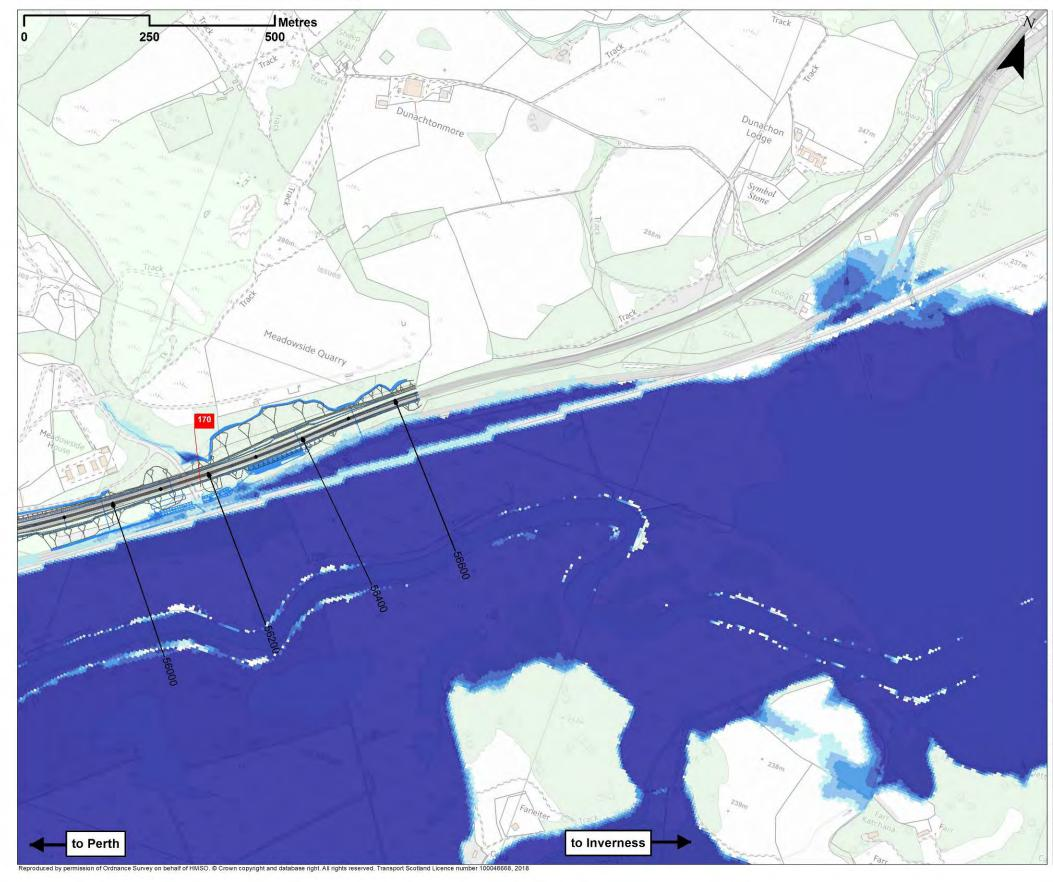




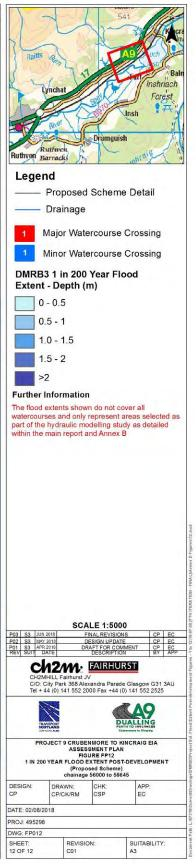




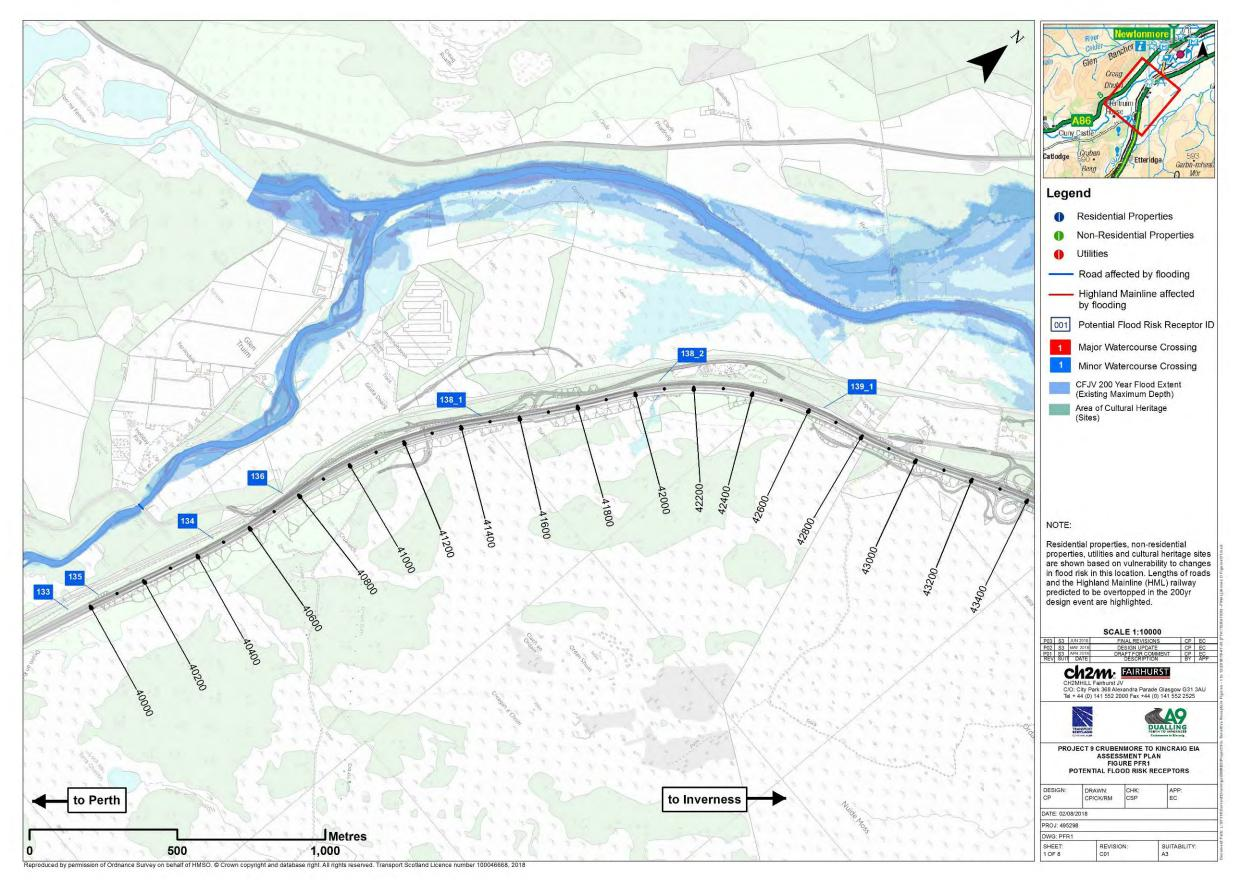




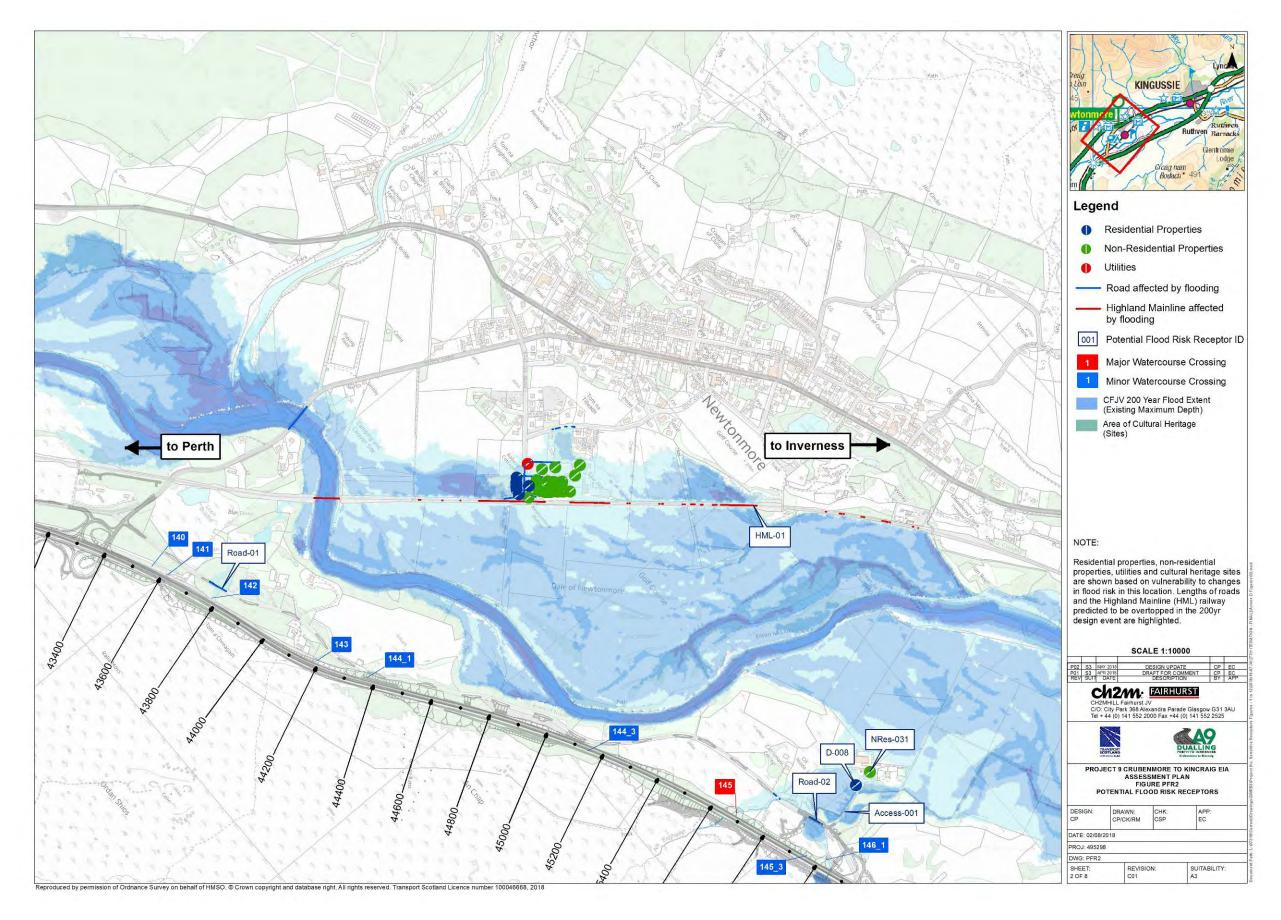




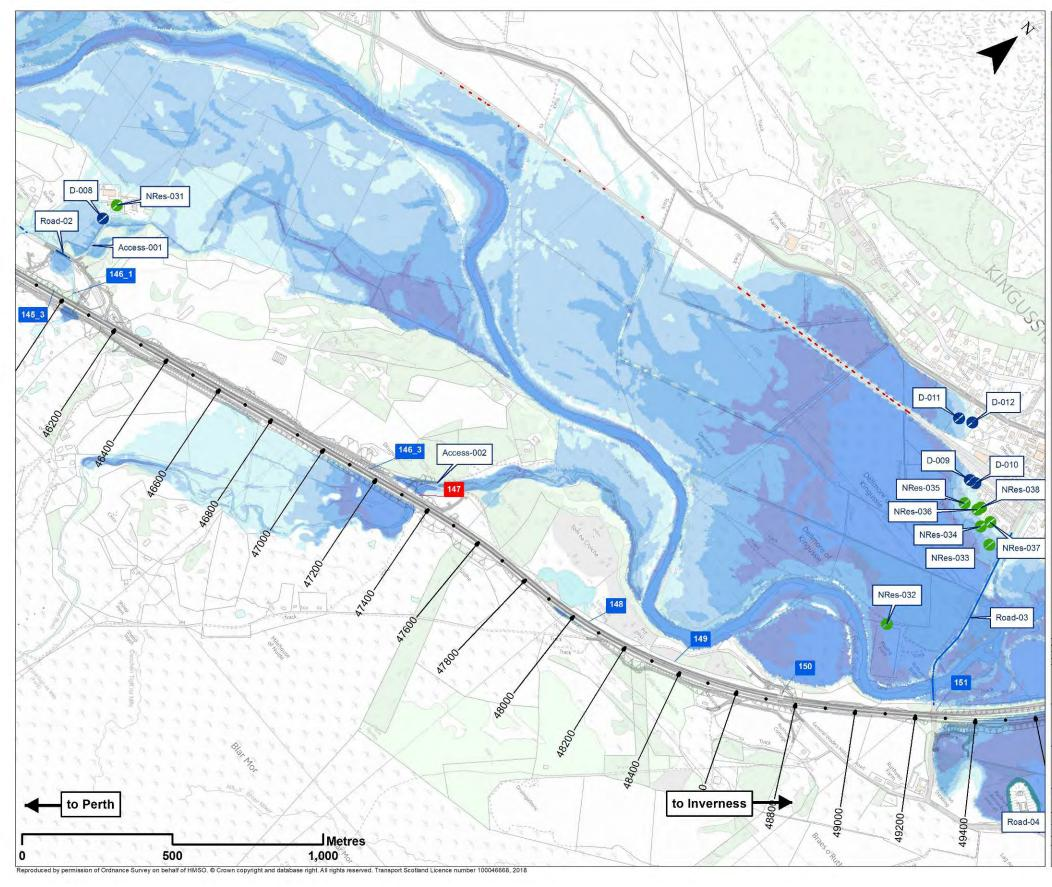
# D.5 Potential Flood Risk Receptors



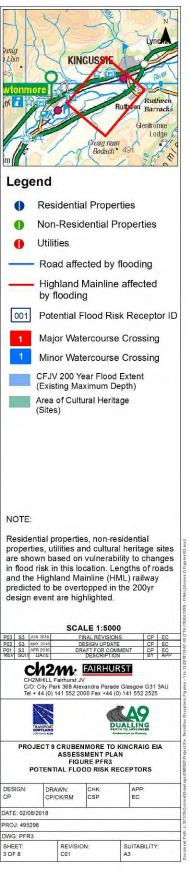


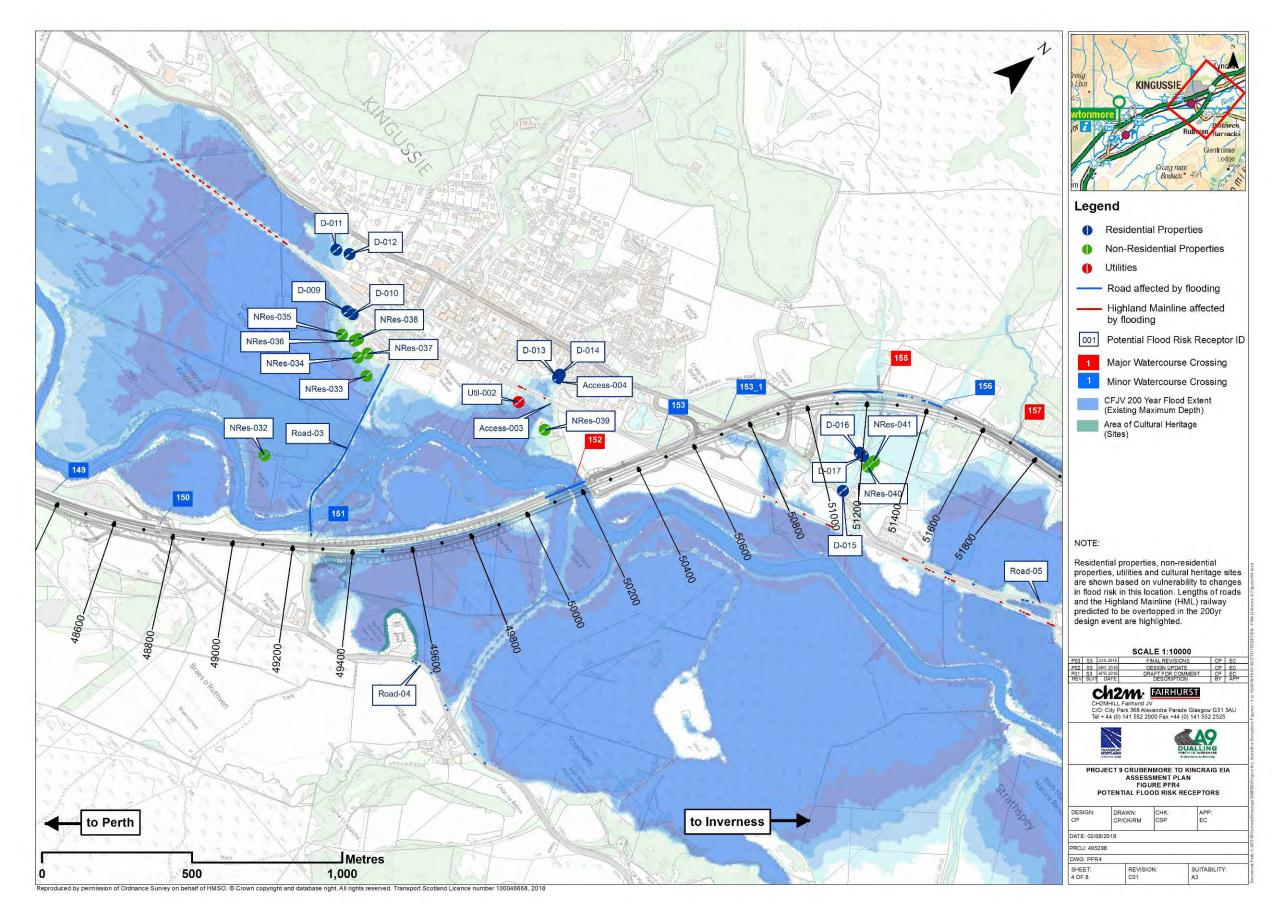




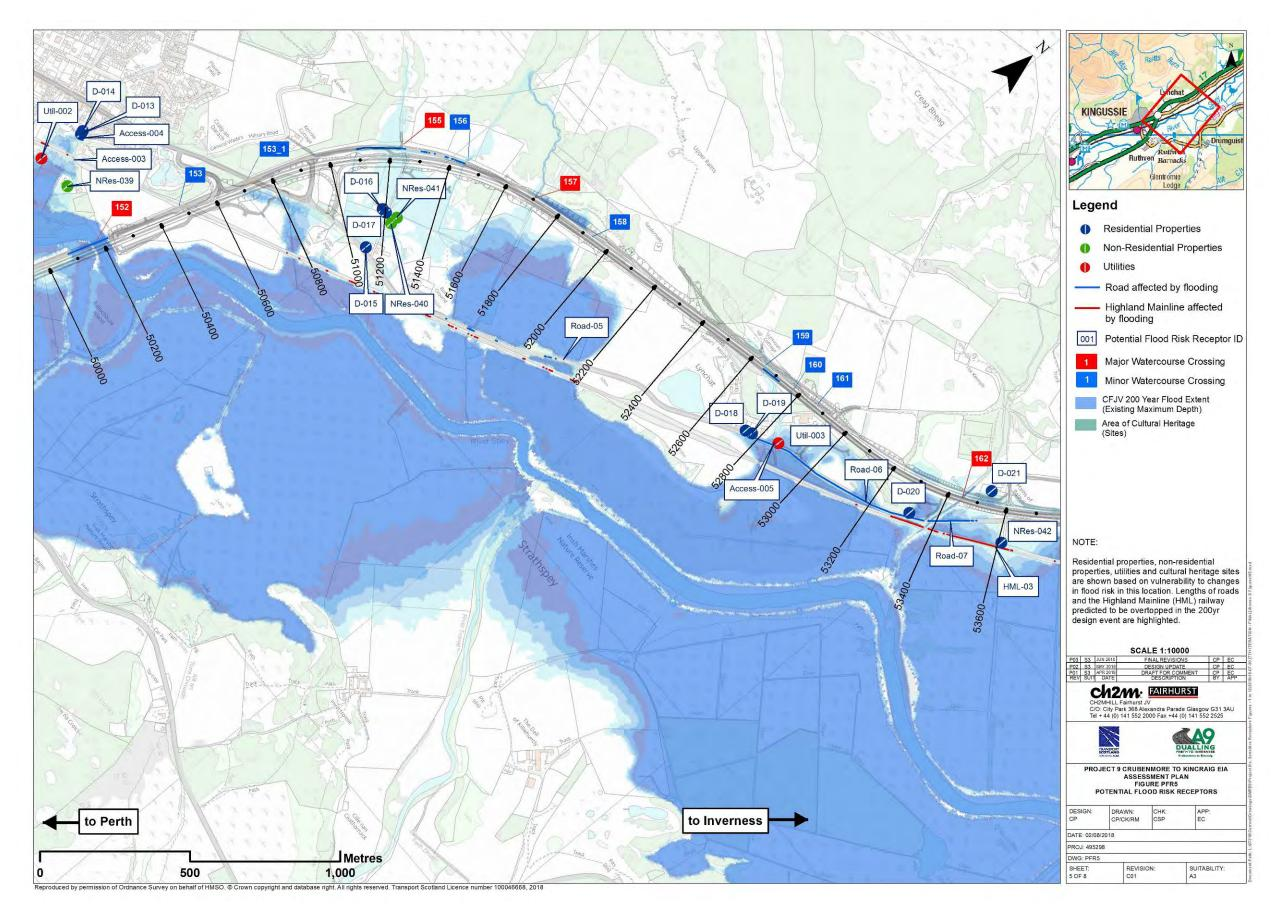




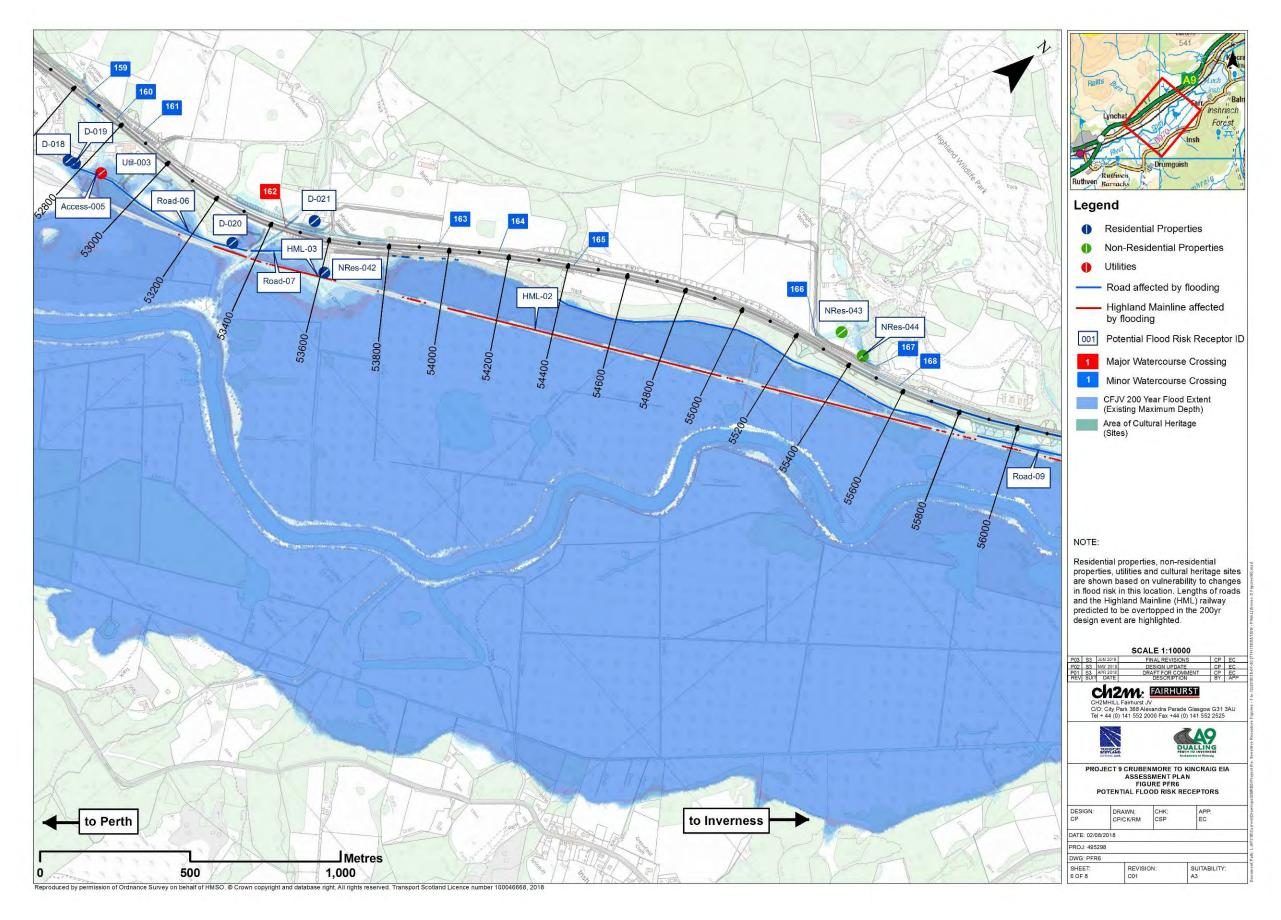




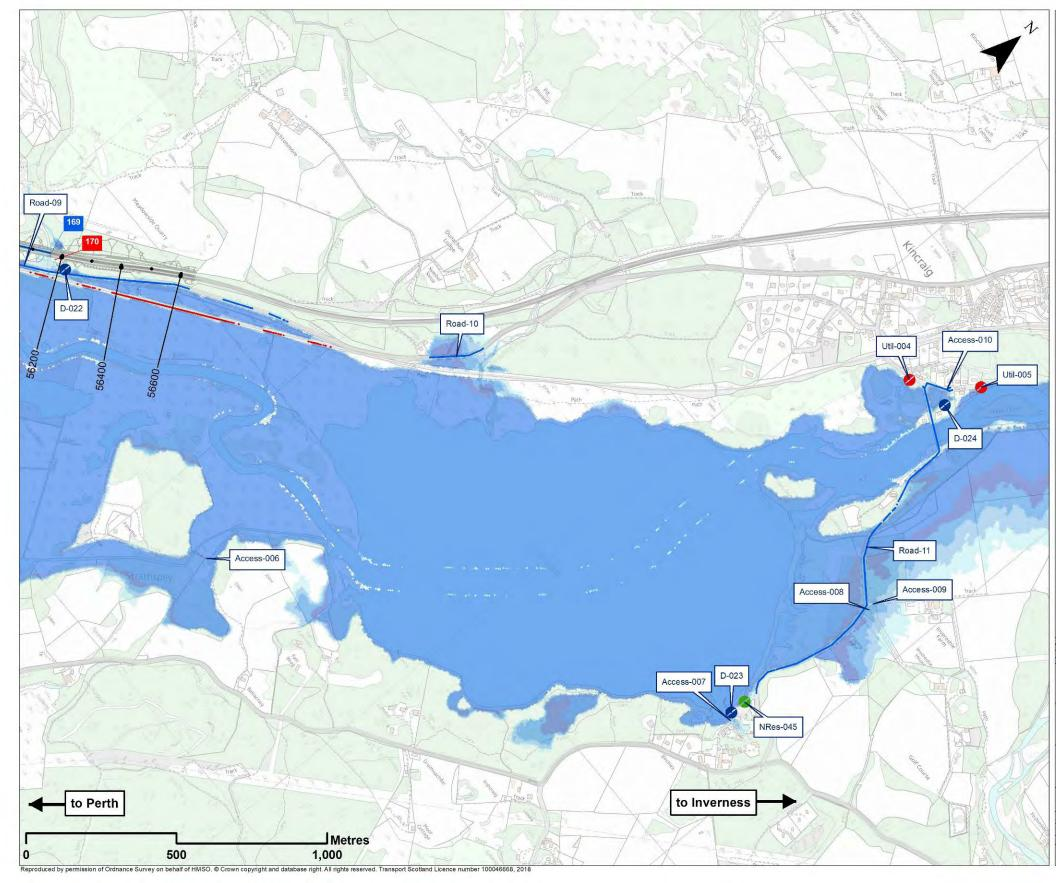






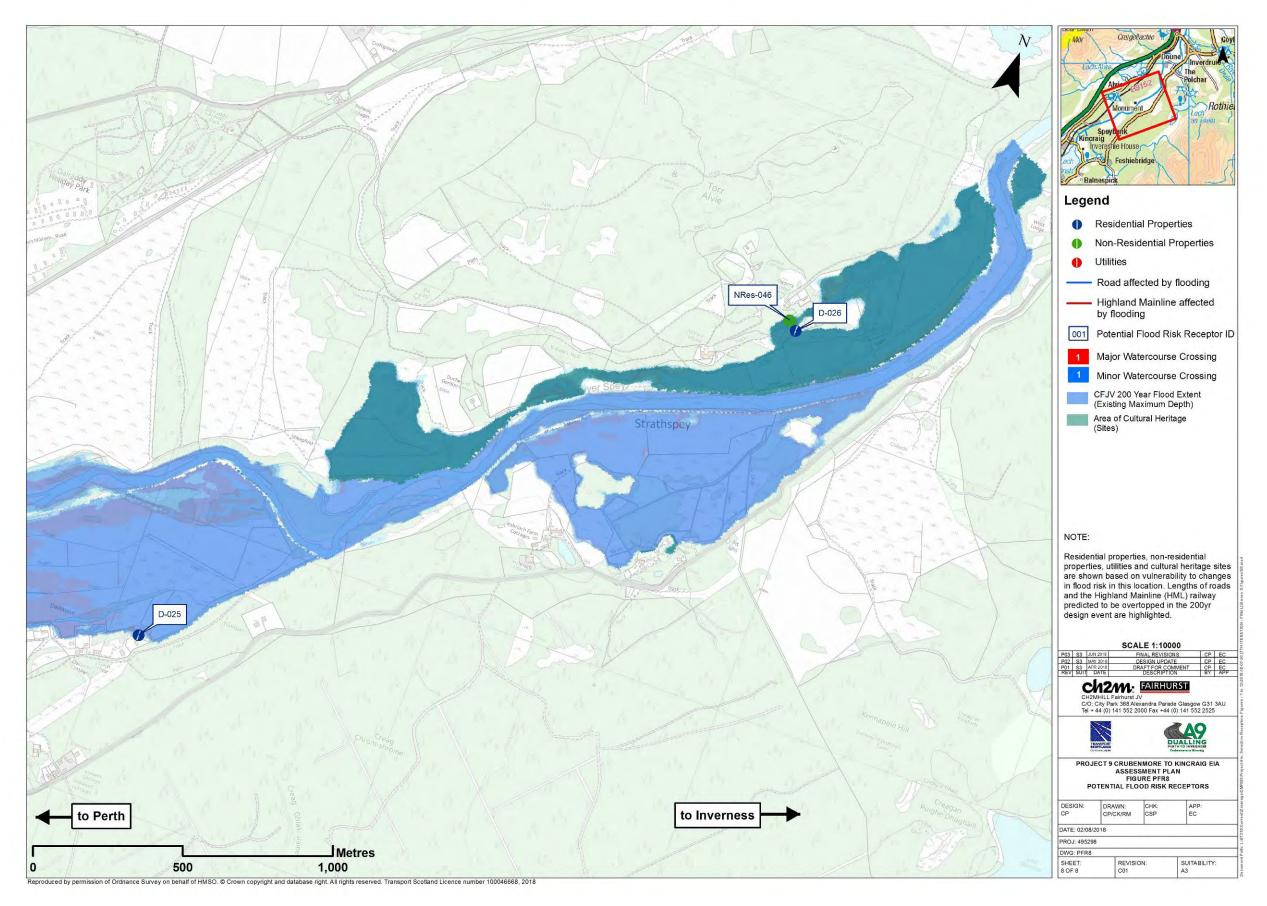






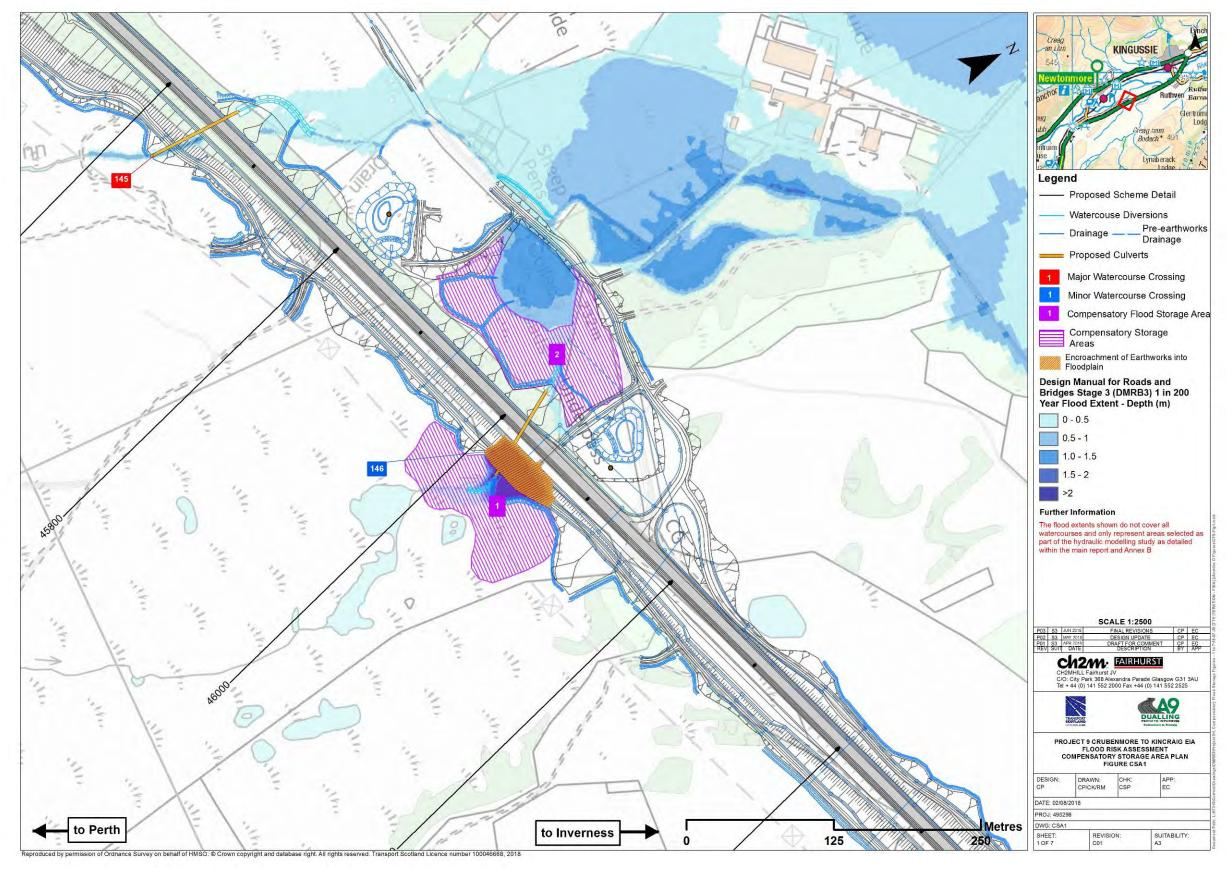








# D.6 Compensatory Storage Areas





Appendix 11.3 – Annex D Page 48

