

Annex A. Site Visit Photographs

Photograph 1 - Allt na Criche (Lynwilg) Downstream of Lynwilg Bridge



Photograph 2 – Allt na Criche (Lynwilg) Upstream of Lynwilg Bridge





Photograph 3 - Allt na Criche (Lynwilg) Upstream of the existing A9 crossing



Photograph 4 – Allt na Criche (Lynwilg) Downstream of the Existing A9.









Photograph 6 - Aviemore Burn Upstream of the Existing A9, including Milton Burn Inflow





Photograph 7- Aviemore Burn Existing A9 Crossing




Photograph 8 – Underpass to the east of Aviemore Burn





Photograph 9 – Aviemore Burn Downstream of the Existing A9.



Photograph 10 - Aviemore Burn Upstream of the new road crossing at Grampian View





Photograph 11 – Aviemore Burn downstream of Grampian View.



Photograph 12 – The Shieling Easter Aviemore Burn Upstream of the Existing A9





Photograph 13 - The Shieling/Easter Aviemore Burn the Existing A9 Crossing



Photograph 14 – The Shieling/Easter Aviemore Burn downstream of the existing A9.







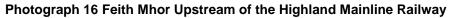




Photograph 15a - Allt na Criche (Granish), Northern Bifurcating Channel Upstream of the Existing












Photograph 17 Feith Mhor Floodplain between Existing A9 and Highland Mainline Railway



Photograph 18 – Feith Mhor at the Existing Highland Mainline Crossing.






Photograph 20 - River Dulnain Floodplains Upstream of the Existing A9



Photograph 21 - River Dulnain at Carrbridge





Photograph 22 - River Dulnain Downstream of Carrbridge

