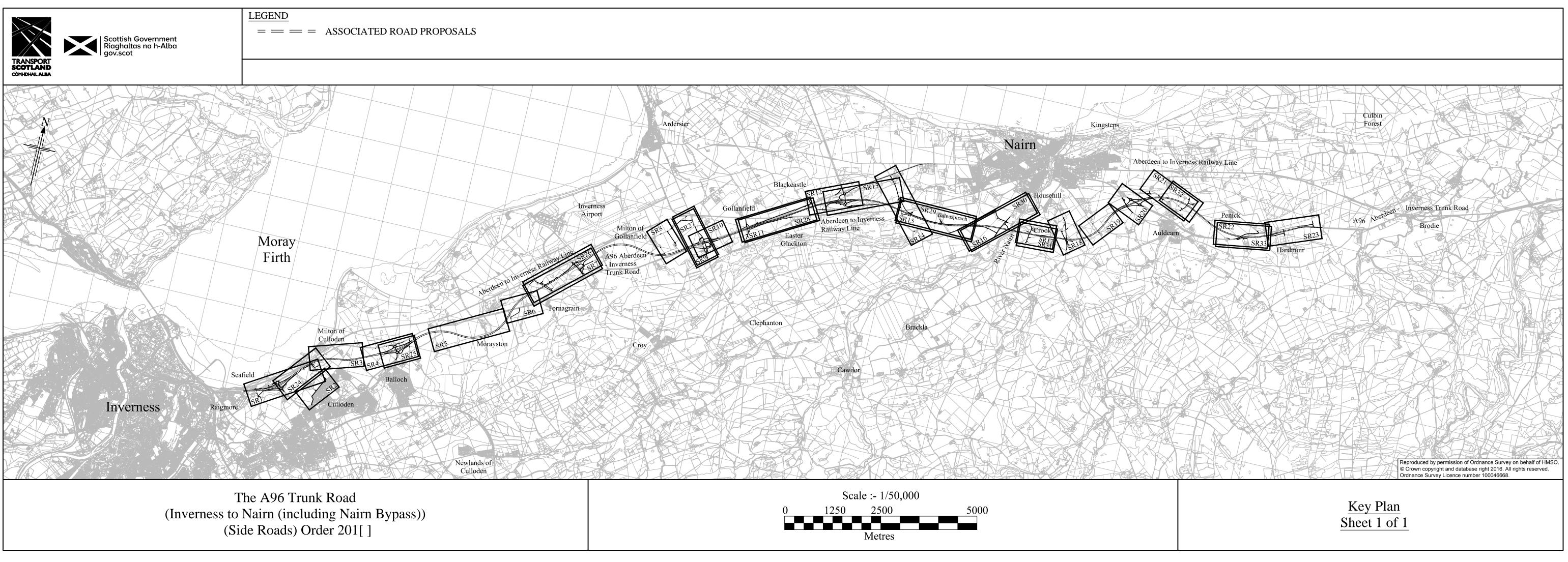
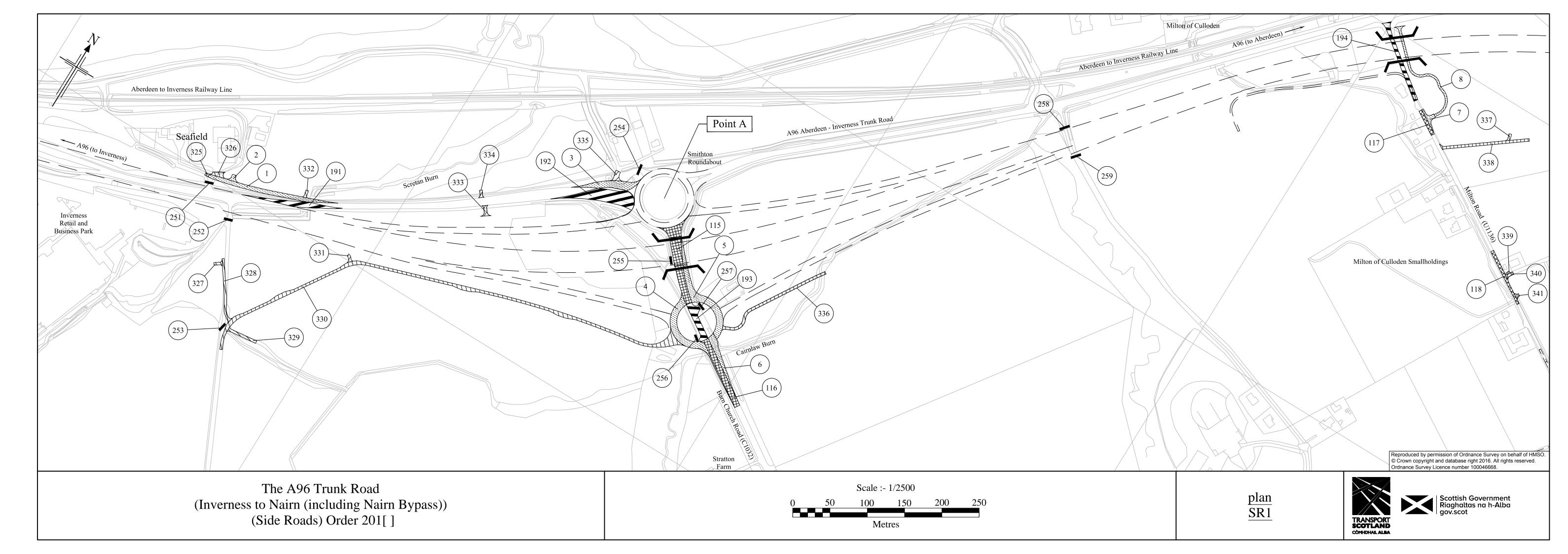
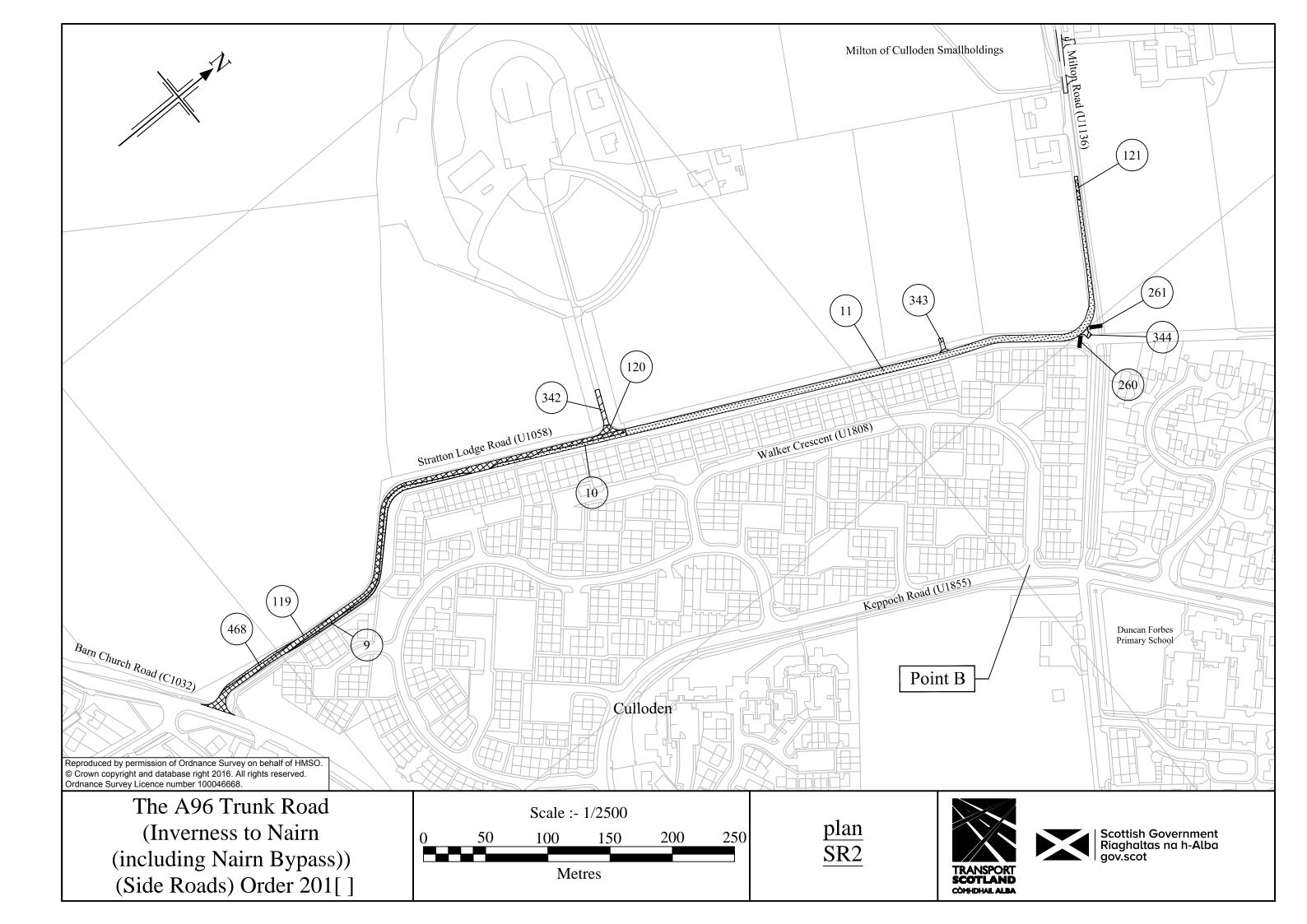
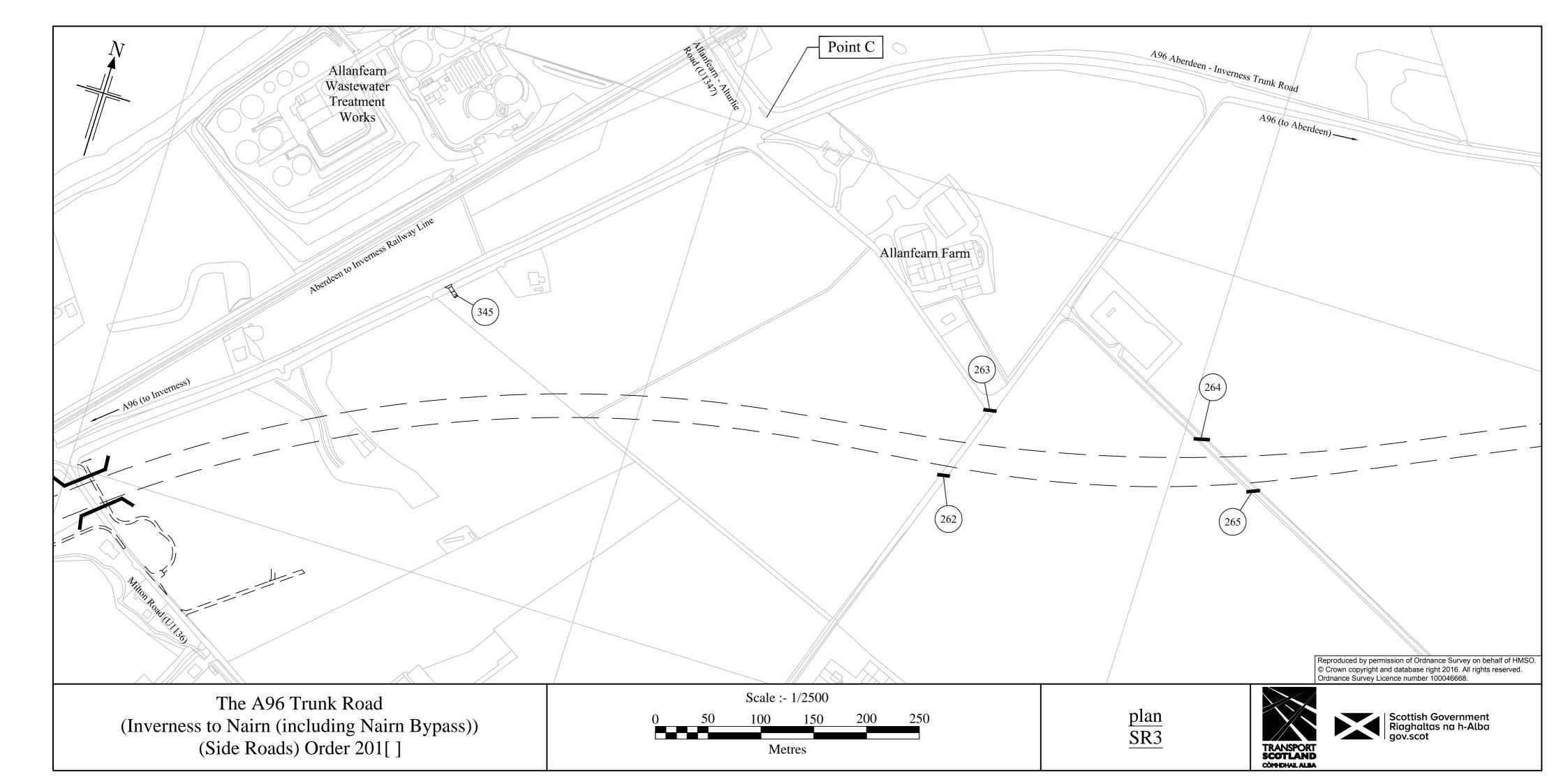
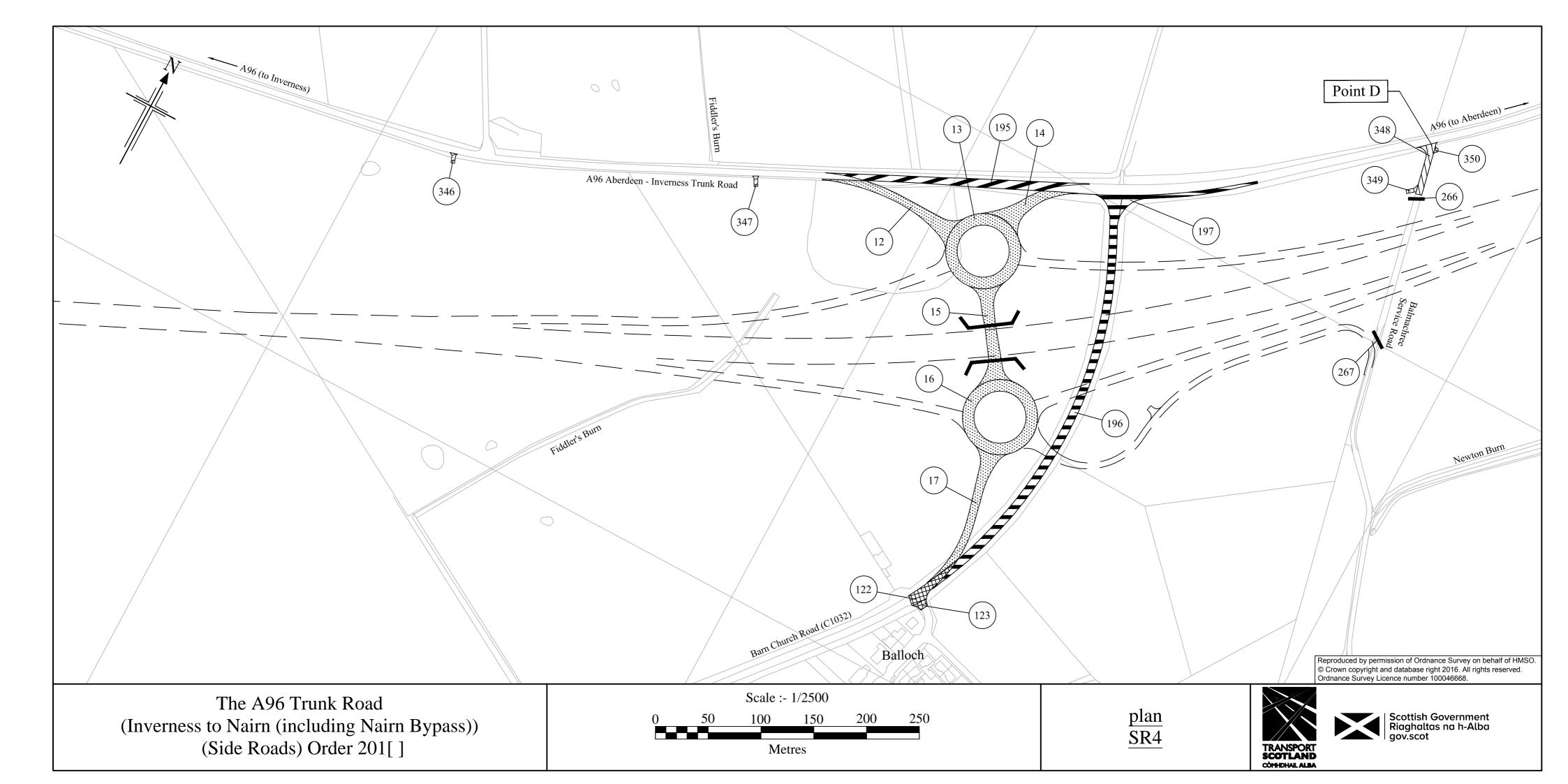
| The A96 Trunk Road<br>(Inverness to Nairn (including Nairn Bypass))<br>(Side Roads) Order 201[]  |   |
|--|---|
| SCALE  |   |
| KEY PLAN   | 1:50,000                                |
| ORDER PLAN : SR1, SR2, SR3, SR4, SR5, SR6, SR7, SR8<br>SR9, SR10, SR11, SR12, SR13, SR14, SR15,<br>SR16, SR17, SR18, SR19, SR20, SR21,<br>SR22, SR23, SR24, SR25, SR26, SR27,<br>SR28, SR29, SR30, SR31, SR32, |   |
| SR33   | 1:2,500                                 |
| LEGEND   |   |
| NEW SIDE ROAD  |   |
| SIDE ROAD TO BE IMPROVED   |   |
| LENGTHS OF ROAD TO BE STOPPED UP   |   |
| PRIVATE MEANS OF ACCESS TO BE STOPPED UP   |   |
| NEW MEANS OF ACCESS  |   |
| ASSOCIATED ROAD PROPOSALS  |   |
|  | TRANSPORT SCOTLAND                      |
| CROWN COPYRIGHT RESERVED   | MAJOR TRANSPORT INFRASTRUCTURE PROJECTS |

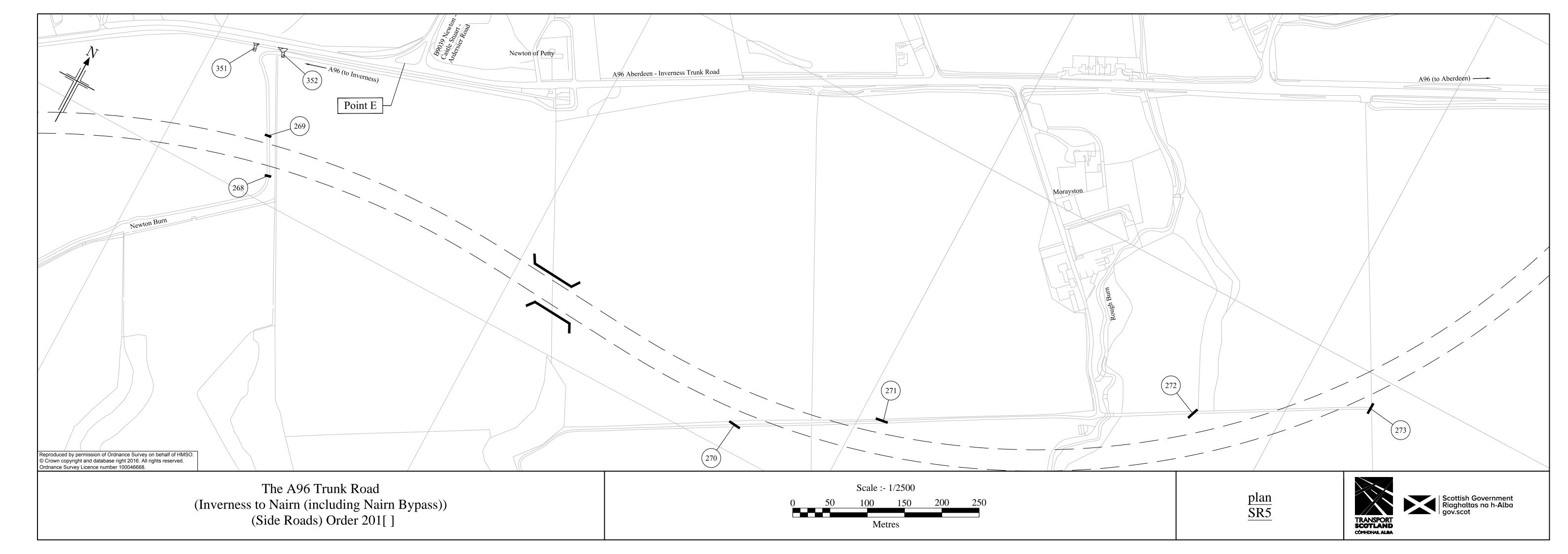


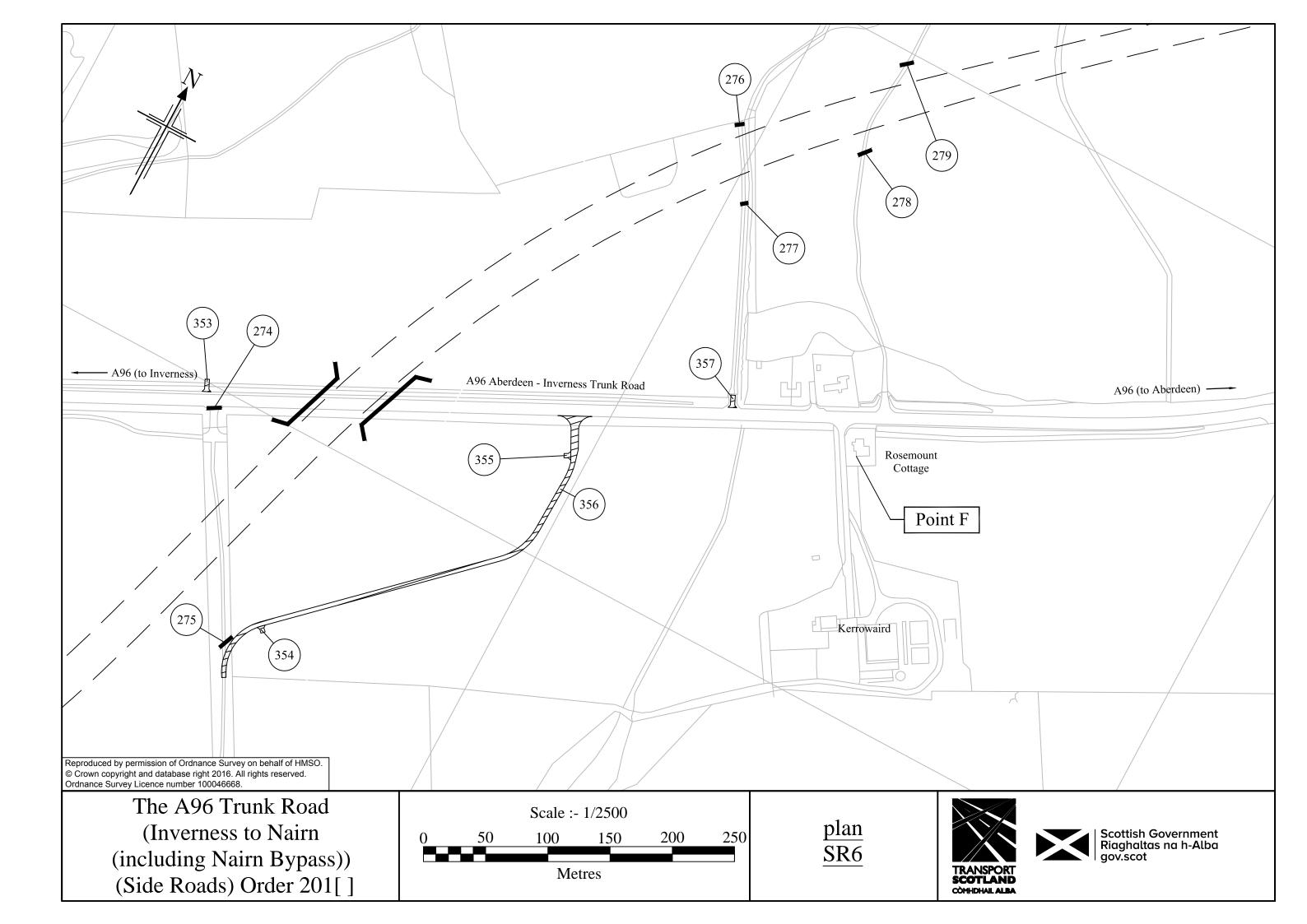


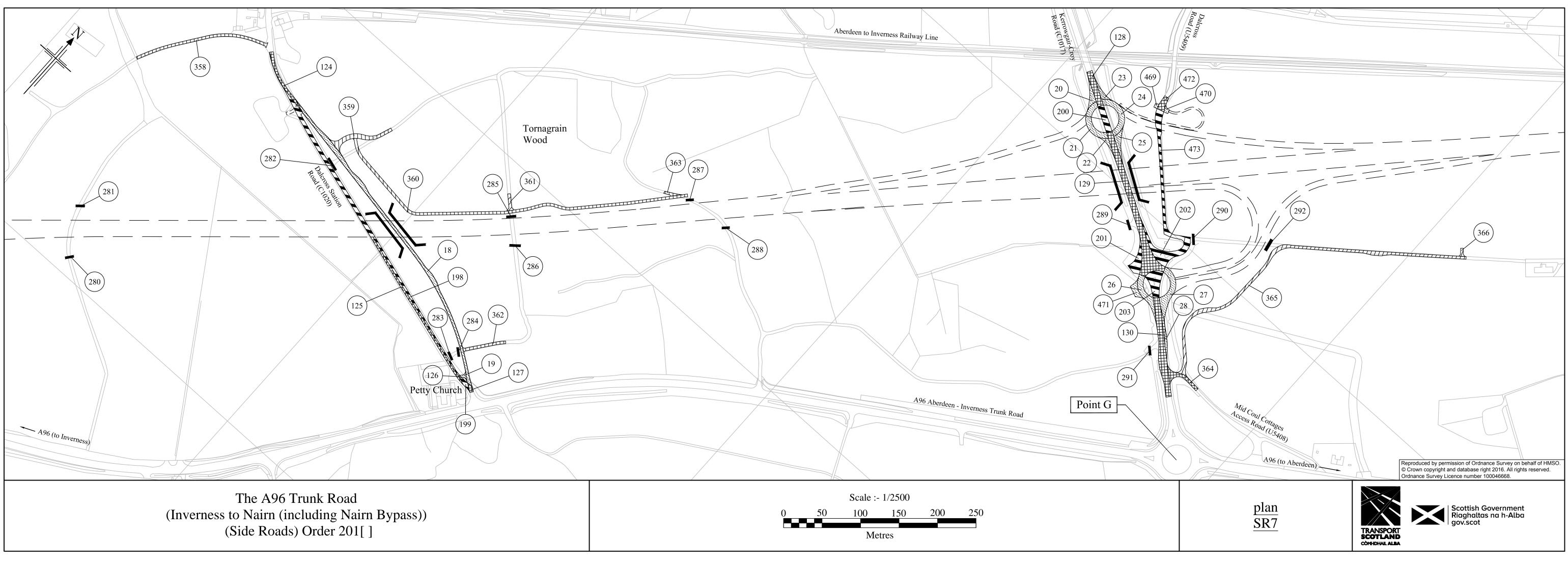


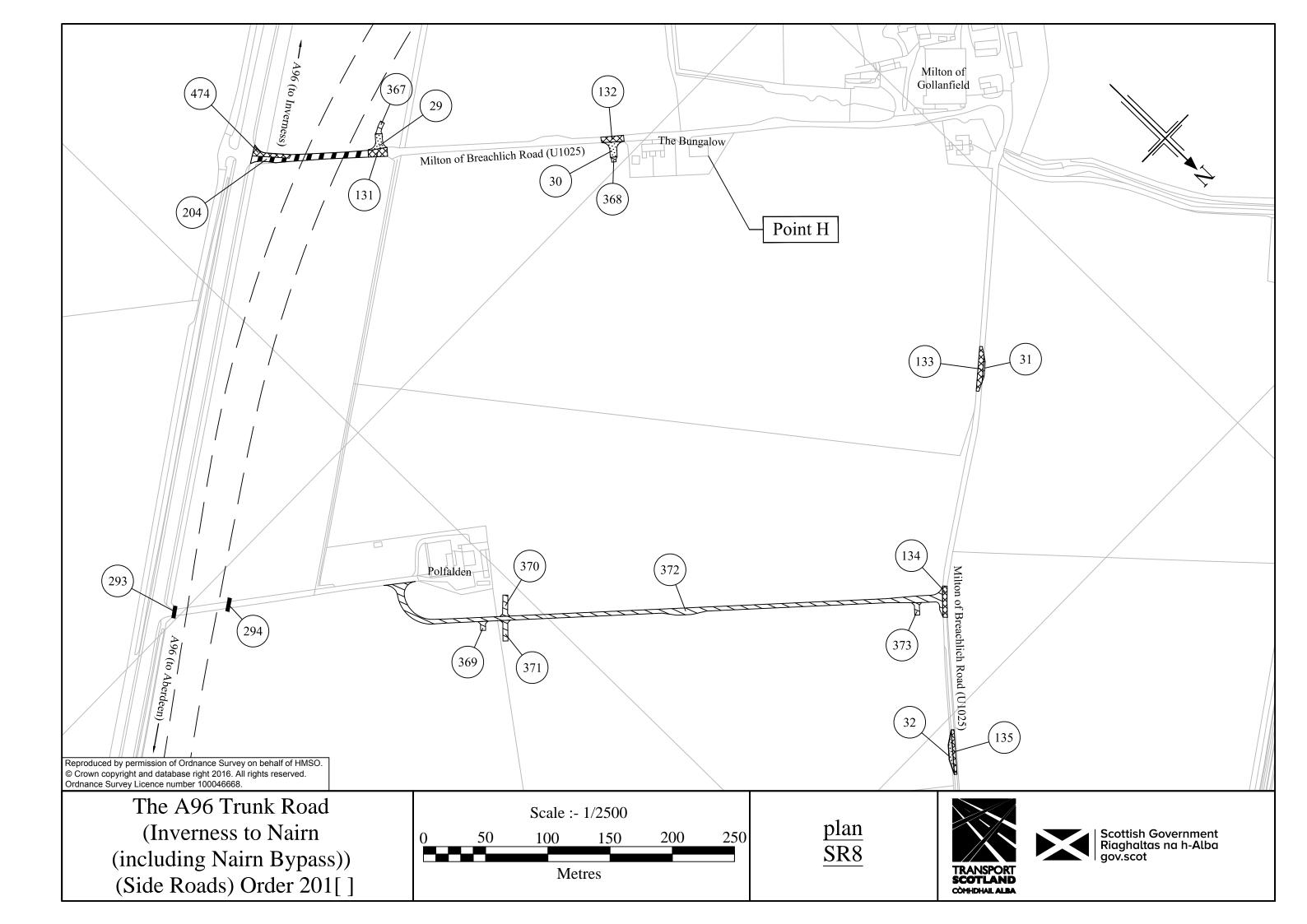


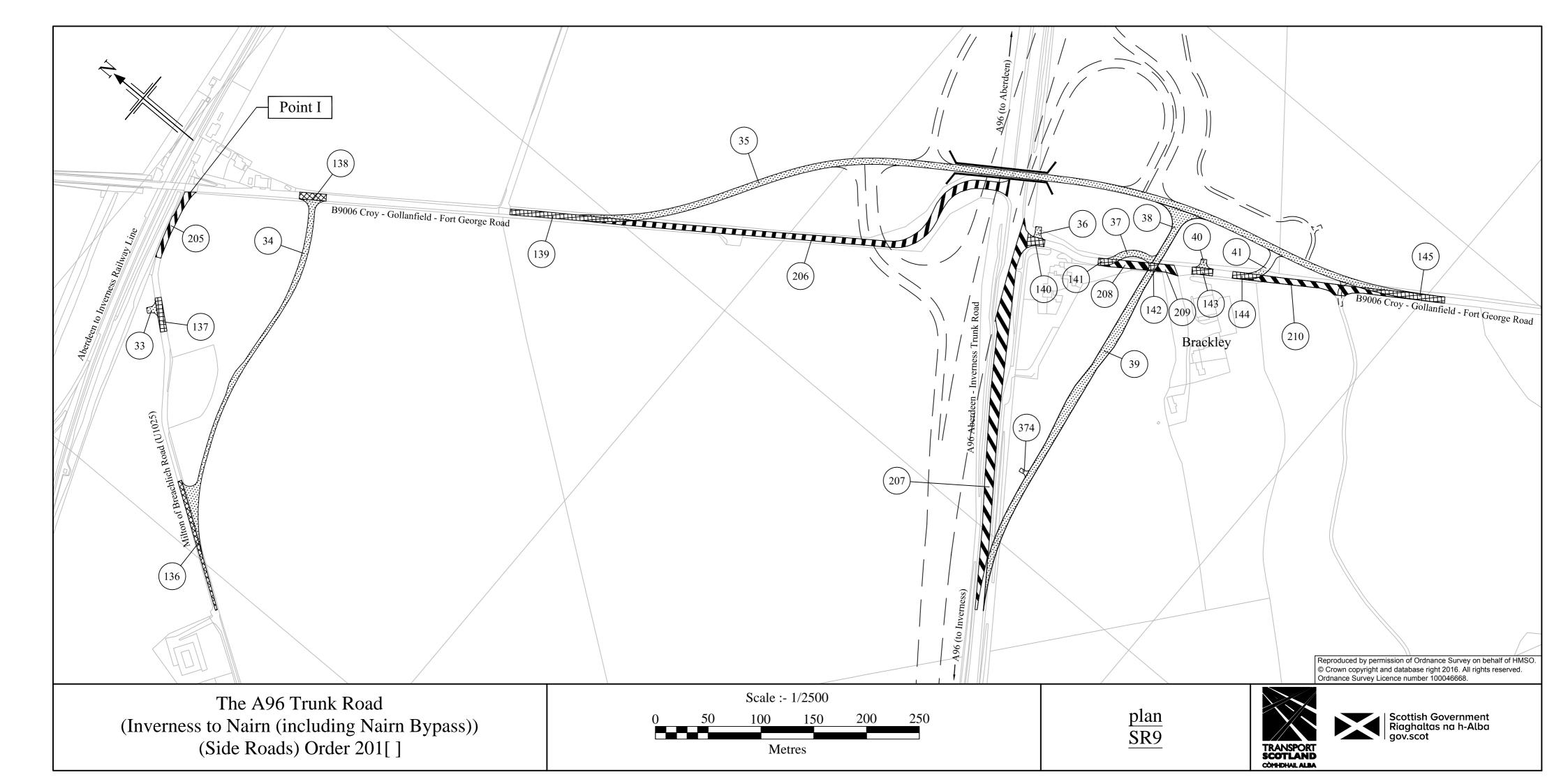


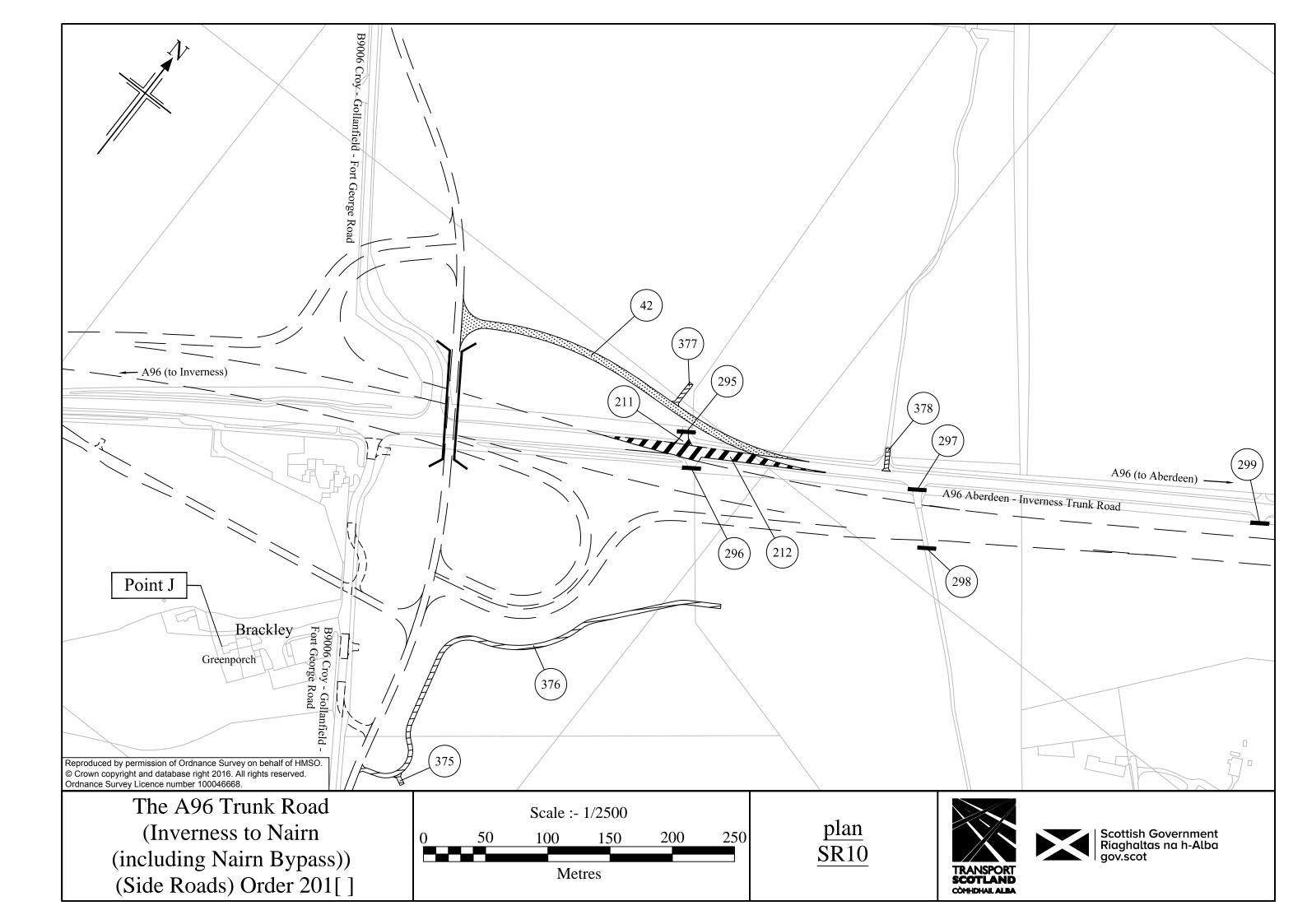


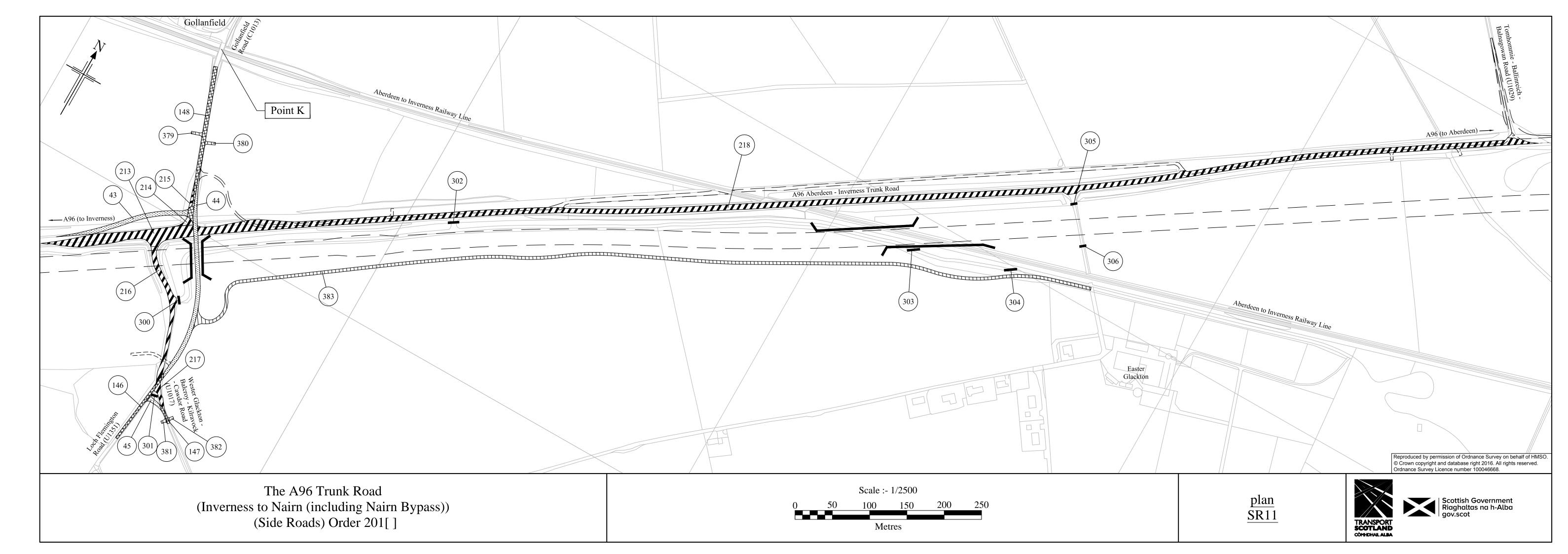


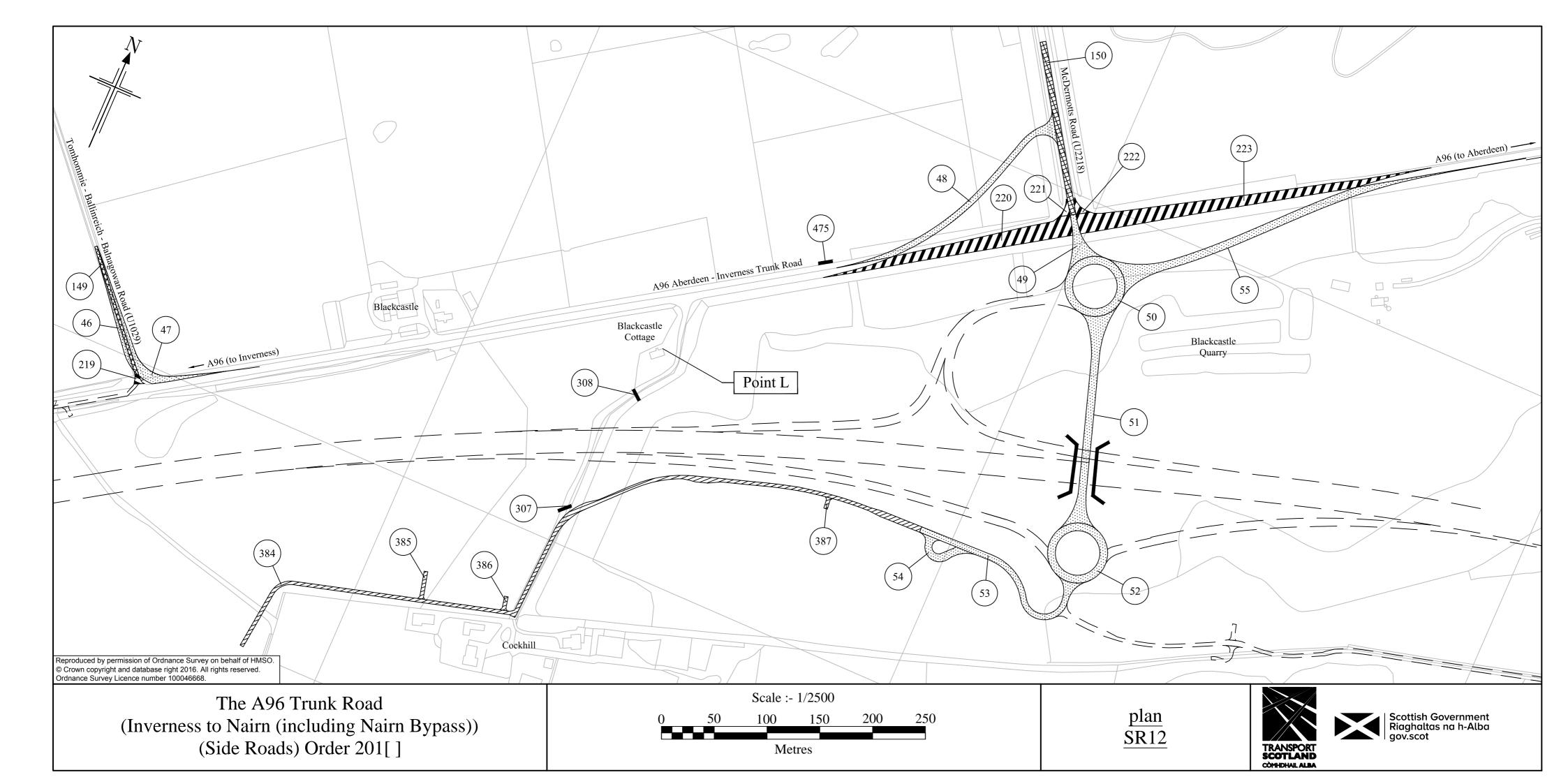


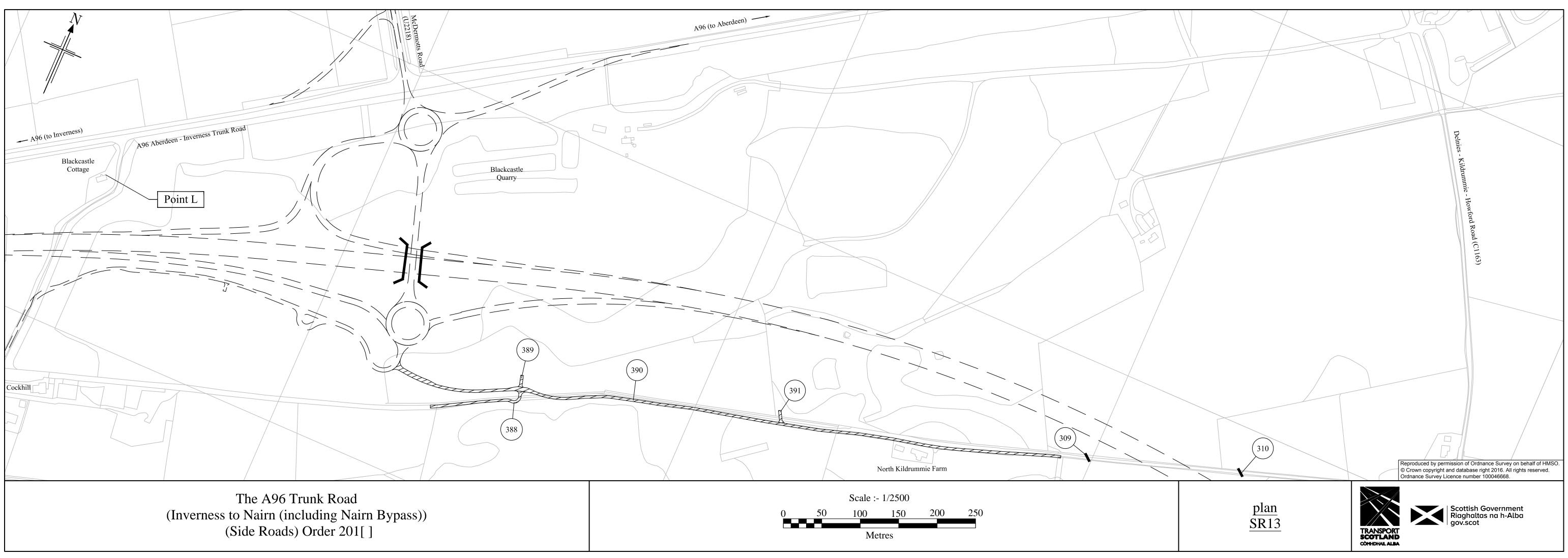


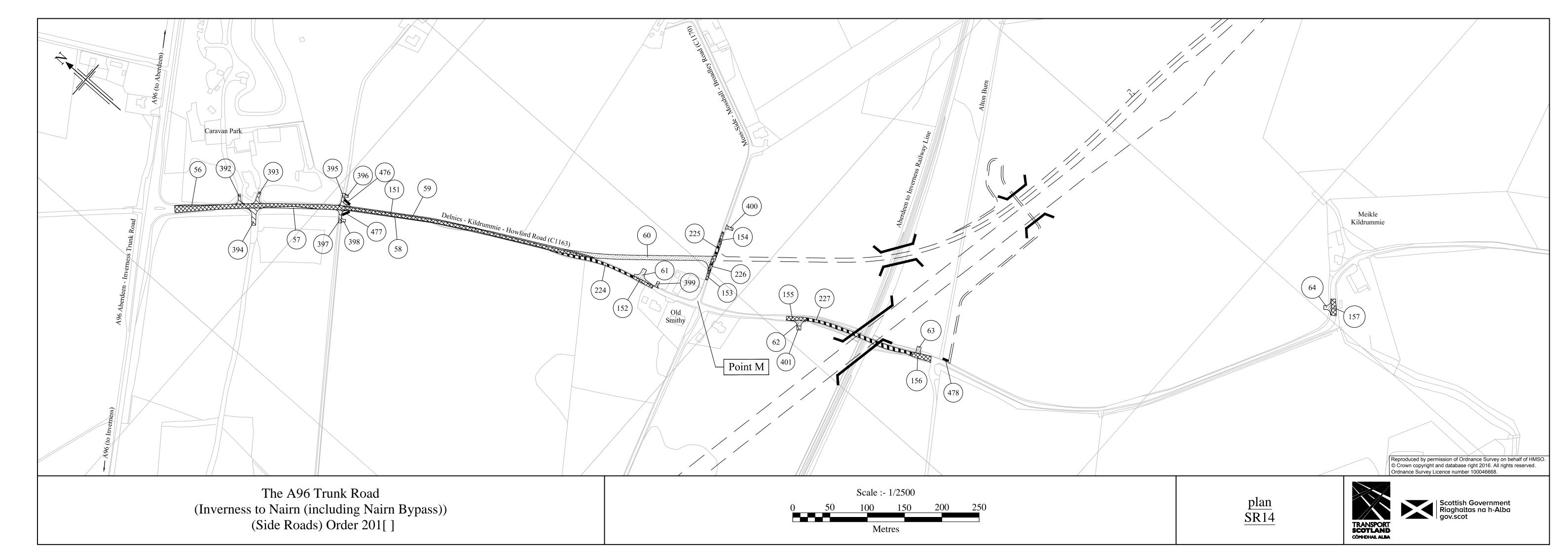


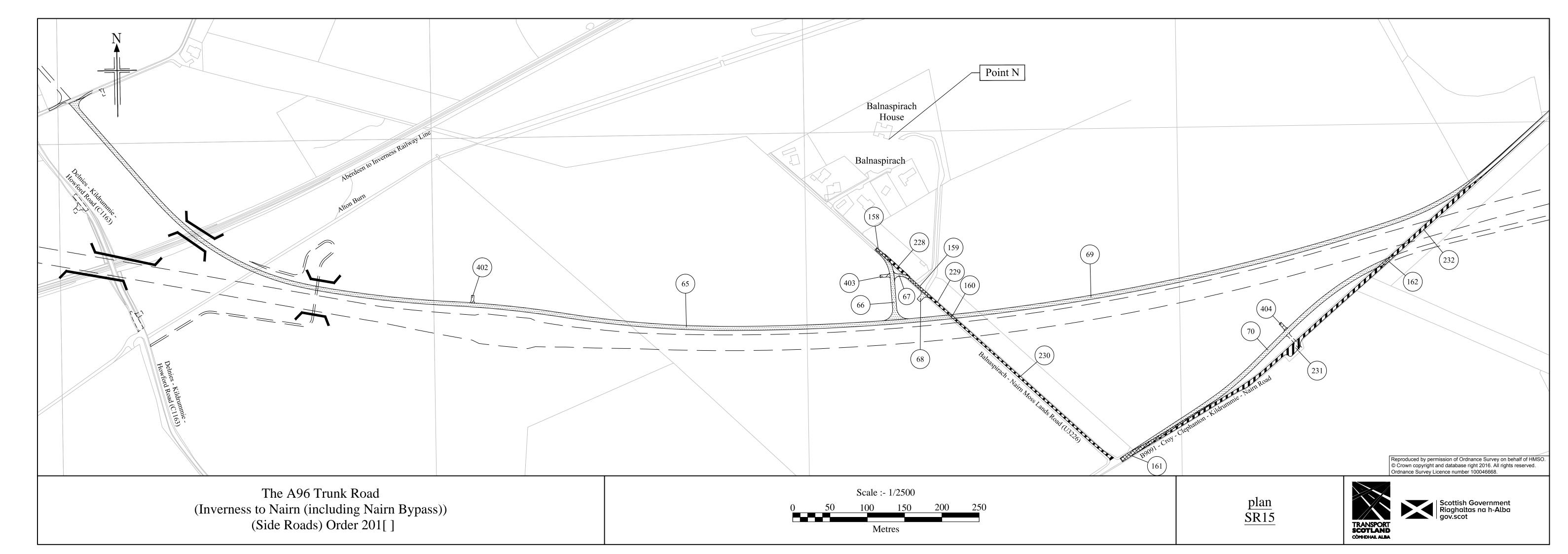


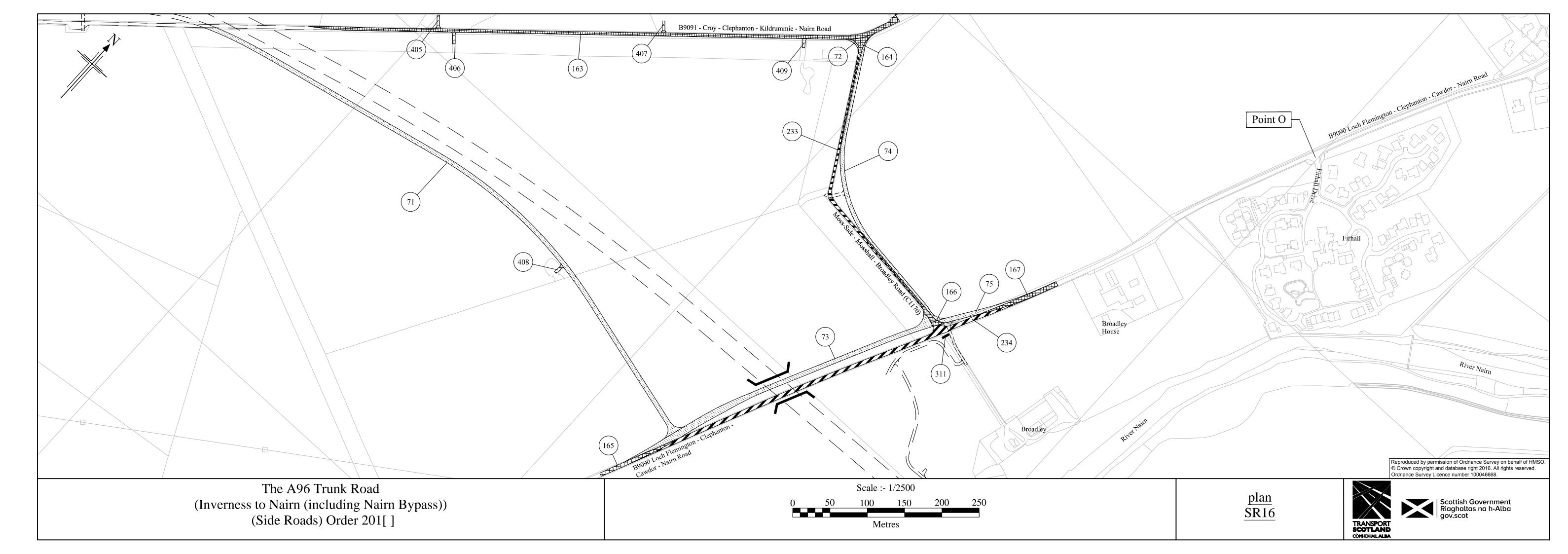


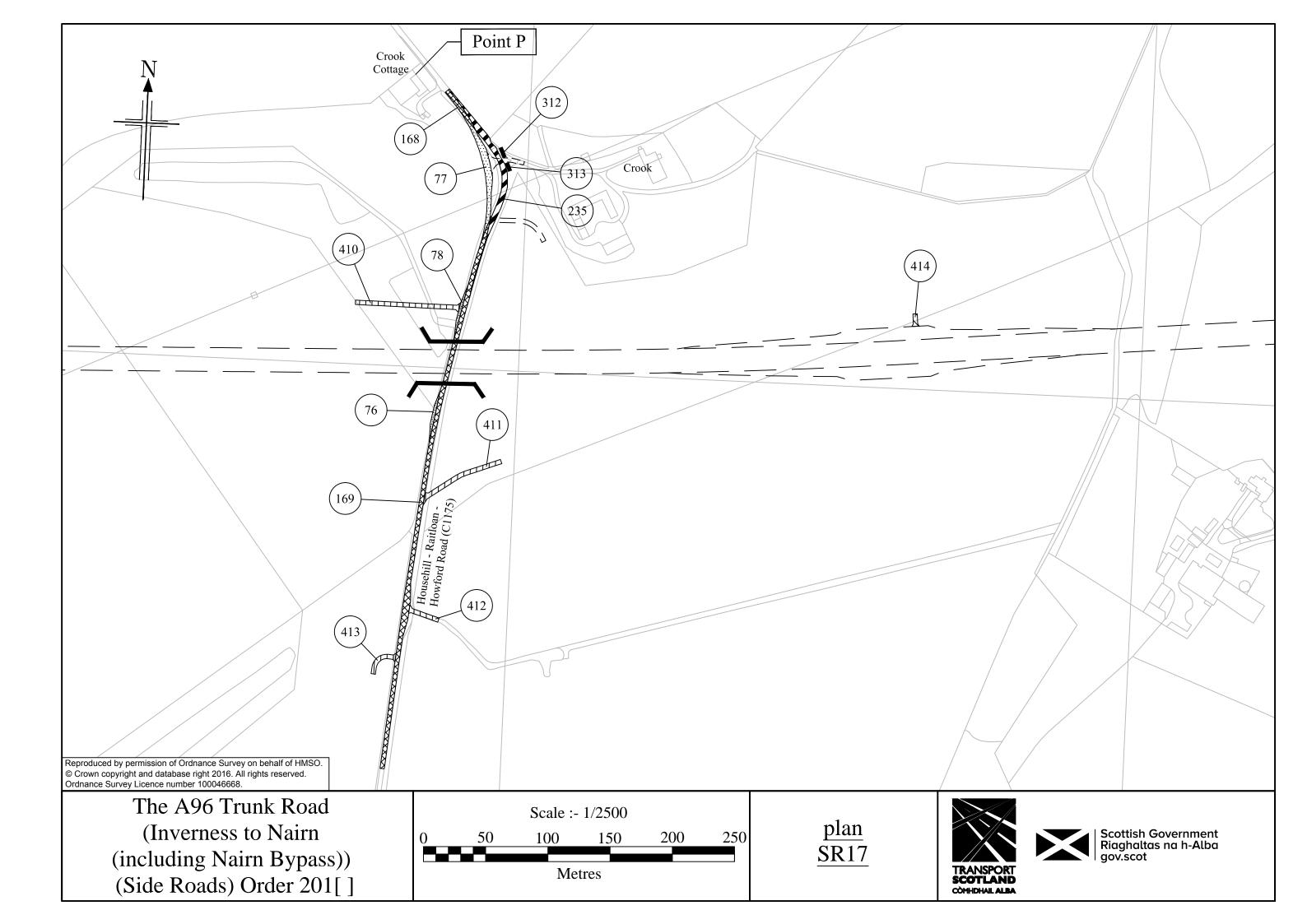


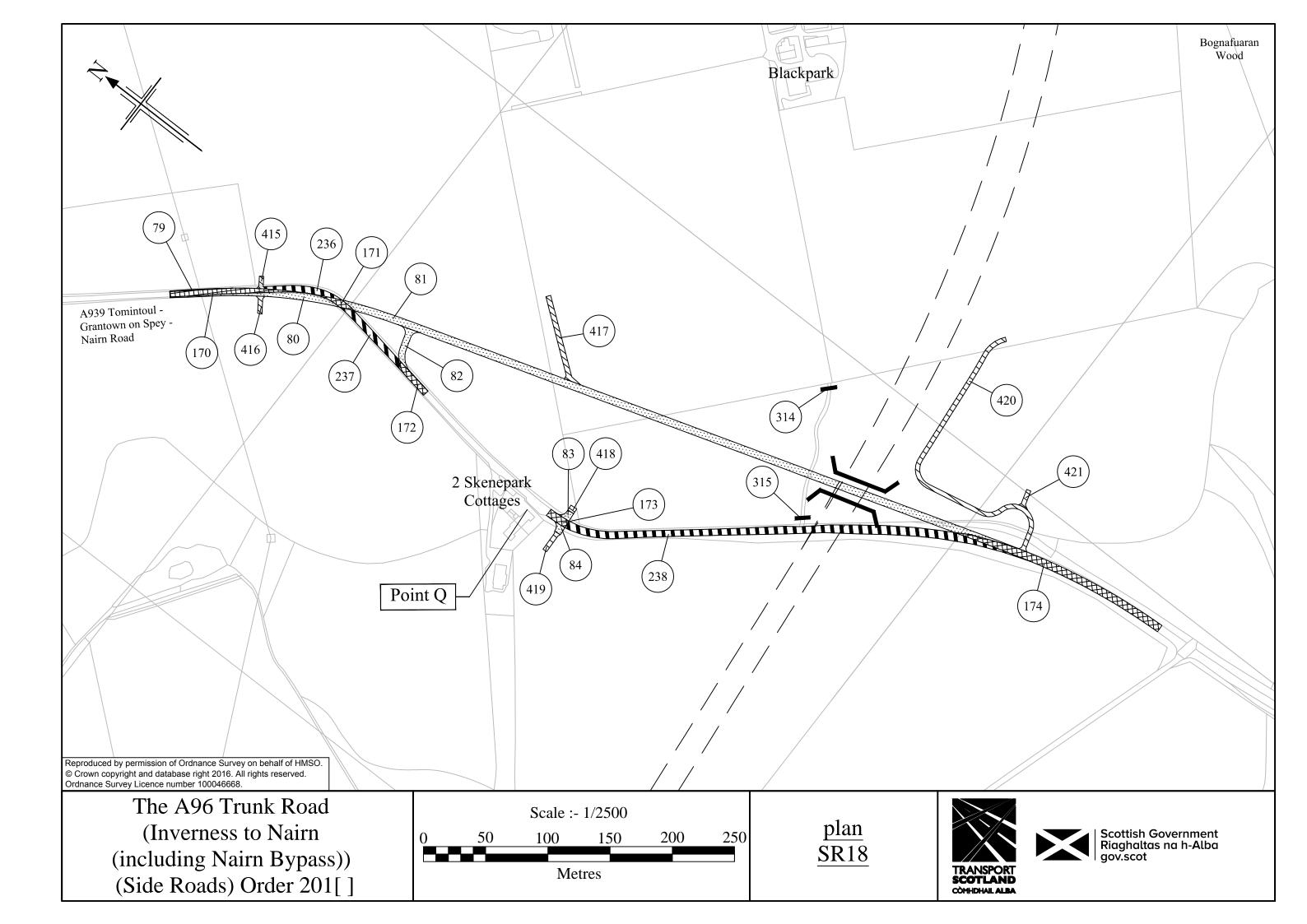


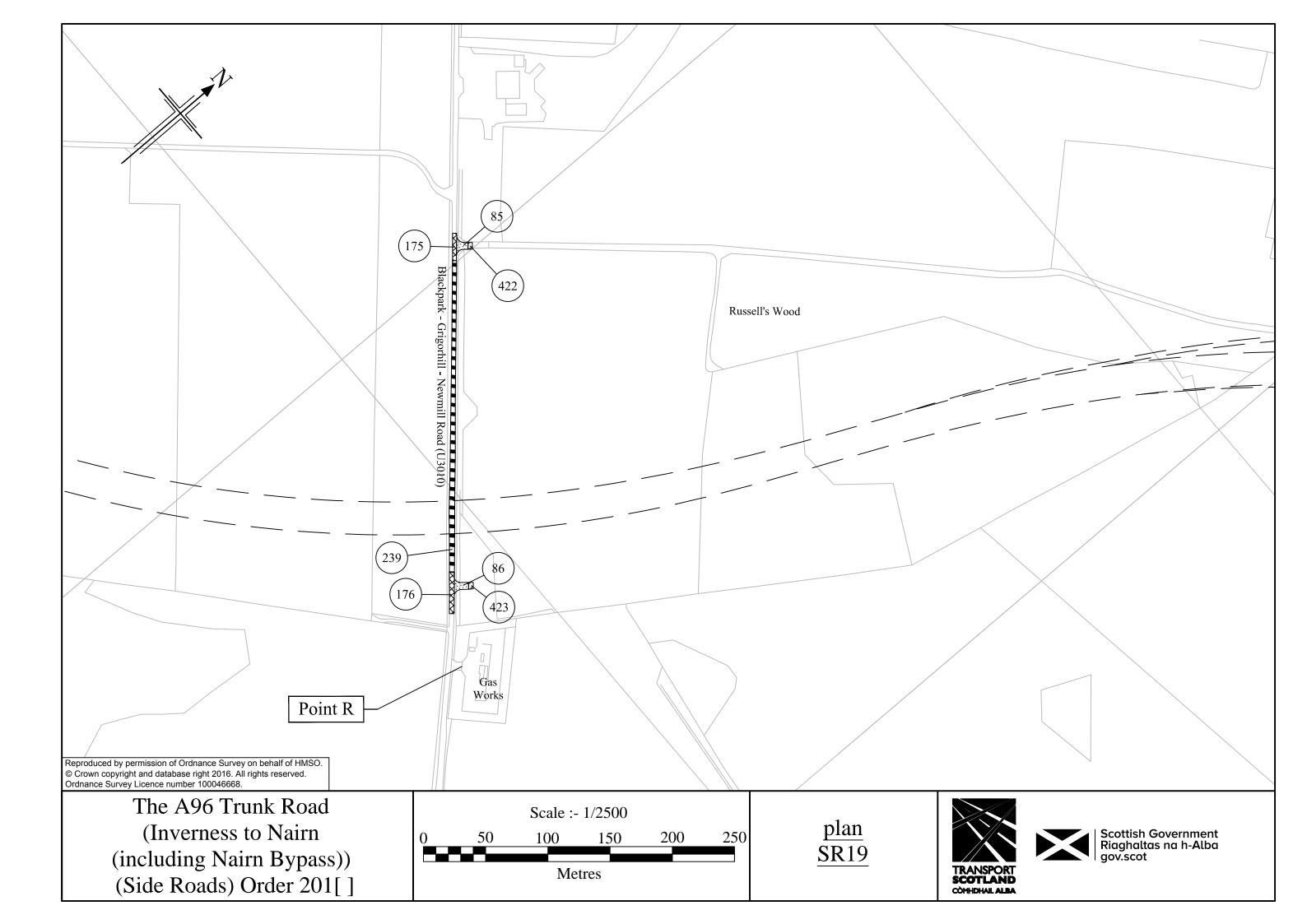


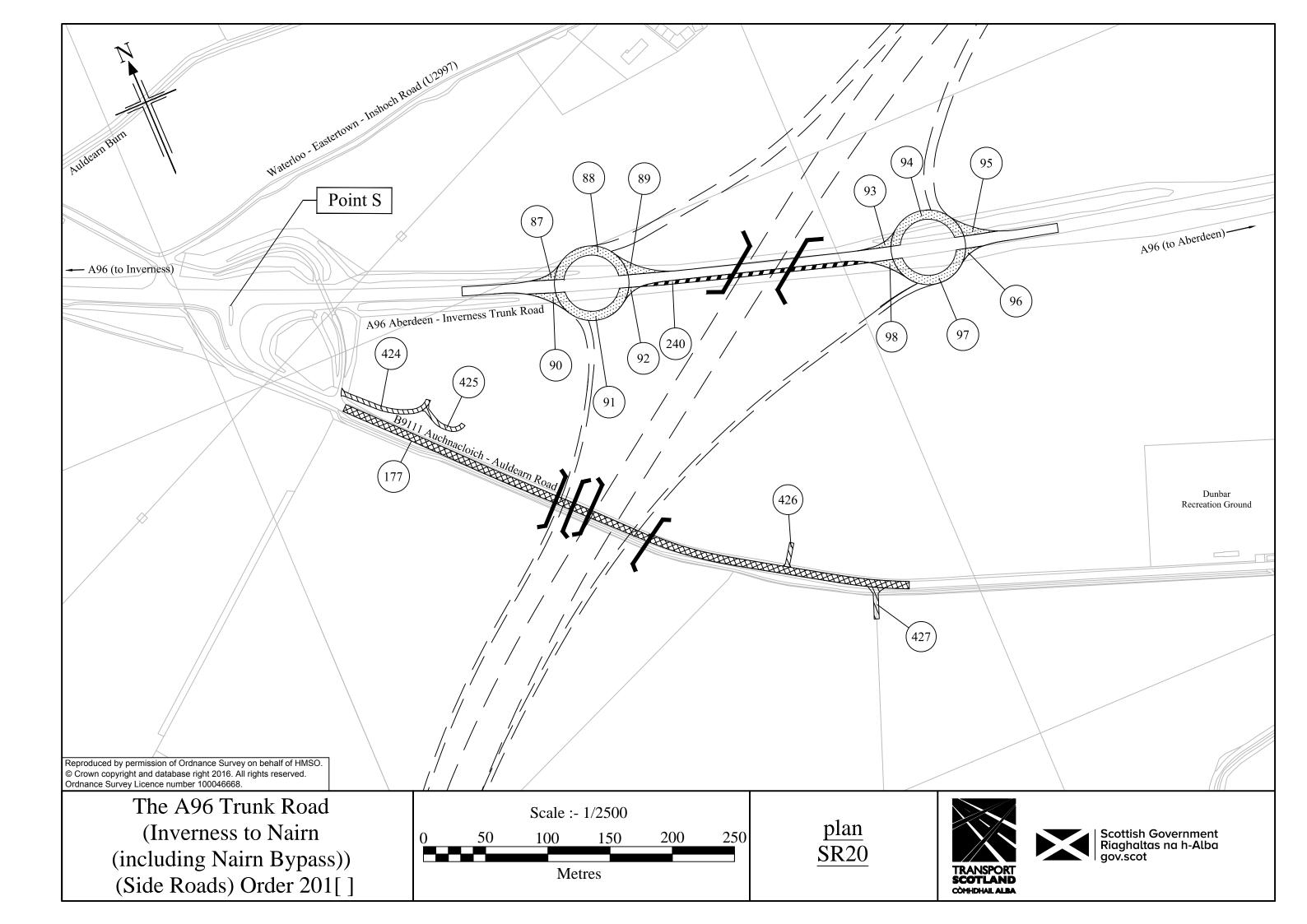


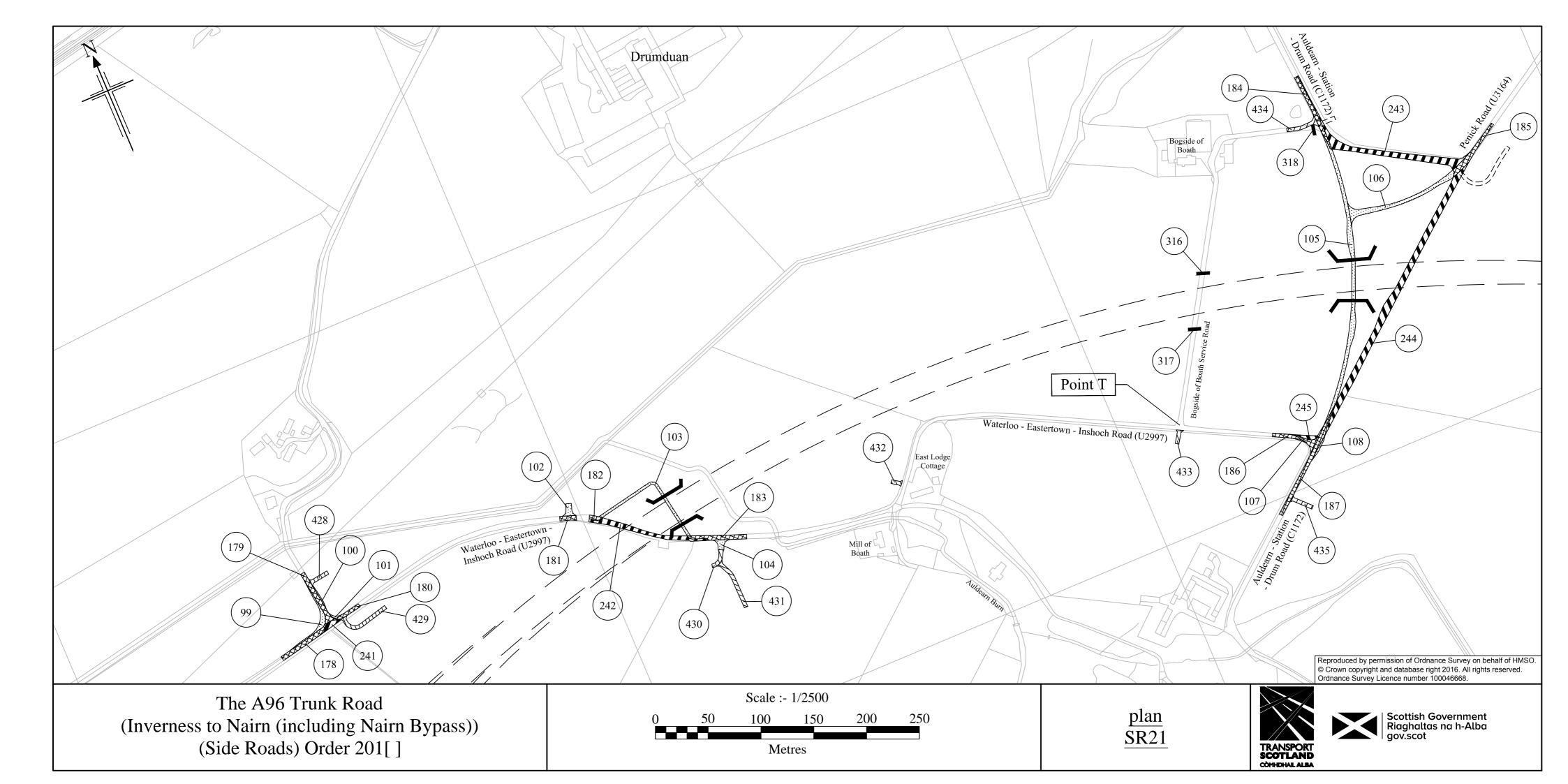


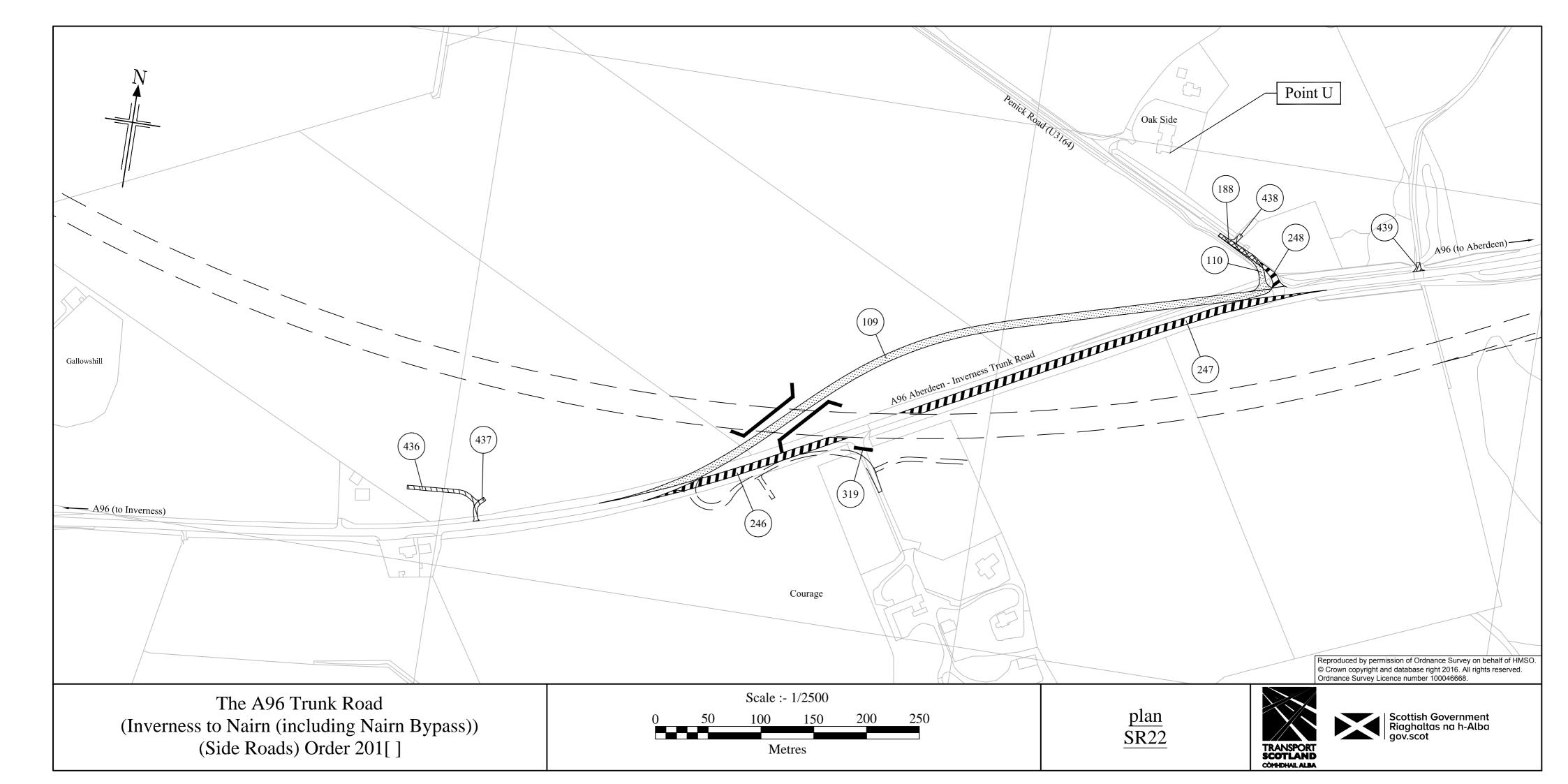


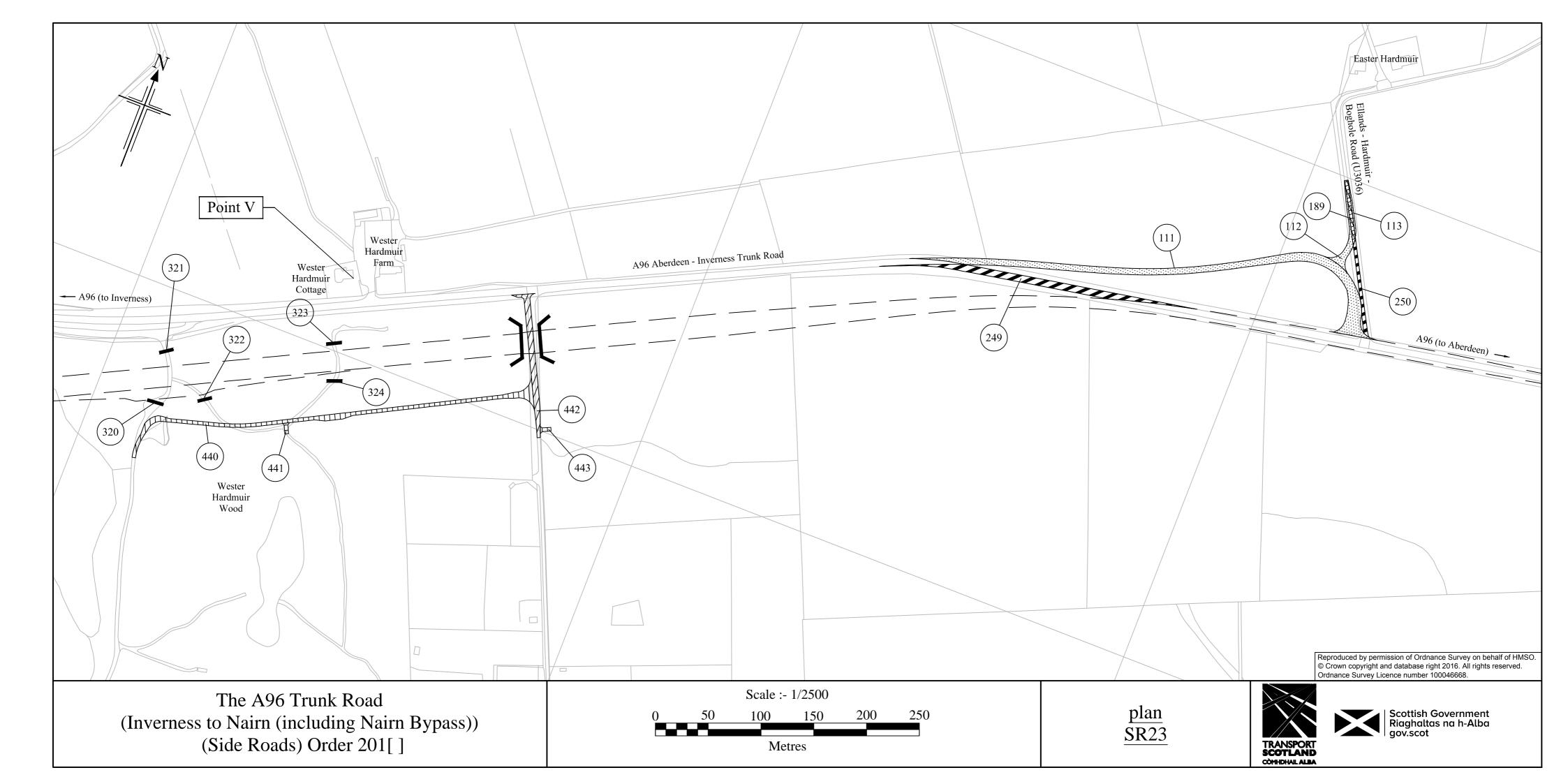


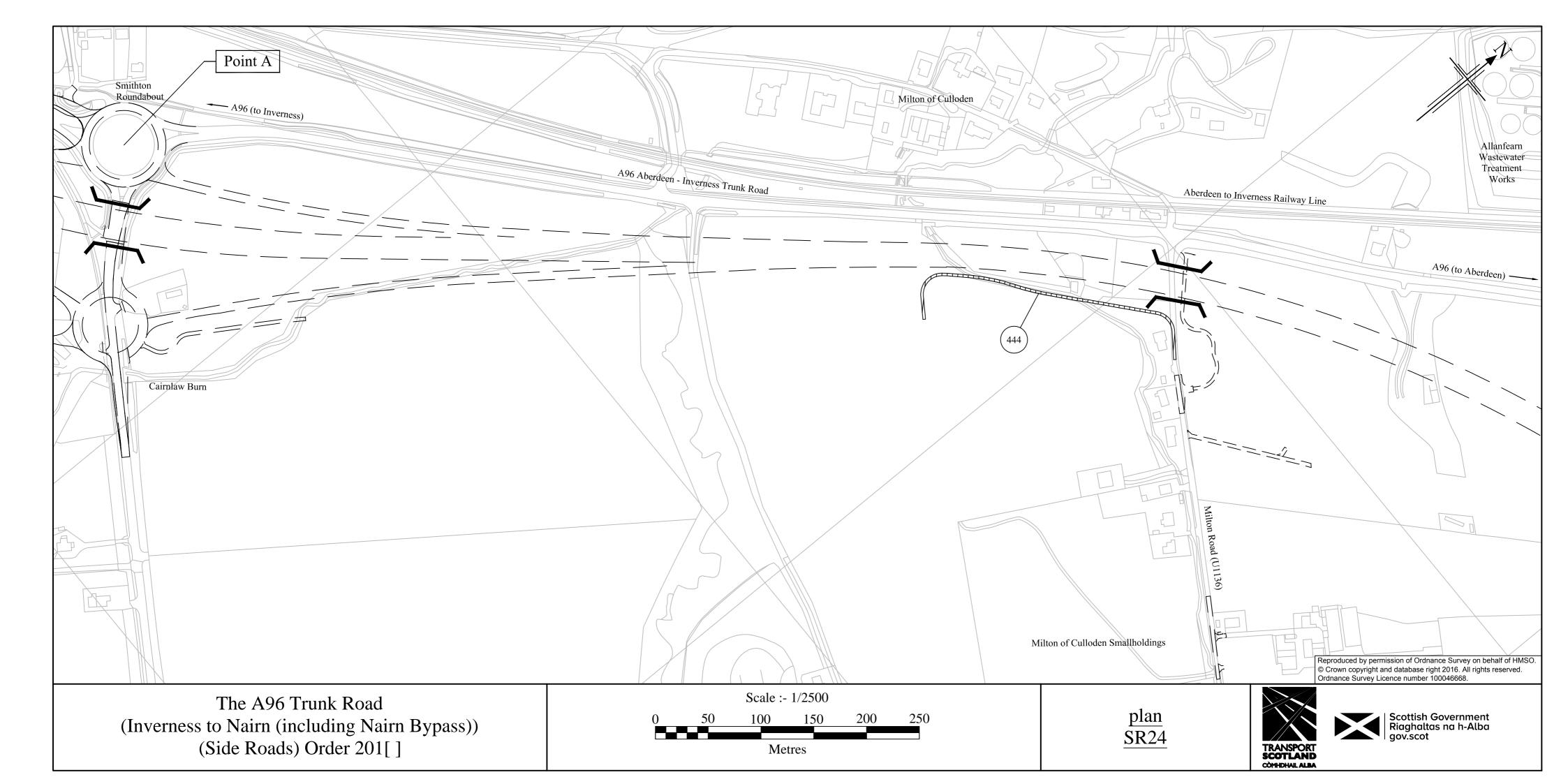


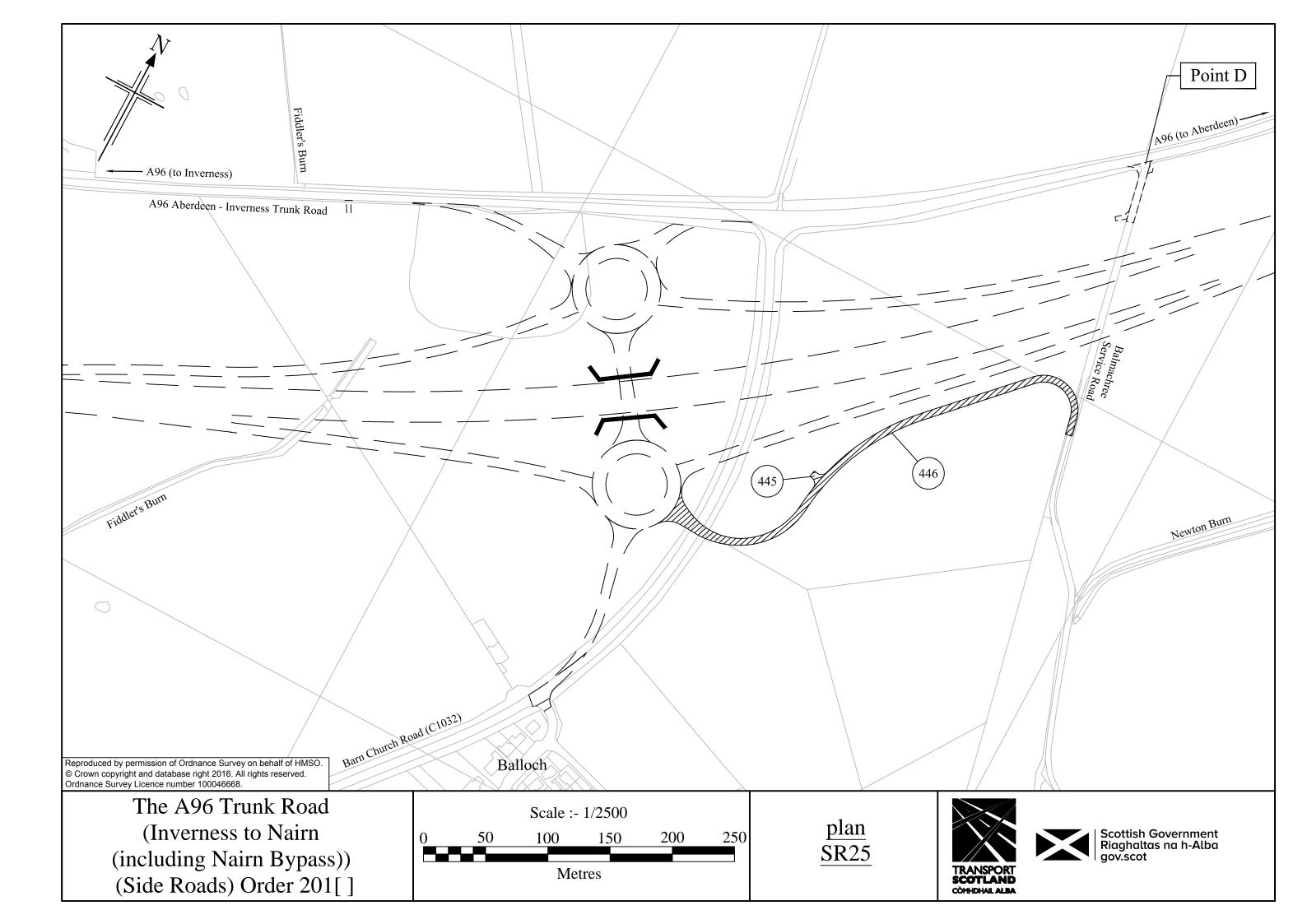


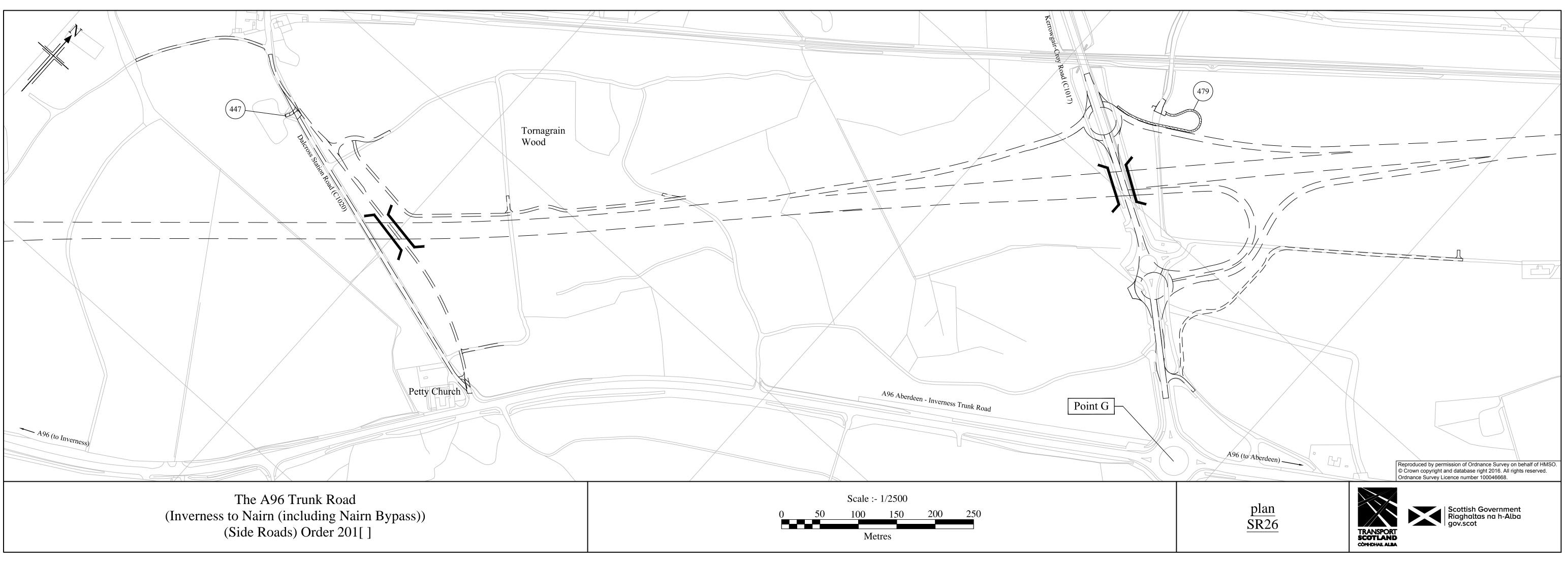


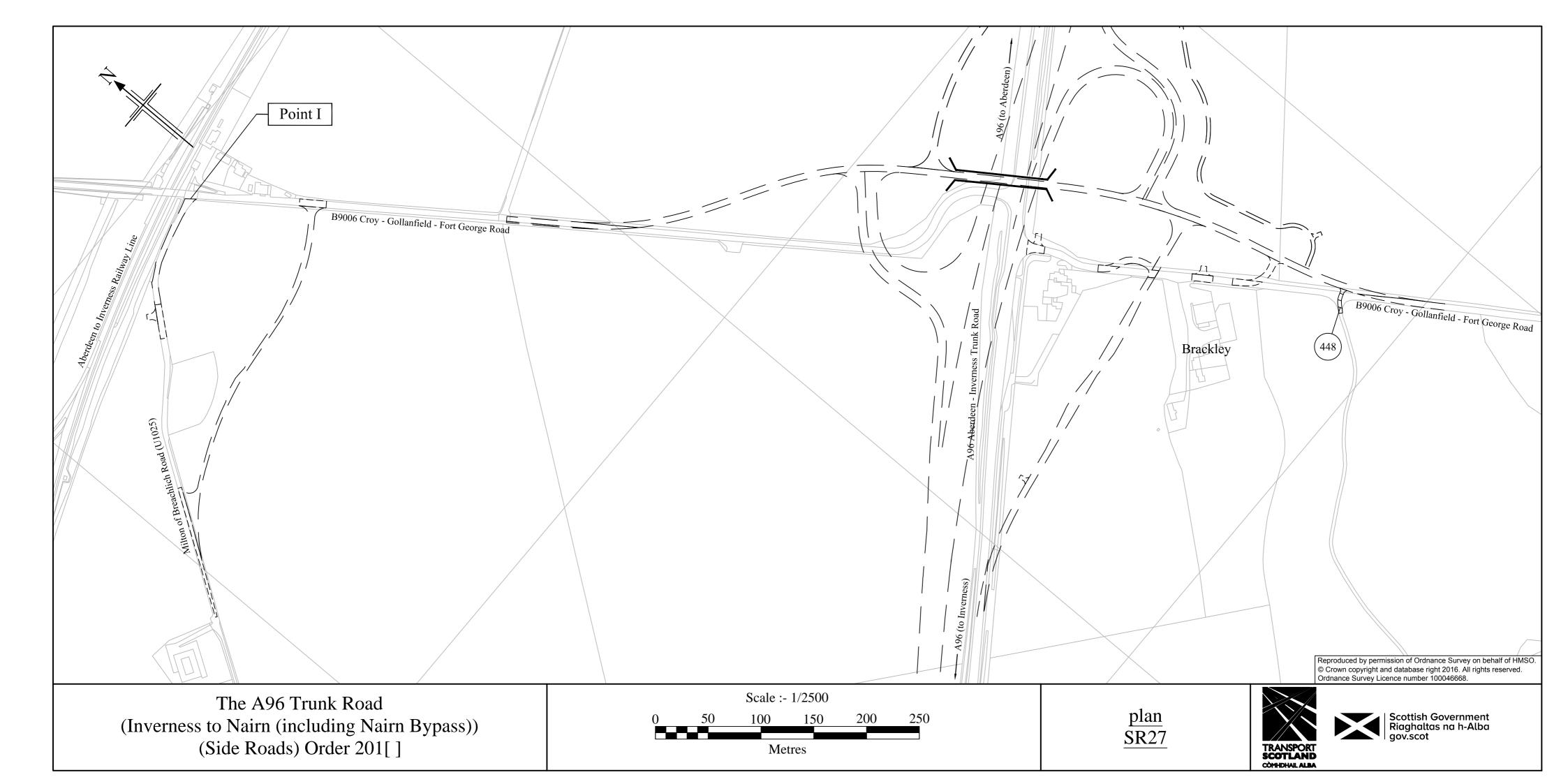


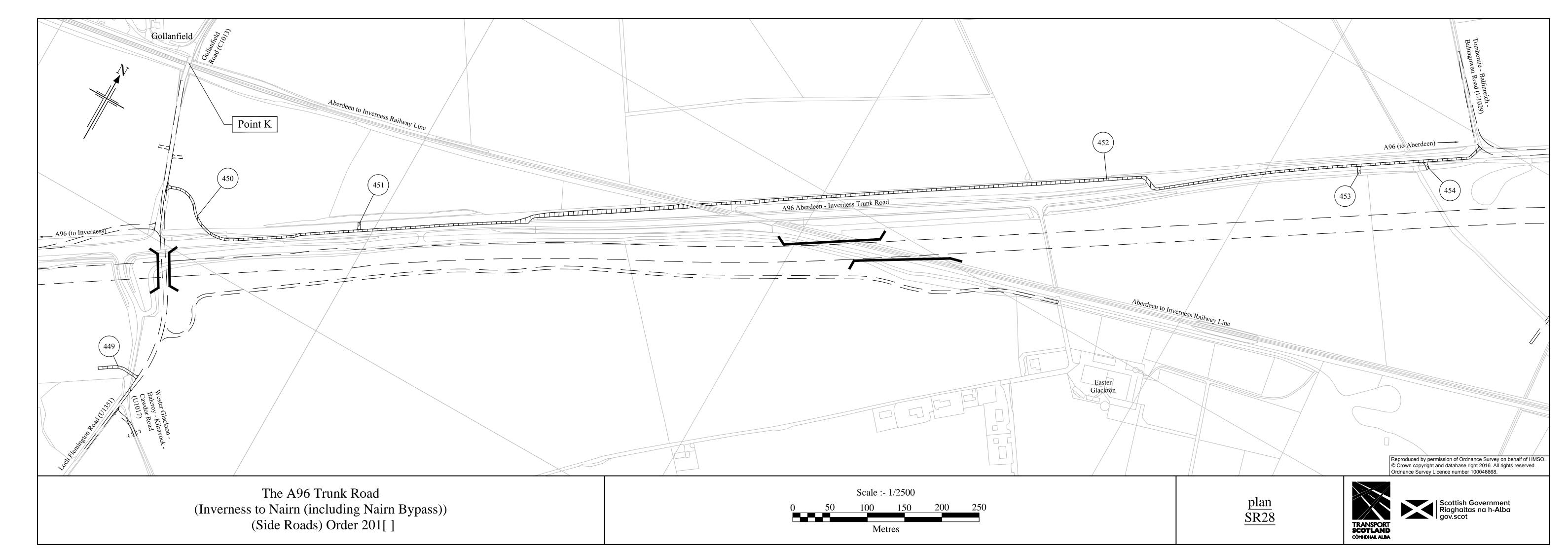


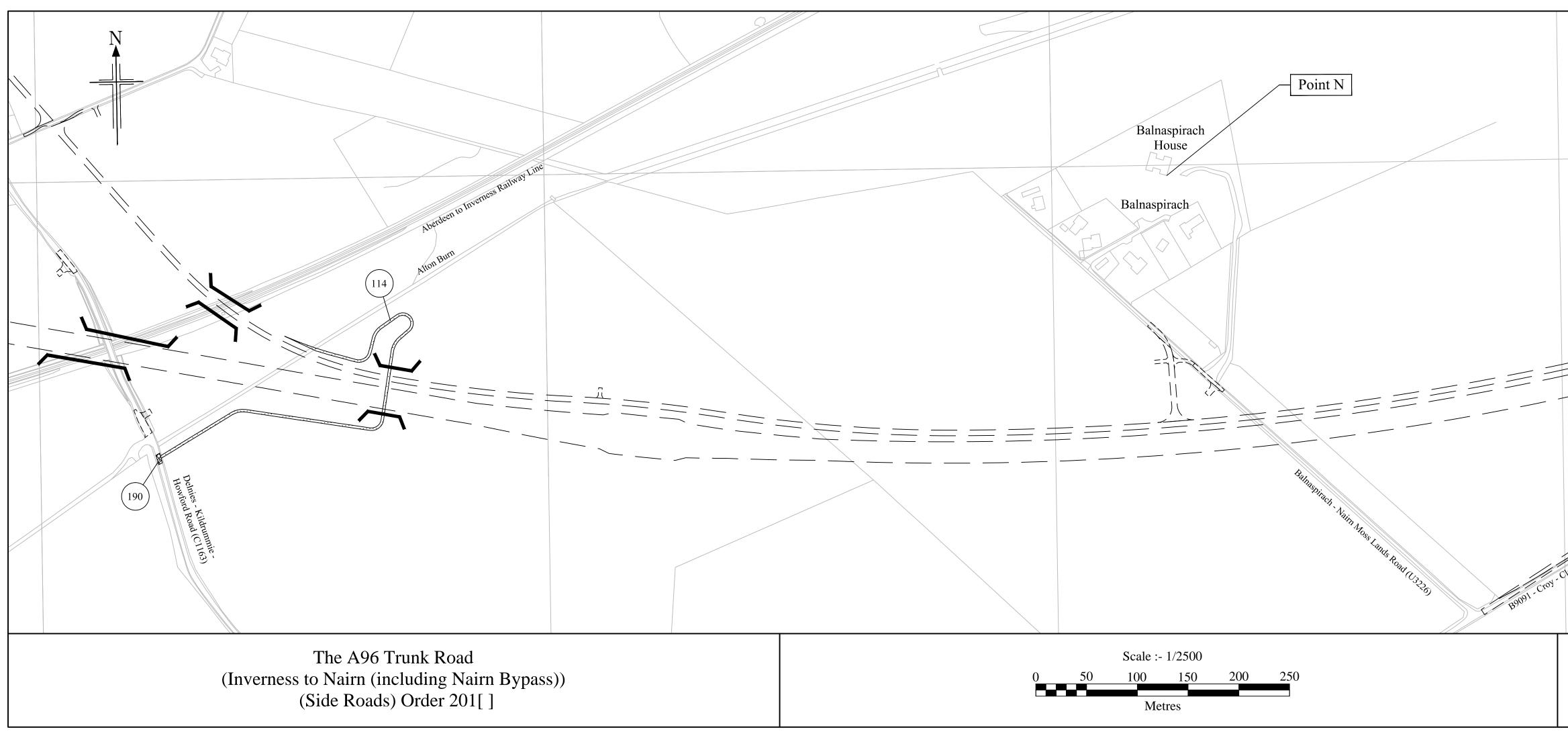












Reproduced by permission of Ordnance Survey on behalf of HMSO. © Crown copyright and database right 2016. All rights reserved. Ordnance Survey Licence number 100046668.

plan SR29



Scottish Government Riaghaltas na h-Alba gov.scot

